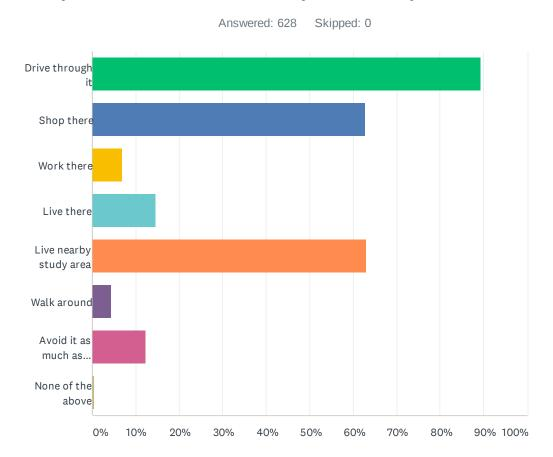
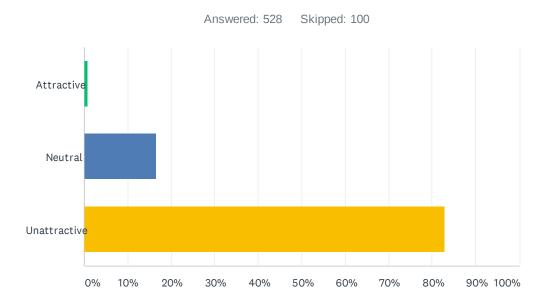
Q1 How do you interact with the study area today? Select all that apply.

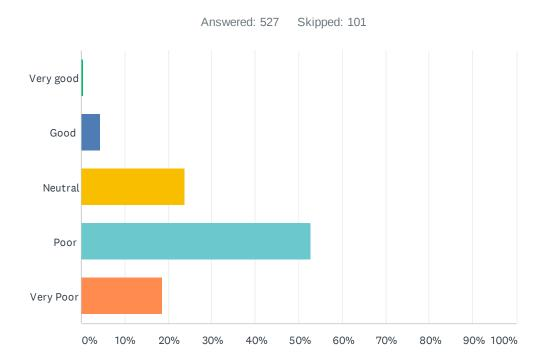


ANSWER CHOICES	RESPONSES	
Drive through it	89.33%	561
Shop there	62.74%	394
Work there	6.85%	43
Live there	14.65%	92
Live nearby study area	63.06%	396
Walk around	4.30%	27
Avoid it as much as possible	12.26%	77
None of the above	0.48%	3
Total Respondents: 628		

Q2 How would you rate the current visual environment of the study area?



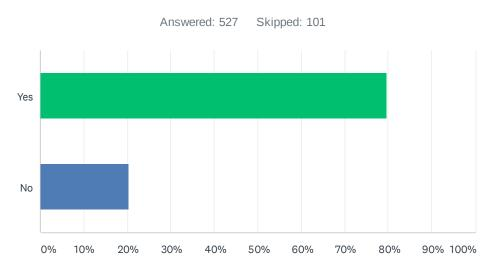
ANSWER CHOICES	RESPONSES	
Attractive	0.76%	4
Neutral	16.48% 87	7
Unattractive	82.77% 437	7
TOTAL	528	8



Q3 Rate the current condition of storefronts in the study area.

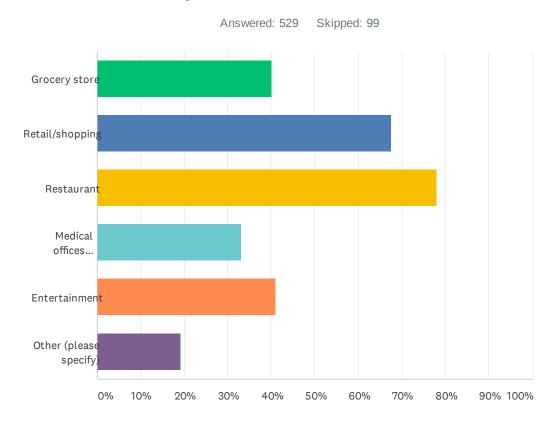
ANSWER CHOICES	RESPONSES	
Very good	0.38%	2
Good	4.36%	23
Neutral	23.91%	126
Poor	52.75%	278
Very Poor	18.60%	98
TOTAL		527

Q4 Do you shop within the study area?



ANSWER CHOICES	RESPONSES	
Yes	79.70%	420
No	20.30%	107
TOTAL		527

Q5 What services would you like to see in the area? Select all that apply.



ANSWER CHOICES	RESPONSES	
Grocery store	40.26%	213
Retail/shopping	67.67%	358
Restaurant	78.07%	413
Medical offices (doctors, dentists)	33.08%	175
Entertainment	41.02%	217
Other (please specify)	19.28%	102
Total Respondents: 529		

#	OTHER (PLEASE SPECIFY)	DATE
1	Mixed design housing with coffee shops and restaurants as part of the development. Tear down existing old style strip centers and redevelop into present day design.	3/30/2021 7:30 AM
2	Green spaces, a park	3/28/2021 4:27 PM
3	Upper scale restaurants please	3/25/2021 3:05 PM
4	Police station	3/24/2021 4:33 AM
5	Their dentist about every 3 ft it would not hurt to have some better restaurants around here	3/23/2021 11:55 PM
6	small artisan shops places for the arts, dance studio? ceramics?	3/2/2021 2:56 PM
7	Pole fitness, boxing fitness, Potter and board painting, laser tag, top golf, juice bar, a better playground, non chain restaurants, therapists, drybar, yoga studio	2/12/2021 1:02 PM

8	Higher Scale Restaurants for Family gatherings etc, An Essential Day Spa for Social and Emotional Health, Higher Scale Retail Stores family and home orientated shopping	2/9/2021 10:41 PM
9	Art gallery, dance, or exercise studio	2/9/2021 8:27 PM
10	attractive streetside markets	2/9/2021 7:14 PM
11	Loccal restaurant, not another fast food chain	2/9/2021 3:00 PM
12	Mom and pop bakery, food stores	2/3/2021 6:22 PM
13	recreation places, parks, green space	2/3/2021 12:52 PM
14	Police Station	1/23/2021 8:45 PM
15	Outdoor courts, green area ,walking trails	1/20/2021 11:47 PM
16	Green spaces	1/20/2021 8:26 PM
17	We need stores that were familiar with just like Nashville West and Providence in Mt Juliet. These mom and pop stores some don't help with making the community look nice.	1/20/2021 7:37 PM
18	Park for children play	1/19/2021 4:46 PM
19	Hip Coffee shop	1/19/2021 1:27 AM
20	craft brewery	1/18/2021 4:45 PM
21	Nice restaurants, family friendly entertainment	1/18/2021 9:30 AM
22	Event venu	1/17/2021 8:03 PM
23	Green space	1/17/2021 7:36 PM
24	Green space	1/17/2021 7:24 PM
25	Recreational activities for families	1/17/2021 7:22 PM
26	Natural habitat or nature	1/17/2021 5:38 PM
27	Gym or Exercise place (yoga studio, YMCA, aquatic center)	1/17/2021 4:35 PM
28	Laundry service	1/17/2021 8:20 AM
29	Hobby retail	1/15/2021 8:14 PM
30	Housing	1/15/2021 4:28 PM
31	Family friendly style entertainment	1/15/2021 11:43 AM
32	Updated or more interesting storefronts, coffee shops, art, someplace people can walk around to several places in one stop.	1/14/2021 10:30 AM
33	Veterinary hospital	1/14/2021 4:37 AM
34	Yoga	1/13/2021 10:01 PM
35	Parks	1/13/2021 2:07 PM
36	walkway	1/13/2021 1:34 PM
37	A POLICE PRECINCT!	1/13/2021 9:31 AM
38	Auto parts	1/12/2021 10:26 PM
39	Nothing, there's already too much traffic and the remaining wildlife are being displaced	1/12/2021 9:30 PM
40	Coffee shops	1/12/2021 7:10 PM
41	all of these services are there	1/12/2021 3:14 PM
42	Police Precint	1/12/2021 2:41 PM
43	Offices, Big Box (i.e. Target, Home Goods, Best Buy, Lowes), Movie Theatre	1/12/2021 2:12 PM
44	More national chain in order to provide jobs and keep tax base in the neighborhood. Big box	1/12/2021 1:36 PM

	like Target. Have to go to Mt Juliet, Lebanon Pike or near 65 South to shop now.	
45	Everything for a normal, functioning neighborhood has. Police support!!	1/12/2021 12:44 PM
46	TARGET OR QUALITY TYPE STORES- NOT MORE MOM AND POP BUSINESSES	1/12/2021 12:26 PM
17	Just a litter free environment.	1/12/2021 10:17 AM
48	Small businesses	1/12/2021 9:06 AM
49	Too congested instead, too many homeless and store fronts are old not unified neutral color	1/12/2021 6:41 AM
50	Pet supply stores , coffee shop (laid back, peaceful, restful)	1/12/2021 6:32 AM
51	Costco; quality restaurants for breakfast, lunch and dinner.	1/11/2021 11:26 PM
52	Bike trail	1/11/2021 10:44 PM
53	Local businesses	1/11/2021 9:51 PM
54	Galleries, public art, locally owned restaurants	1/11/2021 9:30 PM
5	Youth activity center	1/11/2021 8:24 PM
56	Recreation center or library	1/11/2021 8:24 PM
57	Police Precinct	1/11/2021 6:48 PM
58	Shoe store	1/11/2021 4:51 PM
59	I quit shopping here years ago when the crime went up & area began to deteriorate.	1/11/2021 4:34 PM
60	Nothing more! You guys can't handle what's already there.	1/11/2021 3:49 PM
51	churches, gym, town homes	1/11/2021 1:45 PM
2	Liqour Store	1/11/2021 1:25 PM
3	Gym, community center	1/11/2021 12:51 PM
4	services - banking, barber, auto repair,	1/11/2021 12:13 PM
5	No more FAST FOOD	1/11/2021 8:18 AM
6	Full spa	1/11/2021 7:42 AM
7	Clean-up	1/11/2021 7:34 AM
8	Greenery, nice lighting, safe places to be.	1/11/2021 1:19 AM
9	Head Start Center	1/10/2021 11:08 PM
0	N/A	1/10/2021 10:47 PM
'1	Law enforcement, Universities, Office Buildings	1/10/2021 10:37 PM
72	Antioch need to keep up with other cities that are realizing they can stay behind we need change we can't look like a dumpster area. We have to stay looking fresh and clean and updated with stores and design	1/10/2021 9:19 PM
73	Anything other than chicken, pawn shops r tobacco stores	1/10/2021 8:51 PM
'4	Stop the panhandling.	1/10/2021 5:30 PM
5	Green space, increase to safety	1/10/2021 4:51 PM
6	It just needs cleaned up	1/10/2021 2:57 PM
7	Police station	1/10/2021 12:10 PM
78	Business center	1/10/2021 2:05 AM
79	More upscale retail, upscale restaurants, more uniform storefronts with stone / brick facade, no check cashing, less fast food, sidewalks on both sides, bike paths on both sides, free clinic access, walk-in clinic / urgent care, etc	1/9/2021 9:24 PM

80	Green space / park or government building	1/9/2021 8:44 PM
81	Office Space	1/9/2021 7:12 PM
82	Something like strike and spare or even live music on the grounds	1/9/2021 6:56 PM
83	Sit down restaurants, Healthy Food Options	1/9/2021 5:56 PM
84	Less chain restaurants and more variety	1/9/2021 5:30 PM
85	Not sure.	1/9/2021 2:08 PM
86	Artists' work and exhibit spaces; Small business co-working spaces	1/9/2021 1:23 PM
87	Target and good restaurants	1/9/2021 12:45 PM
88	Another school(s) to help with the overcrowding from the increase in housing units in the area	1/9/2021 12:40 PM
89	Green Space	1/9/2021 10:55 AM
90	Coffee shop, fewer strip malls, boutiques,	1/9/2021 7:47 AM
91	Park	1/9/2021 1:46 AM
92	Galleries, Public Art	1/8/2021 9:37 PM
93	Locally own restaurants (No more franchises!). Art Galleries.	1/8/2021 9:05 PM
94	teen centers, even center, activities for children	1/8/2021 8:36 PM
95	Easily observed uniformed building street numbers	1/8/2021 7:49 PM
96	No more stores geared to specific nationalities, races, etc.	1/8/2021 7:31 PM
97	Small office space	1/8/2021 7:13 PM
98	Dine in restaurant (not fast food)	1/8/2021 6:42 PM
99	Better police presence.	1/8/2021 5:18 PM
100	Outdoor family activity spaces—park, greenway trails, farmers market, food truck court, community garden	1/8/2021 5:03 PM
101	Trader Joes type grocery	1/8/2021 5:02 PM
102	Police patrols	1/8/2021 4:57 PM

Q6 What are your top 3 places you patronize?

Answered: 428 Skipped: 200

#	RESPONSES	DATE
1	Publix; Homestyle Bakery; Bank of America	4/30/2021 12:01 PM
2	Khool Mart, Tony's Mexican, Nashville Cat Clinic	4/4/2021 10:02 AM
3	Cleaners, hair store, krystals	3/30/2021 7:30 AM
4	Grocery, medical, parks	3/28/2021 4:27 PM
5	Target Trader Joe's Publix	3/27/2021 2:59 PM
6	Captain D'S Bones Bank	3/26/2021 12:21 AM
7	grocery store, liquor store and pizza.	3/25/2021 3:26 PM
8	Kroger Bank	3/25/2021 3:05 PM
9	Kroger (sad place) Wendys,Suntrust,Sonic	3/24/2021 12:39 PM
10	None	3/24/2021 4:33 AM
11	Compton Foodtown different ones on the Murfreesboro road quarter traffic is so bad try to stay away do not go to the Walmart on Hamilton Church you might get killed seriously	3/23/2021 11:55 PM
12	Mostly fast food	3/22/2021 11:10 AM
13	Picnic Pizza, homestyle bakery	3/21/2021 9:48 PM
14	Walmart nearby, St. George's Market, Angelo's Picnic Pizza	3/21/2021 5:16 PM
15	Pizza Hut Bakery Dollar Store	3/19/2021 12:24 PM
16	Publix	3/18/2021 3:31 PM
17	Wal-mart, Kroger, Aldi	3/18/2021 2:00 PM
18	Wal-Mart and the fast food restaurants	3/18/2021 6:59 AM
19	I don't have a list. I usually patronize small businesses	3/2/2021 2:56 PM
20	Walmart, Kroger and Publix	2/15/2021 9:45 AM
21	Home Style Bakery Panic Pizza Dollar Store	2/13/2021 9:50 PM
22	Walmart, Wendy's, kfc	2/12/2021 11:23 PM
23	Ulta, trader Joe's, whole foods	2/12/2021 1:02 PM
24	Kroger, Target and Home Depot	2/11/2021 8:47 AM
25	Walmart and Kroger and Thorton's	2/10/2021 10:14 PM
26	Kroger, Ollie's, and Aldi	2/10/2021 8:22 PM
27	Walmart, Publix, Walgreens	2/9/2021 11:16 PM
28	Fast food (Captain Ds), Bank of America (sometimes), Drive In Car Wash	2/9/2021 10:41 PM
29	In this area? Dominos, Homestyle Bakery, Bean Bag Coffee	2/9/2021 10:13 PM
30	dairy queen	2/9/2021 10:01 PM
31	Angelo's Picnic Pizza Homestyle Bakery Cato's	2/9/2021 9:28 PM
32	WIngstop, CVS & Wal Mart	2/9/2021 9:27 PM

33	Clothing store i.e. New York & Co. Home decor store i.e. Pier One Book store i.e. Borders	2/9/2021 8:27 PM
34	Is this asking in that area? If so- Dairy Queen, Captain D's, and Sonic.	2/9/2021 7:19 PM
35	Kentucky Fried Chicken, Walmart	2/9/2021 7:14 PM
36	WalMart, Homestyle Bakery, WingStop	2/9/2021 5:18 PM
37	Kroger Liquor World O Charleys	2/9/2021 5:18 PM
38	Walmart, cvs, fat Boy's bbq	2/9/2021 4:27 PM
39	Wal-Mart	2/9/2021 4:12 PM
40	Grocery Target TJ Maxx	2/9/2021 3:30 PM
41	KFC, Carwash, So Ho lounge	2/9/2021 3:25 PM
42	CVS Dairy Queen Sonic	2/9/2021 3:00 PM
43	The Asian market on the corner of rural hill and Murfreesboro rd	2/9/2021 2:37 PM
44	Walmart, Stores across from Walmart	2/9/2021 2:29 PM
45	Walmart Walgreens Dollar General	2/9/2021 2:01 PM
46	Wal Mart, Captain D's	2/9/2021 1:50 PM
47	Walmart, Angelo's , Tony's	2/9/2021 1:14 PM
48	Walmart dairy queen captain ds	2/9/2021 1:11 PM
49	Wal Mart, Fat Boy's BBQ (The BEST), Dollar General	2/9/2021 12:45 PM
50	Priest Lake Vet, Walmart, Sonic	2/9/2021 12:44 PM
51	Cat clinic, fed ex	2/3/2021 6:22 PM
52	Mt. Juliet, Sam Ridley Pkwy and Murfreesboro	2/3/2021 12:52 PM
53	Gas station, Ollie's, gym	1/31/2021 11:48 AM
54	Walmart, Captain Ds, Church Chicken	1/29/2021 4:07 PM
55	KFC, One Stop Money Shop, Wal-Mart	1/28/2021 4:19 PM
56	Walmart, Mapco, Bank of America	1/26/2021 9:12 PM
57	Restaurants, Retail and Drug stores	1/25/2021 9:23 PM
58	Drug stores, vets, food	1/24/2021 3:00 PM
59	Walmart, pharmacy, veterinary clinic	1/24/2021 8:58 AM
60	Walmart Kroger Homestyle bakery	1/23/2021 8:40 AM
61	Publix, CVS, Dollar General	1/22/2021 2:45 PM
62	Kroger, OCharley's, Wal-mart	1/21/2021 9:15 PM
63	Sonic Walmart DQ	1/21/2021 7:21 PM
64	restaurant, grocery. retail/shopping.	1/21/2021 3:29 PM
65	Kroger, Walmart, and Publix	1/21/2021 1:29 PM
66	dirty car wash, kroger, dollar tree	1/21/2021 12:23 PM
67	Retail, restaurants, and grocery.	1/21/2021 10:25 AM
68	Publix,pizza hut, picnic pizza,,not many choices,,	1/20/2021 11:47 PM
69	Chipotle, Publix and Cheddars	1/20/2021 7:37 PM
70	Captain D's Krystal	1/20/2021 4:34 PM

71	Home Depot Wal Mart Kroger	1/20/2021 3:33 PM
72	Kroger,	1/20/2021 1:04 PM
73	International market; homestyle bakery, wal-mart & Walgreens	1/20/2021 12:04 PM
74	CVS, Walmart	1/19/2021 10:24 PM
75	Pizza hut, popeyes, cvs	1/19/2021 9:24 PM
76	Walmart Walgreens Fast Food Restaurant	1/19/2021 7:40 PM
77	In this area I go to: Alteno Taqueria, Dominguez Cariceria, and Wendy's	1/19/2021 4:46 PM
78	Publix, HomeStyle bakery, Walgreens	1/19/2021 1:46 PM
79	Homestyle Bakery KFC Walmart	1/19/2021 9:34 AM
80	international grocery & restaurants	1/19/2021 8:59 AM
81	Walmart. Homestyle Bakery.	1/19/2021 8:16 AM
82	Walmart, CVS, bakery	1/19/2021 1:27 AM
83	Walmart and Dorben's Hair Salon	1/18/2021 9:25 PM
84	Krystal Church's Pizza Hut	1/18/2021 9:24 PM
85	Homestyle Bakery; Priest Lake Veterinary; Sonic	1/18/2021 8:53 PM
86	Krogers, Casa Fiesta and Fat Boys	1/18/2021 8:49 PM
87	Angelo's, Khool mart international food mkt, walmart	1/18/2021 7:41 PM
88	St George's store Arabic market	1/18/2021 4:45 PM
89	aldi priest lake vet various restaruant	1/18/2021 2:16 PM
90	Kim's Hair Store Church's Chicken Kroger	1/18/2021 1:23 PM
91	Walmart, Sonic, CVS	1/18/2021 10:45 AM
92	Walmart	1/18/2021 9:31 AM
93	Walmart, Publix and Nail shop	1/18/2021 9:30 AM
94	Publix on Murfreesboro Pike but that's it! For everything else I go to Mt. Juliet, Smyrna or Murfreesboro. I believe in the potential of Antioch, but as it stands now the stores aren't up to par.	1/17/2021 9:42 PM
95	Kroger Hair Salon Gas station	1/17/2021 9:11 PM
96	Restaurants, grocery stores, pet stores	1/17/2021 8:30 PM
97	Angelo's, CVS, Dairy Queen	1/17/2021 8:20 PM
98	Restaurant Walgreens Walmart	1/17/2021 8:09 PM
99	Walmart, Walgreens, bank of america	1/17/2021 8:04 PM
100	Post office, Juicy Seafood, Walmart	1/17/2021 8:03 PM
101	grocery store, walgreens, boardgame store	1/17/2021 7:54 PM
102	Wal-Mart, otherwise I avoid the area and shop elsewhere.	1/17/2021 7:36 PM
103	Gasoline self storage restaurant	1/17/2021 7:32 PM
104	Wing Stop and Walmart	1/17/2021 7:24 PM
105	Target Dicks Sporting Goods Drakes in Cool Springs	1/17/2021 7:19 PM
106	Walmart, Kroger	1/17/2021 7:11 PM
107	Publix, Starbucks, target	1/17/2021 5:38 PM

108	Fat Boys BBQ, other restaurants	1/17/2021 5:32 PM
109	Kroger Aldi Publix	1/17/2021 5:15 PM
110	Walmart,	1/17/2021 4:44 PM
111	Angelos, Homestyle Bakery and Fat are the only places I have patronized in that area. It's too nasty for me to patronize. Christmas lights around buildings, health/code violations, poor lighting, drug activity in parking lot. Prostitution, etc.	1/17/2021 4:35 PM
112	Angelos pizza Wal mart Cvs	1/17/2021 2:55 AM
113	Chane Pharmacy,Aldi, Kroger	1/16/2021 11:00 PM
114	Kroger Dollar General and gas station	1/16/2021 9:25 PM
115	Mi Familia, St. George, Taqueria Alteño	1/16/2021 4:45 PM
116	Bank Kentucky Fried Pizza	1/15/2021 8:14 PM
117	Walmart, Midas, Bank of America	1/15/2021 7:43 PM
118	Kroger, Wal-mart, Dollar General	1/15/2021 5:53 PM
119	Church, strip mall	1/15/2021 4:28 PM
120	Nashville west, opry mills, providence shopping center	1/15/2021 11:43 AM
121	Publix, Walmart, Walgreens	1/15/2021 11:03 AM
122	Picnic Pizza, Walmart	1/14/2021 7:08 PM
123	walmart, angelo's Pizza, Dollar General	1/14/2021 5:08 PM
124	Kroger, Aldi, Ollies	1/14/2021 2:29 PM
125	Surreal Spice Angelinos pizza Wal Mart	1/14/2021 10:30 AM
126	Dollar General, CVS, Sonic and occasionally Walmart	1/14/2021 9:56 AM
127	Kroger, H&T's, Kroger gas station	1/14/2021 8:26 AM
128	Priest Lake Vet St. George's Market	1/14/2021 4:37 AM
129	Publix Target Starbucks	1/13/2021 10:01 PM
130	Walmart, Kroger, Aldi	1/13/2021 7:40 PM
131	grocery	1/13/2021 6:45 PM
132	Walmart, CVS, Dairy Queen	1/13/2021 5:27 PM
133	Wal mart kroger kfc	1/13/2021 5:13 PM
134	Publix, pizza shops, waffle house	1/13/2021 2:07 PM
135	Pizza shop, bakery, BBQ restaurant, gas station	1/13/2021 1:58 PM
136	Publix Dollar general & restaurant	1/13/2021 1:51 PM
137	cvs/walmart/publix	1/13/2021 12:03 PM
138	Publix - Mt. View Shopping - Sam Ridley Pkway Smyrna Providence - Mt Juliet	1/13/2021 10:12 AM
139	Mostly just Walgreens. Walmart if it's an emergency but, I try to avoid it.	1/13/2021 9:04 AM
140	Walmart Fast Food Restaurants CVS	1/13/2021 6:58 AM
141	Aldi O'Reillys	1/12/2021 10:26 PM
142	Walmart	1/12/2021 9:47 PM
143	Entertainment Shopping retail Grocery store	1/12/2021 9:40 PM
144	Kroger, Walmart, fast food	1/12/2021 9:30 PM

145	The Mexican food truck	1/12/2021 9:30 PM
146	Publix, Walmart,	1/12/2021 9:27 PM
147	Wal-Mart, McDonald's , Family Dollar	1/12/2021 8:53 PM
148	I feel the round about should be wider. The Cane Ridge Road needs to be widened! I hate that it will be more traffic and the roads not widened!	1/12/2021 7:10 PM
149	Grocery store, pharmacy and restaurants	1/12/2021 6:42 PM
150	Kroger, dollar general, AMC theater,	1/12/2021 5:48 PM
151	Walmart, Walgreens, Dairy Queen	1/12/2021 5:37 PM
152	Churches, Krystal, and hella hot chicken	1/12/2021 5:36 PM
153	Taco Bell, Great Clips, KFC, captain D's	1/12/2021 4:46 PM
154	None	1/12/2021 4:11 PM
155	publix, kroger, cvs	1/12/2021 3:14 PM
156	Walmart. 53 bank, Kroger	1/12/2021 3:01 PM
157	Walmart, Publix and Aldi	1/12/2021 2:41 PM
158	Hair supply store, grocery store and food	1/12/2021 2:23 PM
159	Sonic CVS Homestyle	1/12/2021 2:12 PM
160	Sonic, CVS Drug Store, Homestyle Bakery	1/12/2021 1:36 PM
161	N/A	1/12/2021 1:34 PM
162	Publix, stores, library/gym	1/12/2021 12:44 PM
163	WENDY'S WINGSTOP DOMINO'S	1/12/2021 12:26 PM
164	Long John silvers, church's , and krystal	1/12/2021 11:25 AM
165	holt plumbing, captain D's	1/12/2021 11:21 AM
166	hardware store, grocery store, target	1/12/2021 11:08 AM
167	Food	1/12/2021 11:07 AM
168	Captain Fees, Krystal	1/12/2021 10:26 AM
169	Pizza Hut, Captain D's, KFC	1/12/2021 10:17 AM
170	CVS, Walmart and Wendy's	1/12/2021 9:17 AM
171	ax	1/12/2021 9:16 AM
172	Walmart Publix Gym	1/12/2021 9:06 AM
173	Walmart Nashboro Village Kroger Fast food places	1/12/2021 9:02 AM
174	Walmart, walgreens, mcdonald's	1/12/2021 8:47 AM
175	Kroger dollar general and food	1/12/2021 8:28 AM
176	Publix, EHCS, Slim and Husky	1/12/2021 8:04 AM
177	Fast food	1/12/2021 8:03 AM
178	Retail. Restaurants. Entertainment.	1/12/2021 7:25 AM
179	Grocery , fuel and recoupment of restaurants. Too many fast food restaurants	1/12/2021 6:41 AM
180	Aldi Starbucks Ruby Tuesday	1/12/2021 6:32 AM
181	N/A	1/12/2021 6:10 AM
182	Wendy's, steak plus pizza, Walmart	1/12/2021 2:35 AM

183	Publix, publix, walmart	1/12/2021 1:45 AM
184	Grocery Store, Walgreens, Gas Station,	1/12/2021 12:08 AM
185	Publix	1/11/2021 11:26 PM
186	Target, Walmart, Lowe's	1/11/2021 11:01 PM
187	Publix, family crossing medical dr holloway	1/11/2021 10:44 PM
188	Kroger, Tony's Mexican Restaurant, Planet Fitness	1/11/2021 10:33 PM
189	Publix Kroger Thornton's	1/11/2021 10:08 PM
190	New restaurants, shopping, family friendly stuff	1/11/2021 9:55 PM
191	Publix, Picnic Pizza and Bones	1/11/2021 8:24 PM
192	Within the area the vogue dry cleaner, wingstop, Shipley's donuts. Outside study area Aldi, Kroger, petsmart.	1/11/2021 8:24 PM
193	Area is to dangerous!! Nothing is really there to enjoy. Have to go to other county to enjoy \otimes	1/11/2021 8:22 PM
194	Grocery, retail, parks	1/11/2021 7:44 PM
195	Angelo's Picnic Pizza, Fat Boy's BBQ, Homestyle Bakery	1/11/2021 7:26 PM
196	Walmart, Pizza Hut, sonic	1/11/2021 7:08 PM
197	KFC, Jiffy Lube, Captain D's.	1/11/2021 6:48 PM
198	Walmart, St. George market, Mi Familia Supermercado	1/11/2021 6:23 PM
199	n/a	1/11/2021 5:10 PM
200	Wendys, honestly bakery, baskin robbins	1/11/2021 4:51 PM
201	Auto parts, restaurants, shopping	1/11/2021 4:44 PM
202	Publix Goodwill	1/11/2021 4:34 PM
203	Dairy Queen, Midas, Walgreens	1/11/2021 4:34 PM
204	Walmart, Kroger's, comptons	1/11/2021 4:31 PM
205	Food places on the corner of Bell and Murf RdPicnic Pizza - Fat Boys BBQ -Homestyle Bakery	1/11/2021 3:49 PM
206	WalmArt	1/11/2021 3:44 PM
207	Publix Home style bakery That's it. I go to other areas for all else.	1/11/2021 3:32 PM
208	Restaurants mostly.	1/11/2021 3:18 PM
209	Great clips and a restaurant	1/11/2021 3:16 PM
210	Walmart, La Michoacana, Sonic	1/11/2021 2:40 PM
211	Khool Mart Angelo's Picnic Pizza Fat Boys BBQ	1/11/2021 2:35 PM
212	Walmart, Picnic Pizza, Wendy's	1/11/2021 2:14 PM
213	Home style bakery, Walgreens, game store at bell/mboro intersection	1/11/2021 1:54 PM
214	Walmart, Planet Fitness, Dr. Thompson (dentist)	1/11/2021 1:45 PM
215	Walmart, Walgreens, Angelos	1/11/2021 1:43 PM
216	Mt. View Elementary, Surreal Spice Creations, Subway	1/11/2021 1:42 PM
217	Walmart, Kroger, and Petco	1/11/2021 1:32 PM
218	Grocery Walmart	1/11/2021 1:31 PM
219	Publix Walmart Gas stations	1/11/2021 1:30 PM

220	Shopping center behind or by Bank of America, the shopping center by Wendy's	1/11/2021 1:25 PM
221	Walmart HomeStyle Bakery Nothing else around that area I do go to Publix but that's further down Murfressboro Road	1/11/2021 1:10 PM
222	Walmart, Walgreens, Homestyle Bakery	1/11/2021 12:51 PM
223	Publix, Thornton's, Petsmart	1/11/2021 12:31 PM
224	Walgreens, Wal-Mart and various fast food joints. Mainly Sonic.	1/11/2021 12:21 PM
225	Kroger, Wal Mart, OReilly's	1/11/2021 12:13 PM
226	Angelo's pizza, Sonic, Vouge Cleaners	1/11/2021 11:36 AM
227	Just Surreal Spice and sometimes Walmart.	1/11/2021 11:29 AM
228	Only when it's necessary: Publix, Kroger, Mapco	1/11/2021 11:26 AM
229	Walmart, Dairy Queen, Baskin Robbins	1/11/2021 11:24 AM
230	Angelo's pizza, walmart, cvs	1/11/2021 11:03 AM
231	Homestyle Bakery KFC Wendy's	1/11/2021 10:36 AM
232	none in the study area	1/11/2021 10:30 AM
233	Krogers walgreens	1/11/2021 10:19 AM
234	Kroger, Ruby Tuesdays, Ollies	1/11/2021 10:12 AM
235	Walmart, Publix, Sonic	1/11/2021 9:41 AM
236	I honestly avoid Antioch/Bell Rd/Murfreesboro Rd as much as possible due to my opinion it is a very unsafe area, I literally will not even stop for gas anywhere near any of these roads/area.	1/11/2021 8:34 AM
237	Walgreens Bones Fish Cato fashion	1/11/2021 8:34 AM
238	Walmart and the Publix. It's right out of the footprint here	1/11/2021 8:26 AM
239	Aldi, sonic, chick fil a	1/11/2021 8:22 AM
240	Pizza hut, Bank, Auto mechanic. All other businesses are either pawn shops, gas stations, or fast food restaurants. Need less shady storefronts in this area. We don't need anymore apartments near here either, there are plenty in the area.	1/11/2021 8:18 AM
241	Walmart GameStop	1/11/2021 8:15 AM
242	take out food, drug store	1/11/2021 8:04 AM
243	fast food	1/11/2021 7:48 AM
244	Wendy's, Home Style Bakery, Angelo's Pizza	1/11/2021 7:42 AM
245	Auto Zone on occasion	1/11/2021 7:34 AM
246	Walmart on Hamilton Church. The business at the intersection of Murfreesboro and Bell Road.	1/11/2021 7:32 AM
247	grocery stores	1/11/2021 7:23 AM
248	CVS, Krystal, Sonic	1/11/2021 7:11 AM
249	Bakery, Dollar General, Carwash	1/11/2021 7:07 AM
250	WalMart, Suntrust, Hardees	1/11/2021 6:19 AM
251	Target, Kroger	1/11/2021 5:45 AM
252	None	1/11/2021 5:11 AM
253	Walgreens the international market and the dollar store	1/11/2021 4:41 AM
254	Kroger. Publix . Thornton s.	1/11/2021 3:30 AM
255	For the study area (and very rarely) Gamestop, Walmart, Kroger	1/11/2021 1:19 AM

256	wendy's, captn d's, walmart	1/11/2021 1:08 AM
257	Walmart, Roma Pizza, The Cat Clinic	1/10/2021 11:41 PM
258	Gas stations Premier radiology	1/10/2021 11:41 PM
259	Captain D's	1/10/2021 11:08 PM
260	N/A	1/10/2021 10:47 PM
261	Not much in the area except fast food and super markets. We need the ability to attract a wider variety of business for our Community.	1/10/2021 10:37 PM
262	Antonio's Pizza Walmart Kfc	1/10/2021 10:28 PM
263	Kroger, UPS, Aldi	1/10/2021 10:09 PM
264	Captain d's ; Sonic ; Dairy Queen.	1/10/2021 10:08 PM
265	Within this area: Walgreens, Walmart and Dollar General	1/10/2021 9:50 PM
266	Food places	1/10/2021 9:43 PM
267	Homestyle Bakery Fat Boy's BBQ Domino's	1/10/2021 9:28 PM
268	Walmart, Bank of America	1/10/2021 9:19 PM
269	Target, Dunkin' Donuts, Panera	1/10/2021 9:15 PM
270	Publix	1/10/2021 9:11 PM
271	Publix, Thornton's,	1/10/2021 9:11 PM
272	KFC, Bank	1/10/2021 9:07 PM
273	Wendys, KFC, Walmart	1/10/2021 8:52 PM
274	Walmart, Cato, Publix	1/10/2021 8:51 PM
275	Shopping area Grocery stores Restaurant	1/10/2021 8:41 PM
276	Picnic pizza, sonic, Antioch vet	1/10/2021 8:41 PM
277	Grocery Restaurant Auto parts	1/10/2021 8:24 PM
278	Shopping/Retail, Entertainment, Restaurants	1/10/2021 8:22 PM
279	Angelo's pizza WalMart Auto parts	1/10/2021 8:12 PM
280	Kroger, Murfreesboro rd, bell rd.	1/10/2021 7:48 PM
281	Angelo's Picnic Pizza, Bone's Fish and More, Bank of America	1/10/2021 7:46 PM
282	Walmart CVS HR Block	1/10/2021 7:24 PM
283	Publix, Walgreens, Dollar General	1/10/2021 7:22 PM
284	Resturant, groceries, gas station	1/10/2021 6:59 PM
285	Church's Chicken, KFC, Captain D's.	1/10/2021 6:48 PM
286	Fat Boys BBQ, CVS, Captain D's	1/10/2021 6:30 PM
287	Walmart, Dairy Queen and Picnic Pizza	1/10/2021 6:14 PM
288	Home style Bakery, Fat Boys, CVS	1/10/2021 5:59 PM
289	Walmart, Publix nashboro plaza	1/10/2021 5:45 PM
290	None- just drive through	1/10/2021 5:30 PM
291	Gas stations, pharmacy, walmart	1/10/2021 5:21 PM
292	KFC, Dominos Pizza, Wal-Mart.	1/10/2021 5:18 PM
293	Walmart, Kroger, O'Charleys	1/10/2021 5:17 PM

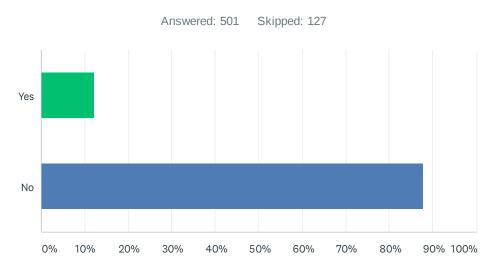
294	Walmart, Joey's, cvs	1/10/2021 5:16 PM
295	Fast food restaurants, Walmart, gas stations	1/10/2021 5:07 PM
296	Kroger's, The Airport, Nashboro Village golf course.	1/10/2021 5:05 PM
297	Homestyle Bakery, Walmart, Walgreens	1/10/2021 4:57 PM
298	Kroger, Publix Though we live here, we don't frequent many places directly in this area bc of high rate of crime on Bell road and Murfreesboro pike	1/10/2021 4:51 PM
299	Restaurants Shopping Centers and Movies	1/10/2021 4:48 PM
300	Kroger's / Walmart / Walgreen's.	1/10/2021 4:48 PM
301	???	1/10/2021 4:41 PM
302	UPS store	1/10/2021 4:32 PM
303	Firehouse Smoothie King Chick Fil A	1/10/2021 4:27 PM
304	Walgreens, Walmart, & Southeast Community Center	1/10/2021 4:11 PM
305	N/a	1/10/2021 3:38 PM
306	None	1/10/2021 3:37 PM
307	Wendy's, Bone's Fish &More, Sonic	1/10/2021 3:34 PM
308	Wendy's Krystal Sonic	1/10/2021 3:29 PM
309	Wal-Mart, HomeStyle Bakery, Fat BoysBBQ	1/10/2021 2:57 PM
310	Publix, Walmart, dollar tree	1/10/2021 2:37 PM
311	Fat Man's BBQ, Kroger, Tigermart	1/10/2021 2:21 PM
312	Picnic Pizza, Fat Boys BBQ, Bones	1/10/2021 1:52 PM
313	Kroger Hardee's Dr. Mindy Thompson, DDS	1/10/2021 1:42 PM
314	Walmart, Dairy Queen, KFC	1/10/2021 1:29 PM
315	Sonic Walmart Publix	1/10/2021 1:27 PM
316	Mi familia,kfc, wendys	1/10/2021 1:13 PM
317	Wendy's, krystal, Sonic	1/10/2021 1:10 PM
318	Walmart Captain D's Church's Chicken	1/10/2021 1:06 PM
319	Walmart, DQ, Video game store	1/10/2021 1:02 PM
320	Baskin Robbins Valoline Tonys	1/10/2021 1:01 PM
321	Grocery, restaurant, and retail.	1/10/2021 12:52 PM
322	Ups store Tony's Mexican restaurant Fat boy's bbq	1/10/2021 12:47 PM
323	Kroger, Sation Nails and Walmart	1/10/2021 12:35 PM
324	Target, Lowe's, Home Depot	1/10/2021 12:10 PM
325	Kroger, publix, fedex store	1/10/2021 12:01 PM
326	Church's Chicken, Krystal's, Bank of America	1/10/2021 12:00 PM
327	Walmart, picnic pizza	1/10/2021 11:59 AM
328	CVS, Dollar General & Gyro Plus	1/10/2021 11:27 AM
329	CVS, Angelos pizza, Subway	1/10/2021 11:21 AM
330	Publix, Target, At Home Store	1/10/2021 8:50 AM
331	Walmart, Cato	1/10/2021 4:02 AM

332	1 - Shopping - Walmart, 2 - food/grocery stores; 3 - fast food	1/10/2021 2:05 AM
333	Walmart, Wendy's KFC	1/10/2021 2:05 AM
334	Walmart, Walgreens, Cvs	1/9/2021 11:57 PM
335	Walmart, publix, kwik sak	1/9/2021 11:41 PM
336	Surreal spice The bean bag Wal-Mart	1/9/2021 10:30 PM
337	Wendy's, Homestyle Bakery, Captain D's	1/9/2021 9:51 PM
338	Upscale retail, upscale restaurants, medical clinic	1/9/2021 9:24 PM
339	Trader Joe's/ Sprouts Newer Restaurants- Edlys	1/9/2021 9:22 PM
340	Kroger. Walmart. Library	1/9/2021 8:50 PM
341	Walmart Captain D's Church's Chicken	1/9/2021 8:44 PM
342	Sonic, Wendy's, and Bank of America	1/9/2021 7:53 PM
343	Publix Pizza Parks & greenway	1/9/2021 7:51 PM
344	Target, book store, local cuisine	1/9/2021 7:44 PM
345	Walmart, sonic, dollar general	1/9/2021 7:12 PM
346	Ezell Harding, Sonic, Cvs	1/9/2021 7:12 PM
347	Home Style Bakery Sonic CVS	1/9/2021 6:06 PM
348	Walmart Cvs Mi familia	1/9/2021 5:30 PM
349	Sonic	1/9/2021 5:20 PM
350	Kroger, retail stores	1/9/2021 5:09 PM
351	Angelo's Pizza Jiffy Lube CVS	1/9/2021 4:26 PM
352	Wal-Mart Publix Gyro Plus	1/9/2021 4:21 PM
353	La Familia Supermarket, Conchita Bakery and Pizza Hut	1/9/2021 3:48 PM
354	Publix , Walmart, Honeybeez	1/9/2021 3:31 PM
355	Sonic Pizza Hut Taco Bell	1/9/2021 3:28 PM
356	Walmart	1/9/2021 2:21 PM
357	Walmart. Walgreens. (Is the library part of it?)	1/9/2021 2:08 PM
358	Church's chicken, international market, walmart	1/9/2021 1:43 PM
359	Wal Mart, Wendy's	1/9/2021 1:29 PM
360	Walmart, Sonic, Bank of America	1/9/2021 1:23 PM
361	Target Kroger Aldi	1/9/2021 1:03 PM
362	Dollar general bank CVS Walgreens	1/9/2021 12:45 PM
363	Bobby Thomas Jr Insurance Fat Boys BBQ Nashville Trichology Center	1/9/2021 12:40 PM
364	Publix. Outlanders chicken. Martins BBQ.	1/9/2021 12:12 PM
365	Publix, Starbucks, Walmart	1/9/2021 11:43 AM
366	Wal-Mart Angelo's Picnic Pizza	1/9/2021 11:29 AM
367	Walmart, CVS, Homestyle Bakery	1/9/2021 10:58 AM
368	Homestyle Bakery, Dairy Queen, Cato	1/9/2021 10:55 AM
369	Walmart, catos, pizza hut	1/9/2021 10:32 AM

370	Kroger, Mexican Restaurant in Kroger Strip mall, Arbys	1/9/2021 9:24 AM
371	Aldi Target Wal-mart	1/9/2021 8:29 AM
372	Homestyle Bakery Pizza Hut Fat Boys	1/9/2021 8:01 AM
373	Kroger, Aldi	1/9/2021 7:47 AM
374	Clothing Stores such as Marshalls, sit down dining, Target	1/9/2021 7:14 AM
375	Walmart, Walgreens, Kroger	1/9/2021 6:43 AM
376	Walmart, Angelo's, Dollar general	1/9/2021 6:28 AM
377	Gas station Bank of America Car wash	1/9/2021 6:22 AM
378	Walmart, nail shop, CVS	1/9/2021 1:46 AM
379	Walmart, Nailvolution, Walgreens	1/9/2021 12:14 AM
380	Walgreens, Homestyle, Wendy's	1/9/2021 12:11 AM
381	CVS Mi Familia Walmart nearby	1/8/2021 11:11 PM
382	Angelos Pizza, Pizza Hut, Fat Boys BBQ	1/8/2021 10:48 PM
383	Walmart, CVS	1/8/2021 10:48 PM
384	Walmart, Kroger, various restaurants	1/8/2021 10:36 PM
385	The Cash Loan Places	1/8/2021 10:15 PM
386	Home style Bakery, captain D'Souza and KFC	1/8/2021 9:51 PM
387	Surreal Spice Creations Bone's Fish and More Urban Wear	1/8/2021 9:19 PM
388	Kroger, target, Walmart	1/8/2021 9:17 PM
389	bank of america, pizza hut, kfc	1/8/2021 9:17 PM
390	holt plumbing, Captain D's, Walmart, Captain D's, Angelos walm,	1/8/2021 9:05 PM
391	Angelo's Pizza Mapco at Rural Hill and Mboro Rd intersection Dollar General (Location opposite and near Angelo's)	1/8/2021 8:52 PM
392	Walmart, Walgreens	1/8/2021 8:46 PM
393	For what purposes? Dining? J. Alexander's; Grocery? Publix; Shopping? Lowe's, Target, WHBM	1/8/2021 8:45 PM
394	krogers, publix, library	1/8/2021 8:36 PM
395	Slim & Husky's, Publix, Kroger	1/8/2021 8:23 PM
396	Pizza Hut, home style bakery, the cat clinic	1/8/2021 7:59 PM
397	SunTrust, Popeyes and Ollies	1/8/2021 7:49 PM
398	Walmart, cato, rainbow	1/8/2021 7:34 PM
399	In this area it would be Homestyle Bakery, Dollar General, and Walmart	1/8/2021 7:31 PM
400	Na	1/8/2021 7:13 PM
401	Kroger, Walmart, sonic	1/8/2021 7:02 PM
402	Angelo's Picnic Pizza St. George Market ABC Hardware	1/8/2021 6:50 PM
403	Publix, Subway, Homestyle Bakery	1/8/2021 6:49 PM
404	Walgreens Cvs Sonic	1/8/2021 6:41 PM
405	Walgreens, Fat Boys BBQ, Angelo's Pizza	1/8/2021 6:29 PM
406	Captain D KFC Krystal	1/8/2021 6:29 PM

407	La Familia Supermercado, taqueria El Alteno, and Walmart	1/8/2021 6:16 PM
408	Wal-Mart Gas stations Restaurants	1/8/2021 6:13 PM
409	Pizza hut. Captain D's. CVS	1/8/2021 5:44 PM
410	Walmart Kroger Outback steak house	1/8/2021 5:40 PM
411	Kroger Bones Walgreens	1/8/2021 5:29 PM
412	Kroger, Advance Auto Parts, Starbucks	1/8/2021 5:27 PM
413	Library, yoga studio, grocery store	1/8/2021 5:24 PM
414	Sonic, Fat Boys, Walmart	1/8/2021 5:22 PM
415	Homestyle Bakery Car Wash Wendy's	1/8/2021 5:19 PM
416	Publix, Nashville Cat Clinic, Walmart	1/8/2021 5:18 PM
417	CVS, dairy queen, kfc	1/8/2021 5:17 PM
418	Qwik Sak Walmart Angelos	1/8/2021 5:13 PM
419	KFC, Pizza Hut, CVS, Dollar General	1/8/2021 5:12 PM
420	1.) Kroger (its awful) 2.) Eateries 3.) Retail shops	1/8/2021 5:04 PM
421	Walmart , Shipleys doughnuts (no longer there. Home style Bakery	1/8/2021 5:04 PM
422	Ummm, there's a Walmart and some unfinished buildingsamongst a homeless camp. NOT a destination.	1/8/2021 5:03 PM
423	Church's Chicken Pizza Hut Sonic	1/8/2021 5:01 PM
424	NASHBORO golf course Kroger The golf retreat	1/8/2021 4:59 PM
425	Walmart, Fat Boys BBQ, Publix	1/8/2021 4:59 PM
426	Police patrols	1/8/2021 4:57 PM
427	Restaurants.	1/8/2021 4:57 PM
428	na	1/8/2021 4:55 PM

Q7 Are there any historic buildings or features that you would like to see preserved?



ANSWER CHOICES	RESPONSES	
Yes	12.18%	61
No	87.82%	440
TOTAL		501

Q8 Please specify and provide location of historic buildings or features.

Answered: 100 Skipped: 528

#	RESPONSES	DATE
1	Would like signage off Murfreesboro road like you see for other areas that have historic structures to let people know that Historic Gran Dale Manor is within the vicinity.	3/30/2021 7:30 AM
2	HH Mall for sure	3/25/2021 3:05 PM
3	Are there any	3/23/2021 11:55 PM
4	I don't know how historic they are, but Angelo's the several business around them seem to have been there a while and are nice.	3/21/2021 5:16 PM
5	N/A	2/13/2021 9:50 PM
6	Na	2/12/2021 1:02 PM
7	Home Style Bakery, and The Pig Barbecue are landmarks over 50 yrs.	2/9/2021 10:41 PM
8	Keep trees & greenery.	2/9/2021 10:13 PM
9	any green space especially old growth trees.	2/9/2021 10:01 PM
10	A sculpture from Civil Rights Era. Mural representing our diversity. Sculpture or painting building representing Music City USA	2/9/2021 8:27 PM
11	Homestyle Bakery-2709 Murfreesboro Pk.	2/9/2021 7:19 PM
12	There are several old cemeteries in the area, many of which contain slave graves. Too many to list - reach out. They might be just outside this specific area.	2/9/2021 7:14 PM
13	IDK, but if they are historic they should be preserved	2/9/2021 5:18 PM
14	Na	2/9/2021 1:11 PM
15	Fat Boys I would hope could survive/upgrade	2/9/2021 12:45 PM
16	I don't know of any, but if they are architecturally important they should be saved	2/3/2021 6:22 PM
17	The trailer park	1/29/2021 10:38 AM
18	NA	1/24/2021 8:58 AM
19	Homestyle Bakery, oldest and best Bakery	1/22/2021 2:45 PM
20	Hamilton Church,,Church	1/20/2021 11:47 PM
21	There is a small cemetery off Hamilton Church	1/20/2021 3:33 PM
22	Big White House by Kroger	1/20/2021 1:04 PM
23	There is an old cemetery. I wish to respect the dead and loved ones of others	1/19/2021 4:46 PM
24	N/A	1/18/2021 9:25 PM
25	All	1/17/2021 5:38 PM
26	2708 Murfreesboro Pike and the adjacent buildings. This is Homestyle Bakery and the buildings in that area.	1/17/2021 4:35 PM
27	Not sure what in that area looks historic. If anything is historic, I was unaware	1/15/2021 8:14 PM
28	Tear it all down, PLEASE	1/15/2021 11:43 AM
29	I don't know any specific in the area but keeping and improving any historic places and making them points of interest.	1/14/2021 10:30 AM

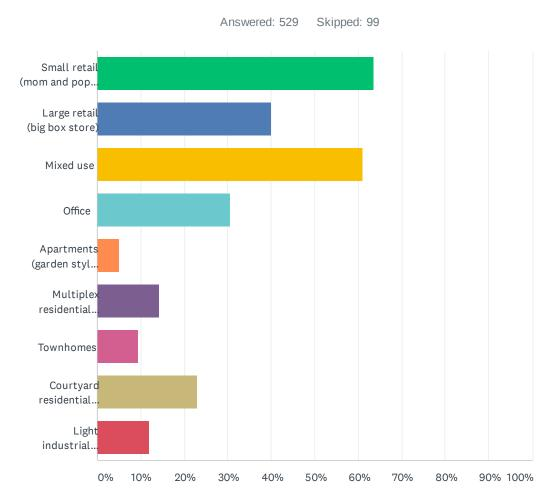
30	The area around Priest Lake Vet on Gentry Blvd. is very nice. Nicely kept grounds. Don't crowd in so many businesses, keep some green spaces!	1/14/2021 4:37 AM
31	The mom and pop/individually owned businesses.	1/13/2021 6:58 AM
32	The large parcel of land/with house on Murfreesboros rd.	1/12/2021 9:30 PM
33	Global mall park.	1/12/2021 8:53 PM
34	I feel we do not need more apartments in Antioch! You all need to build affordable homes for people! I do not want apartments built in my neighborhood! I feel they bring property value down!	1/12/2021 7:10 PM
35	None	1/12/2021 4:11 PM
36	N/A	1/12/2021 2:12 PM
37	N/a	1/12/2021 8:28 AM
38	At the corner of Smith Springs & Old Murfreesboro RD (old service station I think	1/12/2021 12:08 AM
39	Historical references to the area are important.,	1/11/2021 11:26 PM
40	Hickory hollow mall	1/11/2021 10:44 PM
41	N/a	1/11/2021 10:08 PM
42	I don't want to see business forced to close down.	1/11/2021 8:24 PM
43	Na	1/11/2021 7:26 PM
44	Na	1/11/2021 6:23 PM
45	N/A	1/11/2021 4:44 PM
46	Any and all.	1/11/2021 4:34 PM
47	Amphitheater	1/11/2021 1:42 PM
48	Not sure	1/11/2021 1:31 PM
49	The cemetery on Hamilton Church.	1/11/2021 12:21 PM
50	Having lived in the same house for 5 decades I can't think of any - I think all the substantial bldgs/features have been removed/redeveloped.	1/11/2021 12:13 PM
51	A large white house on a hill off Nashboro Blvd and behind the Kroger. It has been restored and is majestic.	1/11/2021 11:36 AM
52	None	1/11/2021 10:19 AM
53	Don't know what these are but if there are historical buildings/features they should be preserved.	1/11/2021 8:34 AM
54	Home Style Bakery, Fat Boys BBQ Angelo's, and all of the buildings like those.	1/11/2021 7:42 AM
55	Relative to the rest of Nashville, this area really has no buildings of historic significance.	1/11/2021 7:34 AM
56	Most of the buildings are lower appearance retail spaces.	1/11/2021 7:07 AM
57	Stop building all of this "stuff." If people are really into helping the environment, people, and planet. Then how about giving back to nature? We don't need anymore commercial nor residential development.	1/11/2021 1:19 AM
58	the old family cemetary's that have been around since the 1800s' or before -	1/11/2021 1:08 AM
59	Don't Iknow any	1/10/2021 11:41 PM
60	N/A	1/10/2021 10:47 PM
61	Our waterways and parks, as well as the old Starwood are key examples for this question.	1/10/2021 10:37 PM
62	I don't know of any historic buildings.	1/10/2021 10:09 PM
63	N/A	1/10/2021 9:50 PM

64	Homestyle Bakery's building is rumored to be historic.	1/10/2021 9:28 PM
65	Na	1/10/2021 9:11 PM
6	The family cemeteries	1/10/2021 8:41 PM
67	Churches in Murfreesboro Rd.	1/10/2021 7:48 PM
68	Churches	1/10/2021 7:22 PM
69	I will vote with the majority on this question.	1/10/2021 6:48 PM
70	Unknown	1/10/2021 5:45 PM
'1	I don't know any- bought a house here a year & half ago- new to the area.	1/10/2021 5:30 PM
2	I don't know of them, but I believe in preserving them.	1/10/2021 5:21 PM
'3	any historic features	1/10/2021 5:17 PM
'4	I believe in preserving all antique buildings as much as possible.	1/10/2021 5:07 PM
5	N/a - not aware of any but would support preservation of existing ones	1/10/2021 4:51 PM
6	Hickory Hollow Mall	1/10/2021 4:41 PM
7	N/A I'm not familiar with any historic buildings	1/10/2021 4:11 PM
78	HomeStyle Bakery has been there for a long time. I would like to see that building updated and Fat Boys, Angelos Picnic Pizza too. Great food.	1/10/2021 2:57 PM
'9	I'm unaware of any in that area, but believe historic buildings and sites must be preserved.	1/10/2021 12:52 PM
80	On Bell Road The old furniture store	1/10/2021 12:00 PM
31	N/a	1/10/2021 2:05 AM
32	Na	1/9/2021 11:57 PM
33	Trailer Court on Murfreesboro Pike before Bell Rd, Fat Boy's BBQ	1/9/2021 9:51 PM
34	Unknown	1/9/2021 9:24 PM
35	I don't consider any buildings or features worth saving in the area.	1/9/2021 8:44 PM
36	Traveler's Court. It needs a face lift and renovations.	1/9/2021 5:56 PM
37	The actual houses. Please don't remove individual houses anymore to make room for apartments, condos, businesses and such.	1/9/2021 2:08 PM
38	Unsure of any	1/9/2021 1:23 PM
39	I don't know of any	1/9/2021 12:40 PM
90	The Lawyer's Office in Nashboro Village	1/9/2021 9:24 AM
)1	N/a	1/9/2021 8:29 AM
92	I'm not aware of any	1/9/2021 12:14 AM
93	I can't think of any historic buildings in the area, I think they've all been torn down	1/9/2021 12:11 AM
94	Homestyle Bakery	1/8/2021 10:11 PM
95	2731 Murfreesboro Pike: I do not know if the building has any historic appeal or not. It used to house Eaze Custom Framing, and it appears to be what was once an old house. The layout of it has always piqued my interest.	1/8/2021 8:52 PM
96	Don't touch Homestyle Bakery!	1/8/2021 8:45 PM
97	Travelers Court 2622 Murfreesboro Pike	1/8/2021 6:50 PM
		1/0/2021 E-2C DM
98	Hoover Farm	1/8/2021 5:36 PM

100

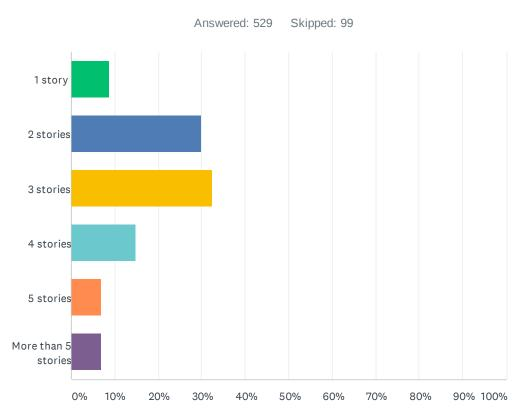
Remove or replace the restaurants that never opened.

Q9 What kind of buildings would you like to see at or near the Murfreesboro Pike/Bell Road intersection? Select all that apply.



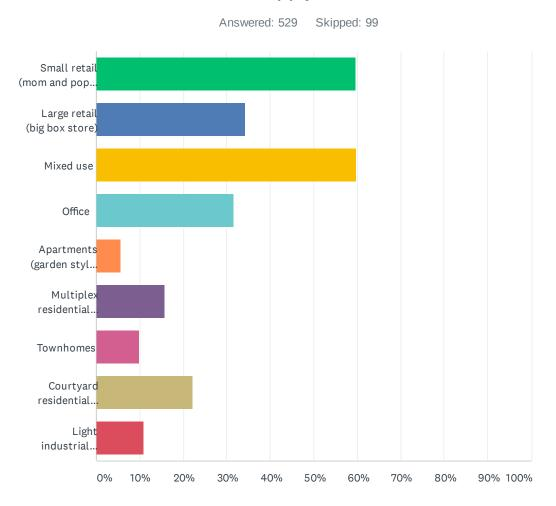
ANSWER CHOICES	RESPONSES	
Small retail (mom and pop shop)	63.52%	336
Large retail (big box store)	39.89%	211
Mixed use	61.06%	323
Office	30.62%	162
Apartments (garden style, large footprint)	5.10%	27
Multiplex residential (small scale units surrounding greenspace)	14.18%	75
Townhomes	9.45%	50
Courtyard residential (small residential buildings centered around a green space)	23.06%	122
Light industrial (small warehouse, artisan uses)	11.91%	63
Total Respondents: 529		

Q10 How tall should the tallest building be at or near the Murfreesboro Pike/Bell Road intersection?



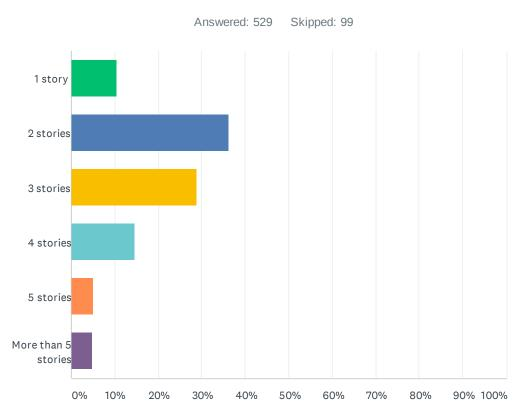
ANSWER CHOICES	RESPONSES	
1 story	8.88%	47
2 stories	29.87%	158
3 stories	32.33%	171
4 stories	14.93%	79
5 stories	6.99%	37
More than 5 stories	6.99%	37
TOTAL		529

Q11 What kind of buildings would you like to see at or near the Murfreesboro Pike/Hamilton Church Road intersection? Select all that apply.



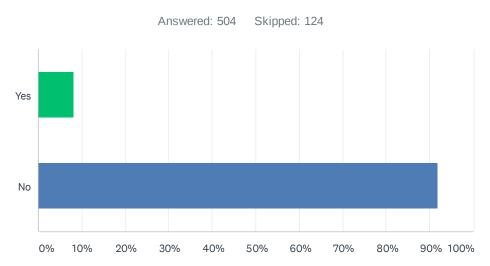
ANSWER CHOICES	RESPONSES	
Small retail (mom and pop shop)	59.55%	315
Large retail (big box store)	34.40%	182
Mixed use	59.92%	317
Office	31.57%	167
Apartments (garden style, large footprint)	5.67%	30
Multiplex residential (small scale units surrounding greenspace)	15.69%	83
Townhomes	9.83%	52
Courtyard residential (small residential buildings centered around a green space)	22.12%	117
Light industrial (small warehouse, artisan uses)	10.96%	58
Total Respondents: 529		

Q12 How tall should the tallest building be at or near the Murfreesboro Pike/Hamilton Church Road intersection?

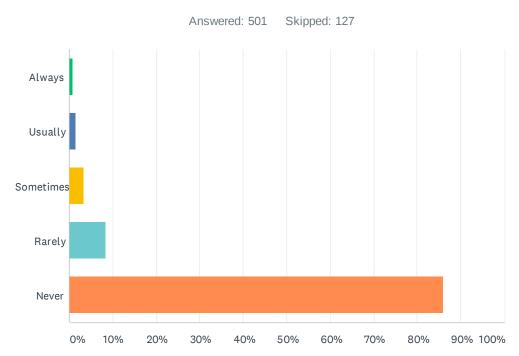


ANSWER CHOICES	RESPONSES
1 story	10.40% 55
2 stories	36.11% 191
3 stories	28.92% 153
4 stories	14.74% 78
5 stories	5.10% 27
More than 5 stories	4.73% 25
TOTAL	529

Q13 Did you ride the bus (WeGo) before the pandemic?



ANSWER CHOICES	RESPONSES	
Yes	8.13%	41
No	91.87%	463
TOTAL		504



Q14 How frequently did you ride the bus?

ANSWER CHOICES	RESPONSES
Always	0.80% 4
Usually	1.40% 7
Sometimes	3.39% 17
Rarely	8.38% 42
Never	86.03% 431
TOTAL	501

Q15 What would encourage you to ride the bus or ride more frequently?

Answered: 346 Skipped: 282

#	RESPONSES	DATE
1	Lighting; sidewalks; crosswalks; better design in the waiting area	4/30/2021 12:21 PM
2	Improved security and more hours	4/4/2021 10:05 AM
3	Park and ride behind the Starbucks. Most people like myself like to park, grab coffee and get on the transit. Bellevue has a very good park and ride where they did this with tdot and metro. Murfreesboro road corridor is tdot and could do essentially the same thing but better. Locating it by the conveniences of the ruby Tuesday, dollar tree a d Starbucks would create an inviting safe place to park, get things needed before getting on the transit.	3/30/2021 7:41 AM
4	Not sure; maybe better routes	3/28/2021 4:33 PM
5	More routes throughout the day.	3/26/2021 12:28 AM
6	If it was safe and clean	3/25/2021 3:30 PM
7	N/A	3/25/2021 3:08 PM
8	Need more stops in the residential area	3/24/2021 12:42 PM
9	a more frequent times. Buses don't run continuously, so you might have to wait more than 1/2 hour for a bus.	3/24/2021 10:04 AM
10	Nothing you see these buses running a taxpayer expense with two three people on them	3/24/2021 12:00 AM
11	Safer	3/21/2021 9:52 PM
12	Nothingwith a handful of exceptions heading downtown during CMA, my normal commute is after midnight so public transport isn't an option for me.	3/21/2021 5:19 PM
13	I am retired and therefore I usually stay within my living area unless I am going to the doctor or visiting my daughter in East Nashville and in either case I would drive.	3/19/2021 12:28 PM
14	More stops	3/18/2021 3:33 PM
15	Better, quicker routes.	3/18/2021 2:02 PM
16	frequent buses, clean buses, safe options	3/2/2021 2:59 PM
17	Better route system	2/15/2021 9:49 AM
18	I will ride more frequently as I age	2/13/2021 9:56 PM
19	If it was a subway, not a bus	2/12/2021 1:07 PM
20	I live too far away from a bus stop	2/11/2021 8:49 AM
21	N/A	2/10/2021 10:16 PM
22	Parking garage near the bus stops so it would be easier to Park and Ride	2/10/2021 8:26 PM
23	Accommodations, Accessibility, available at least 3 to 5 times a day for commutes.	2/9/2021 10:56 PM
24	More consistent/predictable schedule, better parking access to stops, routes running later at night.	2/9/2021 10:20 PM
25	Dedicated bus lanes, clean electric buses, pickups every 2 minutes, free fares like Chattanooga. It won't happen here.	2/9/2021 10:07 PM
26	Never plan on riding a bus	2/9/2021 9:31 PM
	Quicker service to downtown. Shorter wait time between buses.	2/9/2021 9:30 PM

28	Nothing. I live near this area and driving is more convenient.	2/9/2021 8:47 PM
29	Nothing	2/9/2021 7:22 PM
30	probably nothing. it doesn't go where i need to go and i can't get to it from my house.	2/9/2021 7:19 PM
31	Nothing but the people riding the bus need to be held accountable for the amount of trash they leave lying around.	2/9/2021 5:21 PM
32	I will not ride the bus	2/9/2021 5:20 PM
33	Clear communication on the routes and the time on each route. I consider taking the bus when I lived in town. It would have taken me over 3 hours to travel 3.6 miles.	2/9/2021 4:44 PM
34	More bus stops	2/9/2021 4:30 PM
35	Nothing	2/9/2021 3:34 PM
36	More stops, more buses, longer operation hours	2/9/2021 3:31 PM
37	nothing.	2/9/2021 3:03 PM
38	I'm retired, I go downtown Nashville only for medical appointments and service on my auto	2/9/2021 2:43 PM
39	Perhaps safer looking bus stops	2/9/2021 2:38 PM
40	A larger police presence, nicer looking environment	2/9/2021 2:32 PM
41	More buses. Riding after work was a nightmare	2/9/2021 2:31 PM
42	An express bus that goes to my employer, Tennessee State University.	2/9/2021 2:04 PM
43	Light rail or subway	2/9/2021 1:53 PM
44	More schedule	2/9/2021 1:51 PM
45	More frequent routes and routes to vanderbilt	2/9/2021 1:16 PM
46	Nothing	2/9/2021 1:13 PM
47	Closer stops and ease of payment	2/9/2021 12:46 PM
48	access to lighed, secure parking	2/3/2021 12:55 PM
49	Sidewalks to get to bus stops	1/31/2021 11:49 AM
50	More bus stops	1/30/2021 7:44 AM
51	Smaller shuttle-like buses, Don't need to spend money on huge empty buses	1/29/2021 4:19 PM
52	Nothing	1/29/2021 10:44 AM
53	Lose my car	1/28/2021 4:20 PM
54	Nothing	1/26/2021 9:14 PM
55	More bus stop options within the residential neighborhoods.	1/25/2021 9:26 PM
56	cleanliness, lighting, safety	1/24/2021 9:10 AM
57	N.A	1/23/2021 8:52 PM
58	Working closer to home	1/23/2021 8:44 AM
59	It would need to be running during business hours and have proper conectivity so a 30 min trip doesnt take 2 hrs	1/23/2021 7:24 AM
60	Nothing, does not cover where I work in a different country	1/22/2021 2:51 PM
61	Nothing really. It would always take longer to get to where I want to go via bus.	1/21/2021 7:24 PM
62	more frequent runs	1/21/2021 3:42 PM
63	More connections to other systems, better Transit schedule, and consistent bus times.	1/21/2021 1:34 PM
64	safety	1/21/2021 12:43 PM

65	End of covid-19,,clean sanitized, safe	1/20/2021 11:58 PM
66	Lower fares or discount days.	1/20/2021 8:34 PM
67	Routes near my home	1/20/2021 7:51 PM
68	Nothing	1/20/2021 3:37 PM
69	Good stops	1/20/2021 1:05 PM
70	Not having a car.	1/20/2021 12:11 PM
71	Bus service from Bell Road to the Dam	1/19/2021 10:34 PM
72	Better bus drivers	1/19/2021 5:45 PM
73	Ease of use. Existence of train/metro	1/19/2021 4:52 PM
74	Honestly, nothing. We have two functional vehicles that we almost never use.	1/19/2021 1:52 PM
75	I use it mainly to go downtown. I wish it ran a little later on Fri & Sat evenings to get home after concerts/shows. I wish I could bike to M'Boro Pike, lock the bike in a bike rack at some of the Route 55 stops. (ie: park and ride for bicycles)	1/19/2021 9:43 AM
76	Safer and cleaner	1/19/2021 9:36 AM
77	Better route system hub and spoke can take a long time depending on where you want to go.	1/19/2021 8:19 AM
78	I would only ride a light rail	1/19/2021 1:33 AM
79	Park and Ride locations	1/18/2021 9:28 PM
30	If there was a East to West bus (ie Priest Lake to Brentwood, I would ride more frequently.	1/18/2021 9:02 PM
31	NA	1/18/2021 7:44 PM
32	Ability to get to bus stop. I am 1.5 miles from the closest bus line and there are no sidwalks and some spots have no shoulder	1/18/2021 4:49 PM
33	Close bus stops. Clear schedules.	1/18/2021 10:55 AM
34	If they were rapid or public trains were available.	1/18/2021 9:38 AM
35	End of the pandemic.	1/17/2021 8:15 PM
36	Better routes/times and more accessible stops	1/17/2021 8:06 PM
37	Nothing	1/17/2021 8:05 PM
38	If it felt safer to ride by myself.	1/17/2021 7:40 PM
39	To have more places nearby that I would frequent.	1/17/2021 7:27 PM
90	Convenience and extended hours	1/17/2021 7:23 PM
91	Nothing	1/17/2021 5:40 PM
92	Nothing	1/17/2021 4:44 PM
93	Loss of transportation	1/17/2021 8:21 AM
94	nothing because of my work schedule	1/16/2021 11:03 PM
95	Hubs and speed of transportation	1/16/2021 4:51 PM
96	Safety and more access	1/16/2021 2:05 PM
97	Loss of car	1/15/2021 8:20 PM
98	Run for longer, more direct routes, quicker and more frequently. Be able to get to where you need to go when you need to go.	1/15/2021 7:49 PM
99	More bus routes to different parts of the city & surrounding suburbs since I live in Antioch but work in Brentwood. When I lived in OH, I took public transit (RTA) 95% of the time.	1/15/2021 6:17 PM

100	No pandemic	1/15/2021 4:31 PM
101	If it was at the hamilton church, murfreesboro corridor	1/15/2021 11:52 AM
102	We live off Hamilton Church Road and we don't have side walks and Hamilton church is a very dangerous let alone walk on so Hamilton church would need side walls	1/15/2021 11:08 AM
103	Nothing	1/14/2021 7:11 PM
104	If I was going to the office daily	1/14/2021 5:11 PM
105	Routes	1/14/2021 2:33 PM
106	Nothing	1/14/2021 10:00 AM
107	Nothing	1/14/2021 8:28 AM
108	More routes. More frequent.	1/14/2021 4:40 AM
109	If the bus trips were more frequent and had more stops.	1/13/2021 7:49 PM
110	More routes, more frequents busses, side walks to bus stations	1/13/2021 2:09 PM
111	Cleaner, more stops. Safer stops and better sidewalks.	1/13/2021 2:00 PM
112	Convenience	1/13/2021 1:53 PM
113	The frequency schedule of the bus, to have access in lots of areas.	1/13/2021 1:39 PM
114	Nothing	1/13/2021 12:05 PM
115	N/A	1/13/2021 10:16 AM
116	Nothing at this time	1/13/2021 7:08 AM
117	Better transportation feeders from neighborhoods.	1/12/2021 10:29 PM
118	better accessibility, more routes	1/12/2021 9:53 PM
119	Nothing	1/12/2021 9:45 PM
120	Nice area to wait for bus, nicer people riding bus.	1/12/2021 9:38 PM
121	Better routes (such as to the airport), not having to go downtown to transfer busses, sidewalks, appropriate, safe seating with cover	1/12/2021 9:37 PM
122	I have my own transportation!	1/12/2021 7:13 PM
123	Where I'm going, time of day and cost to park.	1/12/2021 6:47 PM
124	Costs and route information	1/12/2021 5:52 PM
125	Better route(s) to Vanderbilt/Midtown	1/12/2021 5:38 PM
126	None	1/12/2021 4:13 PM
127	More security	1/12/2021 2:45 PM
128	If it ran every 10 mins and more straight shots around town	1/12/2021 2:25 PM
129	If we lived on Murfreesboro Pike. However we live deep within the residential neighborhood with a least of mile from the nearest bus stop.	1/12/2021 2:14 PM
130	Safety	1/12/2021 1:47 PM
131	Clean, reliable, safe and frequent .	1/12/2021 1:45 PM
132	Availability, safety	1/12/2021 12:49 PM
133	I DONT HAVE NEED. HAVE A CAR AND KIDS SO RARELY WOULD GO SOMEWHERE I WANT TO TAKE THEM. I HAVE RIDDEN FOR FUN TO DOWNTOWN AND SIGHTSEEING	1/12/2021 12:48 PM
134	Car trouble	1/12/2021 11:27 AM
135	clean/safe/efficient/ quick to destination/ close to destination	1/12/2021 11:16 AM

136	Have a car	1/12/2021 10:29 AM
137	If the buses were cleaner, maybe.	1/12/2021 10:20 AM
138	No	1/12/2021 10:02 AM
139	Nothing	1/12/2021 9:21 AM
140	Cleanliness and saftey	1/12/2021 9:10 AM
141	Nothing because of my age	1/12/2021 9:07 AM
142	Cost and the frequency in which the bus runs	1/12/2021 8:50 AM
143	N/A	1/12/2021 8:19 AM
144	Job not conducive	1/12/2021 8:08 AM
145	Safety	1/12/2021 7:29 AM
146	I have car bot shelters should be covered with seats and trash cans to allow patrons to keep it clean. Is usually dirty	1/12/2021 6:50 AM
147	Wouldn't die to covid	1/12/2021 1:48 AM
148	Nicer bus stops, closer to businesses, and more frequent buses.	1/12/2021 12:55 AM
149	Easy transfer system; park & ride; frequent schedule/stops; covered bus shelters in safe locations; sidewalks; well lit streets;	1/11/2021 11:34 PM
150	Have regular service beyond bell rd	1/11/2021 10:49 PM
151	N/a	1/11/2021 10:35 PM
152	Have a stop closer to my home	1/11/2021 9:52 PM
153	If it had consistent transport to downtown, especially in the evenings and late night. I worry that if I rode the bus down, then I would need to get an Uber back. So I just drive each time. If there was a safe park and ride location to get the bus to downtown.	1/11/2021 8:38 PM
154	Sidewalk & better control of traffic. To many people speed and run red lights!!!	1/11/2021 8:34 PM
155	Benches where you can sit under a bus shelter.	1/11/2021 8:28 PM
156	My current job is in Franklin, which has no easy route via bus	1/11/2021 7:46 PM
157	Nothing	1/11/2021 7:30 PM
158	Safe, patrolled places to park my car and wait away from traffic. Reliable scheduling.	1/11/2021 6:57 PM
159	Earlier bus route, better connections to Lavergne	1/11/2021 6:26 PM
160	nothing. i live 15 minutes from work which has no bus route anyway.	1/11/2021 5:15 PM
161	Nothing would	1/11/2021 4:54 PM
162	Nothing	1/11/2021 4:47 PM
163	Access closer to home (post-pandemic).	1/11/2021 4:38 PM
164	Nothing	1/11/2021 4:37 PM
165	Nothing. Antioch is horrible place to live! Ya'll don't do anything to help us with crime and with all the building you keep doing over here. It's a mess and ya'll don't do anything to make us feel safer. We're moving out of this hell hole.	1/11/2021 3:52 PM
166	Bus stops are too far from residential communities.	1/11/2021 3:48 PM
167	Nothing	1/11/2021 3:34 PM
168	Nothing. Feels unsafe.	1/11/2021 3:19 PM
169	Better locations to pick up	1/11/2021 3:18 PM
170	Expanded schedule, more frequent stops, more reliable	1/11/2021 2:46 PM

171	Either accessibility directly in my neighborhood or more convenient, safe, Park and Ride locations.	1/11/2021 2:45 PM
172	Covered Bus Shelters and schedules posted in the shelters.	1/11/2021 2:34 PM
173	Safety	1/11/2021 1:56 PM
174	Now that I'm semi-retired, I don't have to get to downtown or other parts of Nashville as often, so most of my trips are near here.	1/11/2021 1:49 PM
175	More reliable stops	1/11/2021 1:43 PM
176	Better feeling of Security on the bus, secure park and ride facilities.	1/11/2021 1:38 PM
177	not sure, haven't had the need	1/11/2021 1:33 PM
178	more neighborhood routes	1/11/2021 12:53 PM
179	Safety and cleanliness as well as additional routes	1/11/2021 12:33 PM
180	Does not apply to me	1/11/2021 12:32 PM
181	Cleaner and safer	1/11/2021 12:24 PM
182	safety - it is dangerous; convenience - the routes do not traverse my regular paths;	1/11/2021 12:24 PM
183	Better schedules for my trips. The airport is 5-10 minutes away by car. By bus, it's 6-8 hours (last time I looked) because of a long layover at the terminal.	1/11/2021 11:47 AM
184	Nothing, I don't feel safe on a bus stop	1/11/2021 11:33 AM
185	Nothing. Doesn't offer flexibility to take me where I want to go.	1/11/2021 11:30 AM
186	Covered bus stops	1/11/2021 11:28 AM
187	Ease of use, and Convenient payment methods (app or card that can re recharged online). One major issue is lack of sidewalks and safe methods of walking to and from bus stops from home.	1/11/2021 11:12 AM
188	Nothing	1/11/2021 10:38 AM
189	More frequent stops in the subdivisions and later schedules.	1/11/2021 10:34 AM
190	Nothing	1/11/2021 10:24 AM
191	Probably nothing	1/11/2021 10:17 AM
192	Nothing	1/11/2021 9:48 AM
193	N/A	1/11/2021 9:13 AM
194	I don't need the bus because I have transportation but there is a second Harvest satellite food pantry inside Hamilton United Methodist church and there needs to be a bus line nearby for clients with no transportation. Being that's it's also close to a Walmart gives another reason for a bus .	1/11/2021 8:42 AM
195	absolutely nothing, unlike big cities like NY the buses run every 15 minutes, here they run more like once every hour	1/11/2021 8:41 AM
196	Nothing I have no need to ride public transportation.	1/11/2021 8:37 AM
197	I would think riding the bus would take just as long as my normal commute	1/11/2021 8:25 AM
198	Nothing	1/11/2021 8:21 AM
199	I only see homeless or less desirables riding the bus. Its safety and cleanliness scare me and my family	1/11/2021 8:18 AM
200	safety	1/11/2021 8:06 AM
201	More and more frequent stops in the housing areas instead of just Murfreesboro Road.	1/11/2021 8:04 AM
202	more direct routes	1/11/2021 7:50 AM

203	Nothing	1/11/2021 7:38 AM
204	Nothing	1/11/2021 7:34 AM
205	More than hourly schedule that directly end to various locations DT and to other Nashville areas.	1/11/2021 7:16 AM
206	Nothing	1/11/2021 7:12 AM
207	not sure	1/11/2021 6:28 AM
208	Nothing	1/11/2021 5:15 AM
209	Light rail in the future if it every happens.	1/11/2021 3:35 AM
210	nothing	1/11/2021 1:59 AM
211	I would NEVER ride a bus in Nashville and certainly not in this community.	1/11/2021 1:25 AM
212	if i didn't have a car	1/11/2021 1:12 AM
213	If my car broke	1/10/2021 11:48 PM
214	More stops closer to my home or a safe feeling all-day parking lot	1/10/2021 11:43 PM
215	Would never ride the bus	1/10/2021 10:12 PM
216	NA	1/10/2021 10:01 PM
217	Nothing	1/10/2021 9:55 PM
218	Nothing	1/10/2021 9:45 PM
219	If it connected with a light rail system into downtown Nashville, I would ride the bus.	1/10/2021 9:32 PM
220	The bus stops need a seated area and look more bus appropriate not just a bus stop sign and no cover or place to sit to wait when it rains or just tired of standing	1/10/2021 9:25 PM
221	If I felt safer	1/10/2021 9:18 PM
222	Nothing	1/10/2021 9:10 PM
223	Safety	1/10/2021 8:56 PM
224	If there was a later bus within 1.5 miles of my house	1/10/2021 8:45 PM
225	Cleanliness, frequent schedules,	1/10/2021 8:29 PM
226	Yes	1/10/2021 8:27 PM
227	Nothing	1/10/2021 8:15 PM
228	I would need to drive to a bus stop, if my vehicle were to be guaranteed to be safe, I may ride the bus. If scientists banned single occupancy vehicles because we are killing the earth, I may ride the bus. If I felt safe on the bus, I may ride the bus.	1/10/2021 7:56 PM
229	More flexible hours day and night, more routes.	1/10/2021 7:52 PM
230	Easy Access to bus stops, set schedules, more frequent routes run	1/10/2021 7:27 PM
231	Improvements to the bus schedule times.	1/10/2021 7:13 PM
232	Better routes. You currently have to ride downtown and change buses to get most places	1/10/2021 6:33 PM
233	More bus stops.	1/10/2021 6:17 PM
234	Nothing	1/10/2021 6:01 PM
235	Time	1/10/2021 5:49 PM
236	More trips to downtown.	1/10/2021 5:36 PM
237	If there were more stops and they ran late. I don't even know where my closest stop is or how I'd be able to walk there safely.	1/10/2021 5:24 PM

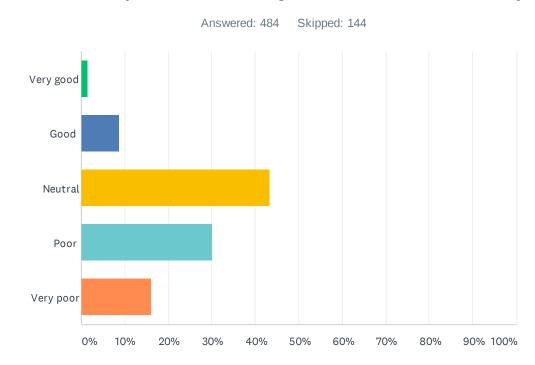
238	If I became unable to drive.	1/10/2021 5:20 PM
239	nothing	1/10/2021 5:19 PM
240	More availability and more bus stops in residential communities. I have lived in other major cities that have more robust bus services, like for example, Pittsburgh, PA. They take the place of a subway system like New York has with constant availability of routes and stops. Nashville is not a pedestrian or bus friendly city- you have to have a car here.	1/10/2021 5:11 PM
241	Nothing	1/10/2021 5:07 PM
242	Nothing would	1/10/2021 4:59 PM
243	Safety, diverse routes with	1/10/2021 4:59 PM
244	Safety officers on board	1/10/2021 4:25 PM
245	More stops and a logical bus route into the city. I moved from Chicago to TN. I could get anywhere in the city by the train or bus in roughly 20 min. When I moved to TN I was open to public transit until I saw the routes. It just didn't make sense. So, I purchased a vehicle.	1/10/2021 4:15 PM
246	Cleanliness	1/10/2021 3:40 PM
247	Routes/traffic that would make it faster to ride the bus than drive.	1/10/2021 3:38 PM
248	If the bus went to Walmart	1/10/2021 3:04 PM
249	nothing	1/10/2021 2:39 PM
250	Nothing	1/10/2021 1:46 PM
251	Stops convenient to my home.	1/10/2021 1:36 PM
252	Nothing	1/10/2021 1:29 PM
253	Better hours. Safer and more visually pleasing stops. Clear signs to tell where to stop is located. More stops in areas used for businesses and apartment complexes.	1/10/2021 1:15 PM
254	As I am retired, probably nothing.	1/10/2021 1:13 PM
255	Price Route maps More locations/stops	1/10/2021 1:10 PM
256	If I were without a vehicle and felt safe.	1/10/2021 12:57 PM
257	Nothing	1/10/2021 12:49 PM
258	Not having to transfer downtown and direct routes to West End	1/10/2021 12:41 PM
259	MUCH less crime. Sidewalks	1/10/2021 12:20 PM
260	If there were places not far from home I could go to.	1/10/2021 12:04 PM
261	Not being shot	1/10/2021 12:01 PM
262	Not sure, the routes aren't clear to me. I'm a Detroit native, our transportation system differed greatly.	1/10/2021 11:34 AM
263	Better access points	1/10/2021 11:22 AM
264	Safer area	1/10/2021 8:51 AM
265	A far better design for bus traffic that moved away from the system that required every bus to go downtown. That spider like system is a failure. A spiderweb system is needed such that if I wanted to go to Brentwood, Bellevue or Hermitage from Antioch I should be able to without going downtown Nashville	1/10/2021 2:12 AM
266	Nothing	1/10/2021 12:01 AM
267	Nothing, I like being able to have control over where I'm going and my environment.	1/9/2021 11:45 PM
268	N/A	1/9/2021 10:34 PM
269	More stops	1/9/2021 9:54 PM

270	None. Lightrail maybe	1/9/2021 9:28 PM
271	Nothing	1/9/2021 8:53 PM
272	Easy and cheap monthly use cards (like \$20 a month unlimited rides). I don't ride because it's expensive and takes 2 hours to go ANYWHERE by bus.	1/9/2021 8:52 PM
273	Better traffic flow	1/9/2021 7:58 PM
274	More accessible to my neighborhood during snow days	1/9/2021 7:56 PM
275	Sidewalks to the bus stops, more bus stops, well lit and safe bus stops, more bus visits, security on buses and near them.	1/9/2021 7:21 PM
276	More stops, more routes, easier to understand.	1/9/2021 6:25 PM
277	Nothing	1/9/2021 6:08 PM
278	Direct, more frequent routes. Ability to pay by app or card (I don't carry cash) Bus stops in the neighborhood Sidewalks to and from the bus stop Covered bus shelters	1/9/2021 6:01 PM
279		1/9/2021 5:34 PM
280	Transportation hubs that would allow use of the system without having to go all the way downtown to change buses.	1/9/2021 4:23 PM
281	Better access, parking and more stops	1/9/2021 3:34 PM
282	More stops on side roads	1/9/2021 2:26 PM
283	Better schedules and more stops. Right now I'd have to walk a mile to and from the closest stop and be there an hour and a half before work to get to work in timeand it's only 5 miles away.	1/9/2021 2:10 PM
284	Nothing. Car owner	1/9/2021 1:50 PM
285	better stops/routes, safety precautions in place	1/9/2021 1:34 PM
286	Convenience to leaving my car at a place and to my work	1/9/2021 12:47 PM
287	Easier access to a bus stop, bus passes available for purchase online, more frequent routes to Franklin, Brentwood, Mt. Juliet & Murfreesboro without having to transfer busses downtown.	1/9/2021 12:45 PM
288	Nothing	1/9/2021 12:15 PM
289	Nothing. We need light rail. We should be looking to get people OFF the road. Buses won't cut it, and I can't think of a businessman or woman who would ride one too work unless it was out of necessity.	1/9/2021 11:34 AM
290	More routes	1/9/2021 11:04 AM
291	Better flow to the routes of transportation on bus routes. Not so arduous to get places.	1/9/2021 11:01 AM
292	Convenience	1/9/2021 10:35 AM
293	Knowing where it was going and when it would get there before I ride. Also knowing the bus fare. What is it now?	1/9/2021 9:31 AM
294	Easy payment system, frequent pick up/drop off times, walkability to bus stops, safe/well lit bus stops, easy to navigate bus system	1/9/2021 8:32 AM
295	Better routes	1/9/2021 8:04 AM
296	Safer environment, more express busses	1/9/2021 7:50 AM
297	Making it safer to get to a bus stop or a safe park and ride.	1/9/2021 7:21 AM
298	Nothing. I prefer my independence.	1/9/2021 6:47 AM
299	Nothing	1/9/2021 6:32 AM
300	Nothing	1/9/2021 6:24 AM
301	Better routes through residential areas	1/9/2021 6:07 AM

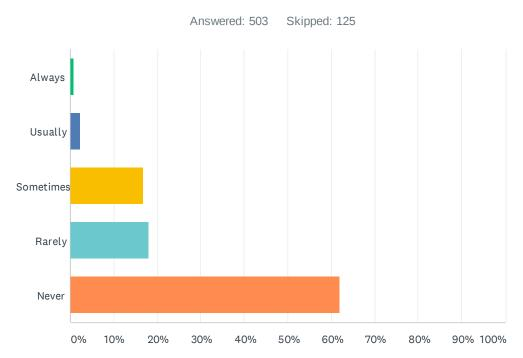
302	Consistent bus schedules. More bus frequency. Stops within my neighborhood.	1/9/2021 1:56 AM
303	If there were a nearby stop, which I could get to safely. Meaning more sidewalks.	1/9/2021 12:18 AM
304	If there were trains used with it	1/9/2021 12:15 AM
305	More schedules Better guidance on pickups and drops	1/8/2021 11:16 PM
306	Not interested in riding the bus	1/8/2021 10:53 PM
307	Safer	1/8/2021 10:50 PM
308	Advertising and having direct routes to downtown	1/8/2021 10:17 PM
309	Cleaner buses, more secure/safe, building stops (a better designated stop rather than looking as if I'm on the side of the road)	1/8/2021 10:15 PM
310	Sidewalks and transit station	1/8/2021 10:00 PM
311	Moving away from the hub-and-spoke routes. I would definitely take a bus to get me from my part of town (Priest Lake area off of Smith Springs Road) to work (Hickory Hollow area) or to get over toward the Nolensville Road/OHB area, but there's no way I'm doing it if I have to go in to the bus station first. If I could travel all the way down Bell/OHB toward Brentwood, then I would definitely consider it, as it's basically one long line down Bell.	1/8/2021 9:31 PM
312	N/A	1/8/2021 9:25 PM
313	nothing not safe here	1/8/2021 9:21 PM
314	More stores in the area	1/8/2021 9:18 PM
315	If it was free to tax payers and had convenient routes.	1/8/2021 9:10 PM
316	convenient to where I live and work	1/8/2021 8:50 PM
317	Accessability	1/8/2021 8:48 PM
318	probably nothing	1/8/2021 8:39 PM
319	Full fledge BRT or light rail system.	1/8/2021 8:26 PM
320	Nothing	1/8/2021 7:50 PM
321	N/,a	1/8/2021 7:40 PM
322	A route that connects all the outer communities of Davidson county instead of having to go all the way into town.	1/8/2021 7:35 PM
323	If it came closer to where I lived and if it were a train	1/8/2021 7:15 PM
324	Nothing	1/8/2021 6:55 PM
325	More accessibility, particularly sidewalks on Murfreesboro Pike, Bell Road, Hamilton Church Road, and Anderson Road.	1/8/2021 6:54 PM
326	Better located stops/ better bus shelters	1/8/2021 6:44 PM
327	Nothing	1/8/2021 6:43 PM
328	More stops	1/8/2021 6:18 PM
329	Scheduling	1/8/2021 5:46 PM
330	Easier access to routes and better situated stops.	1/8/2021 5:39 PM
331	Knowing that it wouldn't take 2 hours to get downtown.	1/8/2021 5:32 PM
332	I'd love to utilize the bus, but in order to do so, I need more frequent busses, more transition stops, more safety protocols, and a quicker commute,	1/8/2021 5:31 PM
333	Safety	1/8/2021 5:25 PM
334	A stop nearer my home.	1/8/2021 5:22 PM

335	Smaller local routes	1/8/2021 5:22 PM
336	More frequent and varied routes	1/8/2021 5:19 PM
337	Nothing, I prefer to drive.	1/8/2021 5:14 PM
338	Area roads need updating, with widening and MUCH less entrances and frequent stops for new or existing businesses or dwellingthese all need to be moved off the main thoroughfare into side streets. So that Murfreesboro pike may move more freely.	1/8/2021 5:14 PM
339	If it were safe and actually more convenient than driving.	1/8/2021 5:11 PM
340	Free fares, closer bus shelter,	1/8/2021 5:11 PM
341	Nothing	1/8/2021 5:10 PM
342	Safer parking Bigger bus shelters More protected bus shelters	1/8/2021 5:05 PM
343	Lateral bus routes that don't require a trip into the main hub downtown, thus shortening the time it would take to use the bus.	1/8/2021 5:04 PM
344	Nothing	1/8/2021 5:02 PM
345	Access to downtown quickly.	1/8/2021 5:02 PM
346	Nothing	1/8/2021 4:58 PM

Q16 How would you rank existing bus shelters in the study area?



ANSWER CHOICES	RESPONSES	
Very good	1.45%	7
Good	8.88% 4	.3
Neutral	43.39% 21	.0
Poor	30.17% 14	.6
Very poor	16.12% 7	'8
TOTAL	48	4



Q17 Do you ever walk in the study area?

ANSWER CHOICES	RESPONSES
Always	0.80% 4
Usually	2.39% 12
Sometimes	16.70% 84
Rarely	18.09% 91
Never	62.03% 312
TOTAL	503

Q18 What would encourage you to walk more?

Answered: 402 Skipped: 226

#	RESPONSES	DATE
1	Lighting; sidewalks; crosswalks	4/30/2021 12:21 PM
2	The crazy traffic, drag racing, and general unsafe nature of the area has lead me to never consider ever being a pedestrian in this area.	4/4/2021 10:05 AM
3	Sidewalks down Murfreesboro road to the intersections but more importantly for sidewalks to be on connector streets lined to recreational areas off smith springs at Murfreesboro rd. Need sidewalks down Smith springs and Anderson rd	3/30/2021 7:41 AM
4	Nice sidewalks, pretty landscaping and green spaces	3/28/2021 4:33 PM
5	Safe environment; less street racing, more police presence, more walking areas	3/27/2021 3:02 PM
6	Sidewalks.	3/26/2021 12:28 AM
7	sidewalks! and if it was clean and free of people begging for money.	3/25/2021 3:30 PM
8	SIDEWALKS!!!!	3/25/2021 3:08 PM
9	Sidewalks	3/25/2021 2:47 PM
10	More dogs leashed more sidewalks	3/24/2021 12:42 PM
11	side walks and lights	3/24/2021 10:04 AM
12	Armed guards	3/24/2021 12:00 AM
13	Safety	3/21/2021 9:52 PM
14	I live too far away to walkI am nearby but there are not adequate sidewalks and safety measures for pedestrians to get me the couple miles to this area.	3/21/2021 5:19 PM
15	More sidewalks and police presence.	3/19/2021 12:28 PM
16	Zero crime	3/18/2021 2:02 PM
17	traffic controls, somewhere to walk to. The old Kroger shopping center at Bell & Murfreesboro is horrific	3/18/2021 7:00 AM
18	greenery!! you need trees and pocket parks coffee shops, places to gather that are clean open and friendly	3/2/2021 2:59 PM
19	Safer environment	2/15/2021 9:49 AM
20	More retail shops	2/13/2021 9:56 PM
21	Sidewalks, police presence, more street lights, cameras, dog poop stations, less trash	2/12/2021 1:07 PM
22	A safer feeling environment	2/11/2021 8:49 AM
23	The sidewalks need to be leveled, trees need to be cut back because they are overgrowing on the sidewalk, and brighter lights	2/10/2021 10:16 PM
24	Safer sidewalks, more green space	2/10/2021 8:26 PM
25	More sidewalks	2/9/2021 11:18 PM
26	More time and availability and transportation to get to and from	2/9/2021 10:56 PM
27	SIDEWALKS!!! It is dangerous to walk down large portions of the Murfreesboro Rd corridor in the study area, especially and connecting streets like Zelida/Hamilton Church and nearby Mt. View Rd.	2/9/2021 10:20 PM

28	Remove all of the pawn shops, cash for gold, cash advance why not ban these predatory businesses that harm our community?	2/9/2021 10:07 PM
29	Nothing in the area	2/9/2021 9:31 PM
30	Safe, aesthetically pleasing manicured grounds with sidewalks and quality shops and eateries.	2/9/2021 8:47 PM
31	More safety, sidewalks, cleaner area, no panhandlers	2/9/2021 7:22 PM
32	More sidewalks, less trash.	2/9/2021 5:21 PM
33	I'm too old to walk in that area	2/9/2021 5:20 PM
34	It feels unsafe with the traffic	2/9/2021 4:44 PM
35	Walking trails	2/9/2021 4:30 PM
36	Security cameras Security lighting Patrol cars often Removal of homeless in area	2/9/2021 3:34 PM
37	Sit down restaurants and shopping centers.	2/9/2021 3:31 PM
38	sidewalks	2/9/2021 3:03 PM
39	I don't live in that area. I wouldn't walk there	2/9/2021 2:43 PM
40	More security	2/9/2021 2:38 PM
41	Larger police presence, better looking environment, buildings, walkways etc	2/9/2021 2:32 PM
42	More lights	2/9/2021 2:31 PM
43	A trailhead	2/9/2021 2:04 PM
44	Making Murfreesboro Road pedestrian friend or better yetmaking it survivable for pedestriansthe streets doesn't scream for pedestrians to be a part of it nor coexist	2/9/2021 1:53 PM
45	Green areas. Things to go to and do	2/9/2021 1:13 PM
46	Walking trails, dog parks	2/9/2021 12:46 PM
47	A nice row of interesting upscale mom and pop stores with a sidewalk and ample parking	2/3/2021 6:24 PM
48	sidewalks, lighting, security	2/3/2021 12:55 PM
49	Sidewalks!!!	1/31/2021 11:49 AM
50	Wider sidewalks	1/29/2021 4:19 PM
51	Bad back can't walk much	1/29/2021 10:44 AM
52	Slower traffic	1/28/2021 4:20 PM
53	If the area looked better in appearance where I felt safe.	1/27/2021 12:28 AM
54	Sidewalks	1/26/2021 9:14 PM
55	Sidewalks	1/25/2021 9:26 PM
56	sidewalks, set back from street. more green space	1/24/2021 9:10 AM
57	Police Station in the vicinity. Consistent police presence.	1/23/2021 8:52 PM
58	Less panhandlers, more responsible patrolling and sidewalks	1/23/2021 8:44 AM
59	Sidewalks	1/23/2021 7:24 AM
60	Better streets and sidewalks, lower crime rate	1/22/2021 2:51 PM
61	Attractive Building fronts, restaurants courtyard	1/21/2021 9:18 PM
62	If there were more green space and things to do I the areas, I'd probably walk around more.	1/21/2021 7:24 PM
63	sidewalks	1/21/2021 3:42 PM
64	Stores and restaurants closer together	1/21/2021 1:34 PM

65	safety	1/21/2021 12:43 PM
66	Side walks	1/21/2021 10:29 AM
67	Walking trails,,less traffic, speedbumps,police enforcement, I live off Hamilton Church,,racetrack !!	1/20/2021 11:58 PM
68	Walkway lighting, emergency call boxes, better social programs to reduce homelessness in the area.	1/20/2021 8:34 PM
69	Green space	1/20/2021 7:51 PM
70	Cross walks, Lighting, sidewalks	1/20/2021 3:37 PM
71	Shops side walks	1/20/2021 1:05 PM
72	Sidewalks on Rural Hill road	1/20/2021 12:11 PM
73	Better walking space (sidewalks)	1/19/2021 10:34 PM
74	Sidewalks, lighting	1/19/2021 10:06 PM
75	Sidewalks and a more beautified environment.	1/19/2021 7:44 PM
76	less: prostitutes, crazy people, homeless people	1/19/2021 5:45 PM
77	Safety. More green spaces. Many people walk in this area, but there are many cars. Drivers don't respect pedestrians. There are some sidewalks. There should be more sidewalks. There should be parks and green spaces. Cars drive quickly and sometimes run red lights	1/19/2021 4:52 PM
78	Less people driving like they stole the car, safer feeling environment, less graffiti on abandoned buildings (checkers, etc), less homeless people on practically every corner	1/19/2021 1:52 PM
79	better/more crosswalks I live about 1.5 mi off M'Boro Pk and would be more interested in biking	1/19/2021 9:43 AM
80	Sidewalks	1/19/2021 9:36 AM
81	Greenspace. Sidewalks away from heavy traffic.	1/19/2021 8:19 AM
82	Greenery, tree-lined median, consistent Sidewalks, art, sculptures	1/19/2021 1:33 AM
83	Sidewalks, attractive area	1/18/2021 9:28 PM
84	Nothing. Traffic too dangerous	1/18/2021 9:26 PM
85	Sidewalks	1/18/2021 9:02 PM
86	Lose weight	1/18/2021 8:52 PM
87	To be safer and more reasons to be there. Retail, restaurants	1/18/2021 7:44 PM
88	Safety	1/18/2021 5:16 PM
89	Sidewlaks	1/18/2021 4:49 PM
90	clean up the trash littering all over the roads	1/18/2021 2:17 PM
91	Green spaces. Dog park in this area. Playground.	1/18/2021 10:55 AM
92	More attractive space	1/18/2021 10:00 AM
93	Sidewalks, trails that were monitored and less crime in the area.	1/18/2021 9:38 AM
94	More sidewalks. Doesn't feel safe to walk on Murfreesboro Pike.	1/17/2021 9:44 PM
95	Feeling Safe	1/17/2021 9:14 PM
96	Nice Sidewalks, restaurants, and nicer looking buildings	1/17/2021 8:33 PM
97	Less Homeless People, Safety, Attractiveness	1/17/2021 8:27 PM
98	Clean and safe areas. Less panhandlers. Better lights.	1/17/2021 8:15 PM
99	Safety increase, more visibility of MNPD	1/17/2021 8:05 PM

100	Restaurants, retail plus green areas	1/17/2021 7:59 PM
101	More sidewalks, and if it felt safer	1/17/2021 7:40 PM
102	Sidewalks and a sense of being secure in the area.	1/17/2021 7:27 PM
103	Sidewalks & more greenspace	1/17/2021 7:25 PM
104	If it was cleaner and felt safer	1/17/2021 7:23 PM
105	Safe walking areas	1/17/2021 5:40 PM
106	A police station and more safety. Thin out the concentration of poverty and crime in the area by adding more market based housing.	1/17/2021 4:44 PM
107	side walks on Una Antioch RD	1/16/2021 11:03 PM
108	Better safety for walkers	1/16/2021 9:23 PM
109	Sidewalks. Sidewalks.	1/16/2021 4:51 PM
110	Safety, green space flowers trees, sudewalks	1/16/2021 2:05 PM
111	Interesting places	1/15/2021 8:20 PM
112	More sidewalks.	1/15/2021 7:49 PM
113	Sidewalks for one since I have a 1 year granddaughter that I would need to push in a stroller. When I first moved here I saw a woman trying to push the stroller on Bell Road near Kroger & she was struggling trying to push it through the hilly grass	1/15/2021 6:17 PM
114	Green space	1/15/2021 4:31 PM
115	Sidewalks and places to go.	1/15/2021 11:52 AM
116	Side walks	1/15/2021 11:08 AM
117	Places to go Ike shops and restaurants	1/14/2021 7:11 PM
118	Safer sidewalks. Crossings for walkers	1/14/2021 5:11 PM
119	Sidewalks and community events or parks	1/14/2021 2:33 PM
120	Several places next to each other that would be more interesting. Shops, coffee/sandwich like places. Look at the Gulch/Bellevue type areas. Upgrade and class this place up. A small park area maybe?	1/14/2021 10:37 AM
121	Additional safety protocols in place too many pedestrians are hit in Nashville and Antioch.	1/14/2021 10:00 AM
122	In that area? Nothing.	1/14/2021 8:28 AM
123	More safe walkways	1/14/2021 4:40 AM
124	Lower crime better path	1/13/2021 10:03 PM
125	More sidewalks, safer intersectionsa nearby park	1/13/2021 7:49 PM
126	sidewalks	1/13/2021 6:49 PM
127	Safe sidewalks, green spaces	1/13/2021 5:28 PM
128	Sidewalks and green spaces	1/13/2021 4:01 PM
129	Sidewalks	1/13/2021 2:09 PM
130	Safer walking conditions. Wider sidewalks, less trash on the road.	1/13/2021 2:00 PM
131	Safetylighting more patrols by police	1/13/2021 1:53 PM
132	Walking Path or sidewalks.	1/13/2021 1:39 PM
133	Enhancing police presence in the area.	1/13/2021 12:05 PM
134	Security features such as good lighting for evening walks. Places of interest to visit.	1/13/2021 10:16 AM

135	Feeling safe	1/13/2021 9:07 AM
136	Large sidewalks	1/13/2021 7:08 AM
137	Safer roads. Cars speed, race, and drive erratically in the area all times of day/night	1/12/2021 10:32 PM
138	Better sidewalks. More sidewalks.	1/12/2021 10:29 PM
139	sidewalks, stores of interest	1/12/2021 9:53 PM
140	Green space, walking trail	1/12/2021 9:45 PM
141	A safe community.	1/12/2021 9:38 PM
142	Sidewalks, parks, green space.	1/12/2021 9:37 PM
143	Safety	1/12/2021 9:30 PM
144	It's not safe to walk	1/12/2021 8:59 PM
144	A side walk down Cane Ridge Road!	1/12/2021 7:13 PM
146	Not being harassed by every panhandler and homeless person and not wading through trash.	1/12/2021 6:47 PM
147	Sidewalks	1/12/2021 5:52 PM
148	Not being robbed, ran over, or shot	1/12/2021 5:39 PM
149	Safety	1/12/2021 5:38 PM
150	None	1/12/2021 4:13 PM
151	safe walking trails without the fear of getting hit by kids racing on Mboro rd	1/12/2021 3:18 PM
152	Sidewalks, less vehicles. green spaces	1/12/2021 3:04 PM
153	Police presence and security	1/12/2021 2:45 PM
154	Adding side walks	1/12/2021 2:25 PM
155	If the area had more upscale restaurants like Fleming's, Central BBQ, Chappy's, Ruth Chris. For example this would allow us to walk several in a single night. Also more sidewalks would need to be added.	1/12/2021 2:14 PM
156	Safety	1/12/2021 1:47 PM
157	More retailers and entertainment zones. In addition to sidewalks for easy accessibility.	1/12/2021 1:45 PM
158	Not safe in any way	1/12/2021 12:49 PM
159	NOTHING. ABOUT 3 MILES FROM MY HOME OFF ANDERSON RD BEACH AREA	1/12/2021 12:48 PM
160	Local shops and eatery's	1/12/2021 11:27 AM
161	clean/ safety/ better police presence/ I'm tired of constantly being confronted by pan handlers. I have no idea if they are really in need/ or scammers/ or criminals. I feel unsafe	1/12/2021 11:16 AM
162	If it was safer to walk in the area. It's too dangerous for pedestrians.	1/12/2021 11:09 AM
163	No need for me to walk in that area	1/12/2021 10:29 AM
164	I do not walk along streets. Too dangerous with all the cars racing.	1/12/2021 10:20 AM
165	More trails	1/12/2021 10:02 AM
166	More green space and less crime	1/12/2021 9:21 AM
	An area to walk	1/12/2021 9:10 AM
167		
167 168	Nothing	1/12/2021 9:07 AM
		1/12/2021 9:07 AM 1/12/2021 9:04 AM
168	Nothing	

172	safety	1/12/2021 8:08 AM
173	Sidewalks	1/12/2021 7:29 AM
174	Side walks, no homeless population	1/12/2021 6:50 AM
175	Make the neighborhood safer.	1/12/2021 1:48 AM
176	I stopped walking once too many apartments. Crowded with too many people and the people on the corners.	1/12/2021 12:55 AM
177	Sidewalks; well lit streets; reduced speed limits; more traffic lights.	1/11/2021 11:34 PM
178	Appearance	1/11/2021 11:04 PM
L79	Safer crosswalks and sidewalks	1/11/2021 10:49 PM
180	Clean things up. Have retail stores and restaurants within walking distance of each other	1/11/2021 10:35 PM
L81	Safe and securw	1/11/2021 10:12 PM
182	Sidewalks	1/11/2021 9:58 PM
L83	Have better sidewalks an protection from the cars that drive so fast in those areas.	1/11/2021 9:52 PM
L84	Park	1/11/2021 9:32 PM
185	If the area looked better maintained. If there were more side walks or small shops and cute restaurants. Or a set walking trail, do walk, or exercise trail. I currently drive to the Anderson fitness trail. The area in question does not seem safe to walk through.	1/11/2021 8:38 PM
L86	Lower speed limit!!! People drive and run to many lights!! Never ever see police in the area's unless it's something going own!!! Sad but true	1/11/2021 8:34 PM
L87	Security in the parks	1/11/2021 8:28 PM
188	Nicer sidewalks and spaces meant to be approached by foot rather than giant parking lots	1/11/2021 7:46 PM
189	More/better sidewalks, safety features	1/11/2021 7:30 PM
190	Sidewalks with nicely landscaped walking path, benches to rest	1/11/2021 7:10 PM
.91	More green space with visible security.	1/11/2021 6:50 PM
192	Less litter, more sidewalks	1/11/2021 6:26 PM
193	giving myself a kick in my own ass	1/11/2021 5:15 PM
194	Sidewalks	1/11/2021 4:54 PM
L95	Safety and security	1/11/2021 4:47 PM
196	Less trash and broken glass to wade through. The amount of litter in this and surrounding areas is obscene.	1/11/2021 4:38 PM
197	Attractive sites. Safety. But until the crime issues are truly addressed in this area, I feel these development efforts are futile.	1/11/2021 4:37 PM
L98	Safer walkways	1/11/2021 4:33 PM
199	Nothing. Who wants to go walking in Antioch to be shot up?	1/11/2021 3:52 PM
200	Less homeless people.	1/11/2021 3:48 PM
201	Lighting	1/11/2021 3:34 PM
202	Shopping close together.	1/11/2021 3:19 PM
203	Nothing - area is too rough	1/11/2021 3:18 PM
204	Better sidewalks with more separation from the road.	1/11/2021 2:46 PM
205	More sidewalks and well marked, safe, crosswalks at major intersections.	1/11/2021 2:45 PM

206	Sidewalks	1/11/2021 2:34 PM
207	Better sidewalks	1/11/2021 1:56 PM
208	More sidewalks, although I usually prefer the treadmill in my own home.	1/11/2021 1:49 PM
209	sidewalks	1/11/2021 1:46 PM
210	Sidewalks	1/11/2021 1:43 PM
211	I don't like that close to the areas	1/11/2021 12:53 PM
212	Safety and a place to go	1/11/2021 12:33 PM
213	Sidewalks and developing the Hamilton Church/ Zelida area as well as the horrible intersection of Ham and Murf	1/11/2021 12:32 PM
214	More lights and people driving slower	1/11/2021 12:24 PM
215	safety - too many murders, assaults - it is a dangerous environment to leave your own yard on foot. I don't trust pedestrians who are walking along rd frontage at my home.	1/11/2021 12:24 PM
216	More sidewalks	1/11/2021 11:47 AM
217	More green space and trails, of course. I often go to Longhunter because of the view and to see changes in the forest. That's not practical in the corridor. There is also a fair amount of crime and homelessness and a park could be a magnet for that.	1/11/2021 11:47 AM
218	Safety	1/11/2021 11:33 AM
219	Nothing.	1/11/2021 11:30 AM
220	Sidewalks and more police patrol	1/11/2021 11:28 AM
221	Sidewalks that would allow you to safely walk on	1/11/2021 11:12 AM
222	Sidewalks	1/11/2021 10:34 AM
223	sidewalks	1/11/2021 10:33 AM
224	Sidewalks	1/11/2021 10:24 AM
225	Sidewalks	1/11/2021 10:17 AM
226	Sidewalks	1/11/2021 9:48 AM
227	N/a	1/11/2021 9:13 AM
228	If it's seemed safer, traffic wasn't so heavy, if the buildings looked more appealing and there is a heavy presence of homeless currently. Also south Nashville is extremely trashy -trash everywhere. Lastly the Hamilton church road intersection is extremely dangerous and I think has also been deadly on several occasions.	1/11/2021 8:42 AM
229	It would take a lot of change for me personally as I think these overall areas are unsafe and there's no need I have that would force me to walk anywhere in these areas.	1/11/2021 8:37 AM
230	A walking trail. How can we get side walks on Mt. View rd?!	1/11/2021 8:31 AM
231	More side walks but that would have to extend back through the neighborhoods.	1/11/2021 8:25 AM
232	Slower traffic and no panhandlers/junkies to make feel safer	1/11/2021 8:21 AM
233	The area is too sketchy to walk around comfortably. Everything needs a facelift.	1/11/2021 8:20 AM
234	Police presence, police precinct, actual business I'd be interested in walking to. Too much speeding, racing, and gunshots to walk safely in this area	1/11/2021 8:18 AM
235	safety, sidewalks	1/11/2021 8:06 AM
236	Nothing. People use Murfreesboro Road as a race track.	1/11/2021 8:04 AM
237	safer environment	1/11/2021 7:50 AM
238	Cleaning up the area. Removing the homeless rabble and beggars who dot the area and are	1/11/2021 7:38 AM

concentrated on the the corner of Murfreesboro Road and Bell Road along with the Kroger on Murfreesboro Road.

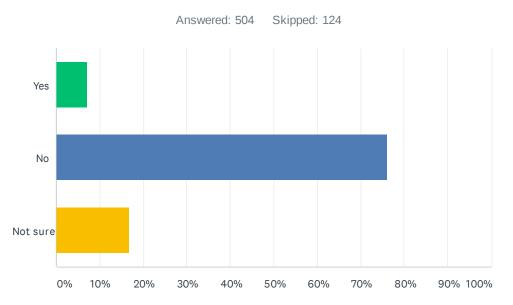
239	Eliminating the fear of getting hit by a speeding car, or getting robbed. Also, having more restaurants, etc.	1/11/2021 7:16 AM
240	safety, less traffic	1/11/2021 7:12 AM
241	nothing, too dangerouswhere is our police precinct??	1/11/2021 6:28 AM
242	Sidewalks, stores and restaurants in close proximity.	1/11/2021 5:50 AM
243	Open mall with sit down restaurants	1/11/2021 5:15 AM
244	More police presence! Less maniacal drivers!	1/11/2021 4:45 AM
245	A new south police presence in the entire Antioch area.	1/11/2021 3:35 AM
246	I would only walk here if it was a completely different world.	1/11/2021 1:25 AM
247	it to be safer	1/11/2021 1:12 AM
248	If there were sidewalks and why not put the ditches uderground?	1/10/2021 11:48 PM
249	Calmer traffic. The speeding in this zone is out of this world.	1/10/2021 11:43 PM
250	Controlled traffic flow and safety from speeding drivers.	1/10/2021 11:02 PM
251	Sidewalks and safer environment.	1/10/2021 10:30 PM
252	More sidewalks. I wouldn't feel safe walking now with so much traffic.	1/10/2021 10:12 PM
253	If crime was down & more Police protection in this area.	1/10/2021 10:12 PM
254	Safety	1/10/2021 10:01 PM
255	Safer community	1/10/2021 9:59 PM
256	These intersections are too busy with bad driving and speeding cars. This needs to be addressed before I would walk here.	1/10/2021 9:55 PM
257	Sidewalks with barriers to protect walkers from street racers.	1/10/2021 9:32 PM
258	Sidewalks! I'm from California and no side walks for me is so weird. Nashville is working it's way up glad to see some places adding sidewalks	1/10/2021 9:25 PM
259	More sidewalks and green space plus more of a police presence.	1/10/2021 9:18 PM
260	If we felt more safe and had a quieter and more pleasant environment to walk in. The area is loud, run down and dirty.	1/10/2021 9:15 PM
261	Walkways	1/10/2021 9:10 PM
262	Sidewalks and lighting	1/10/2021 8:56 PM
263	Safer streets. It's not pedestrian friendly.	1/10/2021 8:55 PM
264	Sidewalks. Hamilton church is a death trap	1/10/2021 8:45 PM
265	Sidewalks	1/10/2021 8:44 PM
266	Designated walking spaces that are safe. I currently walk just about every day mostly Hobson Pike because of the wide shoulder area.	1/10/2021 8:29 PM
267	More walkways	1/10/2021 8:27 PM
268	Terrible traffic. Poor safety. Too loud and congested. I walk in my own neighborhood, not the business areas.	1/10/2021 8:15 PM
269	The removal of check cashing facilities, pawn shops, and homeless people. If acts of violence were to drop by 70%. If there were more shops that I was interested in.	1/10/2021 7:56 PM
270	Mire sidewalk, places to cross the street for pedestrians. Speed less than 45.	1/10/2021 7:52 PM
271	Sidewalks	1/10/2021 7:27 PM

272	Better scenery	1/10/2021 7:13 PM
273	Sidewalks	1/10/2021 6:33 PM
274	Nothing	1/10/2021 6:01 PM
275	Police cracking down on aggressive and wreckless drivers	1/10/2021 5:49 PM
276	Need a police precinct & more police in the area-I rarely see them.	1/10/2021 5:36 PM
277	Sidewalks, general safety of the area, cracking down on the cars racing	1/10/2021 5:24 PM
278	Green spaces	1/10/2021 5:20 PM
279	sidewalks	1/10/2021 5:19 PM
280	Sidewalks, safety, small shops, bars, artisan neighborhoods. The area as it stands is very expansive, empty, and rough.	1/10/2021 5:11 PM
281	Nothing	1/10/2021 5:07 PM
282	Want to feel safe	1/10/2021 4:59 PM
283	Green space. Safety	1/10/2021 4:59 PM
284	Sidewalks, bike trails, more people walking	1/10/2021 4:45 PM
285	Unsure	1/10/2021 4:36 PM
286	Streetlights and sidewalk safety increased	1/10/2021 4:25 PM
287	Sidewalks. Lights. Cameras for protection and greenways/walking trails.	1/10/2021 4:15 PM
288	There not any walking space. So many ppl walking on road on Hamilton church because no area to walk. Very dangerous	1/10/2021 3:52 PM
289	Safety	1/10/2021 3:40 PM
290	Safer area	1/10/2021 3:38 PM
291	There are an awful lot of homeless in this area. Many of them obviously have drug problems. I'm not comfortable being asked for money all the time. I've carried food in my car for them and they don't want that. It makes me feel unsafe.	1/10/2021 3:38 PM
292	Better curbside appeal: LESS TRASH!!! More fresh, consistently cut grass and actual sidewalks.	1/10/2021 3:36 PM
293	If there were better things to walk to or maybe a park	1/10/2021 3:04 PM
294	If it was safe	1/10/2021 2:39 PM
295	more side walks and more traffic control devices	1/10/2021 2:24 PM
296	Sidewalks and places to walk to, green space, locally owned restaurants	1/10/2021 1:55 PM
297	Sidewalks	1/10/2021 1:46 PM
298	Increased businesses that could be visited in one shopping trip built within walking distance (<1 mile) - coffee shop, grocery store, bookstore, clothing retail, etc. Following that, sidewalks, cross walks, fewer lanes at the Murfreesboro/Bell intersection.	1/10/2021 1:36 PM
299	Sidewalks	1/10/2021 1:29 PM
300	A cleaner area, and drivers being held accountable for driving crazy and NO PANHANDLERS! The pan handlers are out of control	1/10/2021 1:26 PM
301	Sidewalks, traffic calming, more street lights, working street lights, more businesses and/or activities, and friendly police presence	1/10/2021 1:15 PM
302	Sidewalks and more frequent police presence.	1/10/2021 1:13 PM
303	Well defined walking pathways.	1/10/2021 1:10 PM
304	Better sidewalks and safety	1/10/2021 1:03 PM

305	Safety and walkable.	1/10/2021 12:57 PM
306	Less drag racing and speeders	1/10/2021 12:49 PM
307	Sidewalks! Especially between Hamilton Crossings Townhomes and the Club of Hickory Hollow!	1/10/2021 12:41 PM
308	MUCH less crime, sidewalks	1/10/2021 12:20 PM
309	If it were things there to walk to.	1/10/2021 12:04 PM
310	Lack of danger	1/10/2021 12:01 PM
311	Continuous Sidewalks and visibly more attractive area with shops and restaurants.	1/10/2021 11:34 AM
312	Better sidewalks, security	1/10/2021 11:22 AM
313	Safer	1/10/2021 8:51 AM
314	Sidewalks	1/10/2021 2:12 AM
315	Safer	1/10/2021 12:01 AM
316	Make the area safer.	1/9/2021 11:45 PM
317	Sidewalks, safer	1/9/2021 10:34 PM
318	Better sidewalks tree lined streets	1/9/2021 9:54 PM
319	More police. I view the area as unsafe	1/9/2021 9:28 PM
320	Nothing	1/9/2021 8:53 PM
321	Sidewalks that actually go somewhere and are well maintained and absent of people begging and leaving trash on the side of the road.	1/9/2021 8:52 PM
322	Lower speed limits	1/9/2021 7:58 PM
323	Sidewalks	1/9/2021 7:56 PM
324	Sidewalks, lighting, safety	1/9/2021 7:48 PM
325	Sidewalks, fewer panhandlers, better lighting, fewer stray dogs, easier access to safe places if you felt unsafe	1/9/2021 7:21 PM
326	Wider sidewalks. More grass between the road and sidewalk.	1/9/2021 6:25 PM
327	Less crime and crack down on street racing	1/9/2021 6:08 PM
328	More sidewalks. More businesses to walk to. For example: If I had dinner at Red Lobster and could walk a block down for ice cream and then another block for a movie, I would walk that area.	1/9/2021 6:01 PM
329	More sidewalks and safer streets. Lower speed limits	1/9/2021 5:34 PM
330	Safety	1/9/2021 5:30 PM
331	Better sidewalks	1/9/2021 5:11 PM
332	Better sidewalks, more crosswalks, green space	1/9/2021 4:23 PM
333	Sidewalks and safety	1/9/2021 3:34 PM
334	Sidewalks. Lights. Not as seedy looking.	1/9/2021 2:10 PM
335	Car owner	1/9/2021 1:50 PM
336	sidewalks	1/9/2021 1:34 PM
337	Safer areas to walk; fewer panhandlers	1/9/2021 1:09 PM
338	Safety	1/9/2021 12:47 PM
339	Nothing	1/9/2021 12:45 PM

340	safety	1/9/2021 12:23 PM
341	Cleaner well kept streets, sidewalks, no trash everywhere you look.	1/9/2021 12:15 PM
342	Sidewalks, interesting shops and restaurants to look into, art, sculptures	1/9/2021 11:34 AM
343	Better and more consistent sidewalks. More crosswalks.	1/9/2021 11:04 AM
344	Safe walking paths.	1/9/2021 11:01 AM
345	More green space, better and consistent sidewalks	1/9/2021 10:35 AM
346	Sidewalks on both sides of the street that are wide enough for people to pass each other and that are in good condition continually.	1/9/2021 9:31 AM
347	More well-lit areas, consistent sidewalks	1/9/2021 8:32 AM
348	Sidewalks Further from traffic Better crosswalks	1/9/2021 8:04 AM
349	To get the drug addicts off our corners begging.	1/9/2021 7:52 AM
350	More green space, safer environment	1/9/2021 7:50 AM
351	Sidewalks	1/9/2021 7:21 AM
352	More sidewalks	1/9/2021 6:47 AM
353	Nothing	1/9/2021 6:32 AM
354	Sidewalks	1/9/2021 6:24 AM
355	Sidewalks. Less crime	1/9/2021 6:07 AM
356	More sidewalks, more police presence, places to walk to within the area that aren't just fast food.	1/9/2021 1:56 AM
357	Greenspace, visually pleasing, walking trails	1/9/2021 1:48 AM
358	Sidewalks, trails, safe places to park to get to them	1/9/2021 12:18 AM
359	Sidewalks, grass, slower traffic	1/9/2021 12:15 AM
360	More shops Less car accidents Benches should be added at different locations should someone need to sit.	1/8/2021 11:16 PM
361	Sidewalks and safe walking paths, improved safety and security, traffic calming	1/8/2021 10:53 PM
362	It's unsafe due to high traffic and too much panhandling	1/8/2021 10:50 PM
363	Assemble walkways. Traffic safety	1/8/2021 10:38 PM
364	Make it have better sidewalks and seem safer with more lighting.	1/8/2021 10:17 PM
365	Improved and new sidewalks, walking trail, better, cleaner and appealing landscaping	1/8/2021 10:15 PM
366	mixed use developments and more retailers	1/8/2021 10:00 PM
367	More sidewalks, more/higher presence/visibility of police patrolling the area, a more inviting look, eliminating a lot of the filthy-looking businesses, businesses making effort to clean up trash from their parking lots, better lighting, less blight, etc.	1/8/2021 9:31 PM
368	N/A	1/8/2021 9:25 PM
369	more police presence	1/8/2021 9:21 PM
370	Sidewalks and crossing lights	1/8/2021 9:18 PM
371	Sidewalks, greenery, locally own shops and locally owned eateries.	1/8/2021 9:10 PM
372	sidewalks, feeling safe	1/8/2021 8:50 PM
373	Sidewalks, more police presence	1/8/2021 8:48 PM
374	Walking trails, more sidewalks	1/8/2021 8:39 PM

375	More sidewalks and more public transit	1/8/2021 8:26 PM
376	Better lighting and sidewalks	1/8/2021 8:01 PM
377	Nothing	1/8/2021 7:50 PM
378	N/,a	1/8/2021 7:40 PM
379	Nice sidewalks	1/8/2021 7:35 PM
380	Sidewalks and mom and pop shops.	1/8/2021 6:54 PM
381	Nothing. People run those lights all the time so it's not the safest.	1/8/2021 6:43 PM
382	greenways and green spaces as long as I felt safe using them	1/8/2021 6:32 PM
383	Sidewalks, Greenspace	1/8/2021 6:18 PM
384	Proper sidewalks. Adding trees and green spaces.	1/8/2021 5:57 PM
385	Sidewalks and greenspace	1/8/2021 5:46 PM
386	Sidewalks, increase in the safety of the area, more walkable communities and amenities.	1/8/2021 5:39 PM
387	Connected sidewalks on both sides	1/8/2021 5:32 PM
388	More traffic control (traffic is CRAZY in this area); to feel safer interacting with others on sidewalks; an overall more calming experience.	1/8/2021 5:31 PM
389	Safety	1/8/2021 5:25 PM
390	More safety features like sidewalks or bike lanes	1/8/2021 5:22 PM
391	Safer, wider sidewalks. Fewer unhoused people asking for money.	1/8/2021 5:19 PM
392	Police presence. Retail. Green space. Trash picked up	1/8/2021 5:16 PM
393	Clean sidewalks, removal of transient individuals on the corners, more police presence to prevent drag racing	1/8/2021 5:14 PM
394	Less crime AND MUCH MORE POLICE PRESENCE!!!! Mayor Cooper needs to understand Antioch has grown exponentially since I moved there in 1979 and the police presence is virtually non existent today	1/8/2021 5:14 PM
395	Sidewalks? This makes me mad. These are ridiculous questionshave you been there? Why would anyone walk there? It's an unsafe part of the road—near panhandlers, abandoned buildings, a Dollar Tree, and a trailer park. This is patronizing.	1/8/2021 5:11 PM
396	Nicer sidewalks with a buffer on street side	1/8/2021 5:11 PM
397	Nothing	1/8/2021 5:10 PM
398	Continuous sidewalks Less car traffic	1/8/2021 5:05 PM
399	Sidewalks, benches, lamp-posts, trashcans, etc.	1/8/2021 5:04 PM
400	More police presence	1/8/2021 5:02 PM
401	Sidewalks. Green space. Nice restaurant that you can sit outside	1/8/2021 5:02 PM
402	Police presence	1/8/2021 4:58 PM



Q19 Do you think the area has enough sidewalks?

ANSWER CHOICES	RESPONSES	
Yes	7.14%	36
No	76.19%	384
Not sure	16.67%	84
TOTAL		504

Q20 Where would you like to see additional sidewalks?

Answered: 290 Skipped: 338

#	RESPONSES	DATE
1	on Murfreeboro Pike between business - many areas have sidewalk gaps that force people to walk on the very busy street.	4/30/2021 12:21 PM
2	Smith Springs Roa from bell to the peninsula so people can enjoy nature shopping and the recreational area. Bell to the dead end of Anderson Rd. Edge O Lake from Murfreesboro rd to Lakeview school. The entire street of Owendale to Hamilton Church Road From Murfreesboro pike down Hamilton Church road to Owendale	3/30/2021 7:41 AM
3	Anderson Rd, Smith Springs Rd	3/28/2021 4:33 PM
4	Everywhere	3/27/2021 3:02 PM
5	Hamilton church to Rural Hill	3/26/2021 12:28 AM
6	everywhere	3/25/2021 3:30 PM
7	Everywhere!!!	3/25/2021 3:08 PM
8	Everywhere	3/25/2021 2:47 PM
9	Residential areas	3/24/2021 12:42 PM
10	all along Hamilton Church Road	3/24/2021 10:04 AM
11	Don't mean to be negative very few people walk anywhere anymore and all this bicycle space dedicated I have never seen any bicycle on it yet and many of the neighbors comment about this	3/24/2021 12:00 AM
12	Anderson Road	3/22/2021 11:14 AM
13	In the entire area	3/21/2021 9:52 PM
14	Wherever they're not. Sidewalks just end abruptly, then start up on the other side, with no crosswalks around.	3/21/2021 5:19 PM
15	Along Murfreesboro Road and also on Hamilton Church.	3/19/2021 12:28 PM
16	Busy roads	2/15/2021 9:49 AM
17	Hamilton Church Rd	2/13/2021 9:56 PM
18	Both sides of the street, in Antioch everywhere	2/12/2021 1:07 PM
19	Where wouldn't I?	2/11/2021 8:49 AM
20	N/A	2/10/2021 10:16 PM
21	Nashville as whole needs more sidewalks	2/10/2021 8:26 PM
22	Murfreesboro Road Areas, Hamilton Church road	2/9/2021 10:56 PM
23	Zelida, Hamilton Church Rd on both sides of Murfreesboro Road, along M'boro Rd all the way down to at least Mt View (preferably Summercrest or Hobson Pk).	2/9/2021 10:20 PM
24	Every street should have sidewalks.	2/9/2021 10:07 PM
25	In all the areas	2/9/2021 9:30 PM
26	Is safe areas that are picturesque and well-lit.	2/9/2021 8:47 PM
27	Up and down each side of M. Pike	2/9/2021 7:22 PM
28	Bell at Anderson, Anderson, all along Murfreesboro, Mt View, Hamilton	2/9/2021 7:19 PM

29	On both sides of Murfreesboro Road Both sides of Hamilton Church Road	2/9/2021 5:21 PM
30	too old to walk	2/9/2021 5:20 PM
31	Mount view	2/9/2021 4:30 PM
32	All the way down Murfreesboro road.	2/9/2021 3:31 PM
33	all along Murfreesboro Pike	2/9/2021 3:03 PM
34	Extended down M'boro road on both sides especially the closer you get to the Hamilton Church area	2/9/2021 2:38 PM
35	Off Hamilton pike	2/9/2021 2:32 PM
36	the full area of the study area both sides	2/9/2021 1:53 PM
37	Down Murfreesboro Rd pass Hamilton Church Crossing going toward Lavergne.	2/9/2021 1:17 PM
38	Na	2/9/2021 1:13 PM
39	Old Hickory Blvd, Murfreesboro Road	2/9/2021 12:46 PM
40	Along all roads.	2/9/2021 12:46 PM
41	all along Murfreesboro Rd. From WalMart all the way down Hamilton Church to Hobson Pike. Down Mt. View from Publix to Smith Springs Rd.	2/3/2021 12:55 PM
42	Hamilton church and tea garden way, lake towne drive	1/31/2021 11:49 AM
43	All along major streets. If wider like a greenway, we could get bikes off the street and give more room for cars. Would also be safer for bikers.	1/29/2021 4:19 PM
44	At least on one side of all the residential streets	1/25/2021 9:26 PM
45	sidewalks are all too close to busy street	1/24/2021 9:10 AM
46	All the way down Murfreesboro Pike	1/23/2021 8:52 PM
47	Hamilton church	1/23/2021 8:44 AM
48	Along all major streets	1/23/2021 7:24 AM
49	Hamilton church , forest view	1/22/2021 2:51 PM
50	Bellwood neighborhood.	1/21/2021 9:18 PM
51	Hamilton church road and Murfreesboro pike	1/21/2021 3:42 PM
52	everywhere	1/21/2021 12:43 PM
53	Bell RD and Hamilton church	1/21/2021 10:29 AM
54	Owendale Dr,,off Hamilton Church	1/20/2021 11:58 PM
55	Hamilton Church	1/20/2021 3:37 PM
56	On Rural Hill road	1/20/2021 12:11 PM
57	Sailboat	1/19/2021 10:34 PM
58	Along Murfreesboro Rd	1/19/2021 10:06 PM
59	Southeast side of Murfreesboro and Bell rd	1/19/2021 4:52 PM
60	Bell to Hamilton Church - if it adds new retail space. I don't have much reason to walk there right now.	1/19/2021 9:43 AM
61	Anywhere it is practical	1/19/2021 9:36 AM
62	Where there are none	1/18/2021 9:28 PM
63	Along Bell Road and Murfreesboro Rd	1/18/2021 9:02 PM
64	Eberywhere, but especially on Mboro Pk, Hamilton church rd	1/18/2021 4:49 PM

65	All along Murfreesboro Road. Also on Nashboro Blvd. I almost hit a lady with a shopping cart
	the other day on M'boro Rd. as the car in front of me veered away from her and didn't really
	allow me response time to veer away. There are a lot of international residents in this area and we need sidewalks.

1/18/2021 10:55 AM

	we need sidewalks.	
66	Continue from Publix on Murfreesboro road to Rural hill.	1/18/2021 9:38 AM
67	Murfreesboro road hamilton church	1/18/2021 9:33 AM
68	All the way to Mt. View	1/17/2021 8:33 PM
69	Along both side with out big breaks.	1/17/2021 7:40 PM
70	Murfreesboro Pike, Bell Road, and Rural Hill Road	1/17/2021 7:25 PM
71	Everywhere	1/17/2021 7:23 PM
72	Hamilton Church Rd	1/17/2021 7:15 PM
73	Both sides of road	1/17/2021 5:40 PM
74	Near the schools connecting to bus stop and near the low income housing. Hamilton Church to Walmart. Mt View Baby Ruth to eagle View Blvd. It has been my experience that even with sidewalk folks walk on the streets. Most of the community sidewalks re not passable as cars park ontop of them.	1/17/2021 4:44 PM
75	Una Antioch Pike	1/16/2021 11:03 PM
76	Especially, Hamilton Church and Anderson Road. These roads see foot traffic already but sidewalks are needed.	1/16/2021 4:51 PM
77	Everywhere and bike lanes	1/16/2021 2:05 PM
78	EVERYWHERE	1/15/2021 8:20 PM
79	Hamilton Church, and to fill in the gaps that exist along Bell Road and along Murfreesboro Pike.	1/15/2021 7:49 PM
80	Literally everywhere, especially in the older subdivisions—sidewalks literally end about 50 feet in either direction from school. Maybe that would encourage more bike riders to & from schools.	1/15/2021 6:17 PM
81	Wherever there are none	1/15/2021 4:31 PM
82	Hamilton church	1/15/2021 11:52 AM
83	Everywhere in the area	1/15/2021 11:08 AM
84	Leading up to Publix	1/14/2021 2:33 PM
85	Depends on what you put where.	1/14/2021 10:37 AM
86	Everywhere	1/14/2021 10:00 AM
87	All the way dow Murfreesboro Rd. To LaVergne (county line)	1/14/2021 4:40 AM
88	All the way down be rd	1/13/2021 9:56 PM
89	Everywhere where there isn't one.	1/13/2021 2:09 PM
90	Everywhere. On every road.	1/13/2021 2:00 PM
91	Anywhere in the study area	1/13/2021 12:05 PM
92	Hamilton Church/Murfreesboro Rd	1/13/2021 10:16 AM
93	On all major roadways, especially leading out of neighborhoods to bus routes. Hamilton Church, Bell and Murfreesboro should have them on both sides.	1/13/2021 7:08 AM
94	both sides of Murfreesboro Road, sidewalks to connect retail locations	1/12/2021 9:53 PM
95	Mt view road and bell	1/12/2021 9:45 PM
96	All along M'boro road	1/12/2021 9:38 PM

97On every street.1/12/2021 9.30 PM98Every where1/12/2021 9.30 PM99Away from the streets1/12/2021 9.30 PM90Down Cane Ridge Road, Blaifield Drive1/12/2021 5.29 PM101Both side of the road and in residential areas1/12/2021 5.39 PM102Along murfreesboro pike1/12/2021 4.39 PM103Not sure1/12/2021 4.39 PM104Trom hamitton church tont twe1/12/2021 4.39 PM105Niejtbors surrounding Apollo Middle School, Murfreesboro rd, Bell Rd1/12/2021 2.45 PM106All areas possible and leasible1/12/2021 2.45 PM107Everywhere1/12/2021 2.45 PM108The area which had the nice restaurants/bars.1/12/2021 2.45 PM109Closer to schools, Irrelly hate seeing sidewalks that deadend to nowhere. Sidewalks should1/12/2021 2.47 PM110NOT SURE1/12/2021 1.47 PM111NOT SURE1/12/2021 1.47 PM112On Hamitton rd1/12/2021 1.47 PM113All up and down Murfreesboro and Bell road.1/12/2021 1.47 PM114Everywhere1/12/2021 1.47 PM115All up and down Murfreesboro and Bell road.1/12/2021 1.47 PM116Down zetka street1/12/2021 1.47 PM117Anderson Road1/12/2021 1.47 PM118Hamitton church. Mourt view.1/12/2021 1.47 PM119All up and down Murfreesboro and Bell road.1/12/2021 1.47 PM119Hamitton church. Mourt view.1/12/2021 1.47 PM			
99Away from the streetsJ12/2021 8.39 PM100Down Cane Ridge Road, Blairfield DriveJ12/2021 7.13 PM101Both side of the road and in residential areasJ12/2021 5.22 PM102Along nurfreesboro pikeJ12/2021 6.39 PM103Not sureJ12/2021 3.18 PM104from hamilton church to mt viewJ12/2021 3.18 PM105Neighbors surrounding Apollo Middle School, Murfreesboro rd, Bell RdJ12/2021 3.04 PM106All areas possible and feasibleJ12/2021 2.45 PM107EverywhereJ12/2021 2.45 PM108The area which had the nice restaurants/hars.J12/2021 2.14 PM109Closer to schools. I really nate seeing sidewalks that deadend to nowhere. Sidewalks shouldJ12/2021 1.24 PM110EverywhereJ12/2021 1.24 PM111NOT SUREJ12/2021 1.24 PM112On Familton rdJ12/2021 1.24 PM113everywhere, main roads/ roads leading into neighborhoods, within neighborhoods if there is norm-spaninglyJ12/2021 1.25 AM114EverywhereJ12/2021 1.25 AM115All up and down Murfreesboro and Bell road.J12/2021 1.056 AM116Down zeida streetJ12/2021 1.056 AM117Anderson RoadJ12/2021 1.25 AM118Hamilton church. Mount view.J12/2021 1.25 AM119Murfreesboro rule and the intersections that were mentioned. Bell/Murfreesboro Pk to HighwayJ12/2021 1.25 AM120Very much soJ12/2021 1.25 AM121Anderson RoadJ12/2021 1.25 AM<	97	On every street.	1/12/2021 9:37 PM
100Down Cane Ridge Road, Blairfield Drive1/12/2021 7:13 PM101Both side of the road and in residential areas1/12/2021 5:25 PM102Along murfreesboro pike1/12/2021 3:38 PM103Not sure1/12/2021 3:38 PM104from hamilton church to mt view1/12/2021 3:38 PM105Neighbors surounding Apollo Middle School, Murfreesboro rd, Bell Rd1/12/2021 3:43 PM106All areas possible and feasible1/12/2021 2:45 PM107Everywhere1/12/2021 2:45 PM108The area which had the nice restaurants/hars.1/12/2021 2:42 PM109Closer to schools, I really hate seeing sitewalks that deadend to nowhere. Sidewalks should1/12/2021 1:47 PM110Everywhere1/12/2021 1:24 PM111NOT SURE1/12/2021 1:24 PM112On Hamilton rd1/12/2021 1:24 PM113Reverywhere. main roads/ roads leading into neighborhoods. within neighborhoods if there is room- spaning/1/12/2021 1:24 PM114Everywhere1/12/2021 1:25 AM115All up and down Murfreesboro and Bell road.1/12/2021 1:25 AM116Down zelda street1/12/2021 1:25 AM117Anderson Road1/12/2021 1:25 AM118Hamilton church. Mount view.1/12/2021 1:25 AM119Bath sides of all the intersections that were mentioned. Bell/Murfreesboro Pk to Highway witkept1/12/2021 1:25 AM112Jatcross Murfreesboro Road from Una Antioch to LaVergne/Couchville and the following contecting cornidous (i.e. Bell Road, Hamilton church. Hobison, Ph	98	Every where	1/12/2021 9:30 PM
11 Both side of the road and in residential areas 1/12/2021 5:32 PM 122 Along murfreesboro pike 1/12/2021 5:39 PM 133 Not sure 1/12/2021 3:34 PM 104 from hamilton church to m view 1/12/2021 3:34 PM 105 Neighbors surrounding Apollo Middle School, Murfreesboro rd, Bell Rd 1/12/2021 2:35 PM 106 All areas possible and feasible 1/12/2021 2:45 PM 107 Everywhere 1/12/2021 2:25 PM 108 The area which had the nice restaurants/bars. 1/12/2021 2:24 PM 109 Closer to schools. I really hate seeing sidewalks that deadend to nowhere. Sidewalks should 1/12/2021 1:47 PM 110 Everywhere 1/12/2021 1:47 PM 111 NOT SURE 1/12/2021 1:24 PM 112 On Hamilton rd 1/12/2021 1:24 PM 113 everywhere. 1/12/2021 1:24 PM 114 Everywhere 1/12/2021 1:24 PM 114 Everywhere. 1/12/2021 1:24 PM 114 Everywhere. 1/12/2021 1:24 PM 113 diverse. 1/12/2021 1:24 PM 114	99	Away from the streets	1/12/2021 8:59 PM
102Along mufreesboro pike11/2/2021 5:39 PM103Not sure1/12/2021 3:18 PM104from hamilton church to mt view1/12/2021 3:18 PM105Neighbors surrounding Apollo Middle School, Mufreesboro rd, Bell Rd1/12/2021 3:04 PM106All areas possible and feasible1/12/2021 2:25 PM107Everywhere1/12/2021 2:24 PM108The area which had the nice restaurants/hars.1/12/2021 2:24 PM109Closer to schools. I really hate seeing sidewalks that deadend to nowhere. Sidewalks should1/12/2021 1:47 PM110Everywhere1/12/2021 1:24 PM111NOT SURE1/12/2021 1:24 PM111On Hamilton rd1/12/2021 1:24 PM111On Hamilton rd1/12/2021 1:24 PM112On Hamilton rd1/12/2021 1:24 PM113Reverywhere1/12/2021 1:24 PM114Everywhere1/12/2021 1:24 PM115All qu and down Mufreesboro and Bell road.1/12/2021 1:26 AM116Bour zelda street1/12/2021 1:26 AM117Anderson Road1/12/2021 1:26 AM118Hamilton church. Mount view.1/12/2021 1:26 AM119Mufreesboro rd. Nashvori village Hamilton church. Existing side walks are over grown and prince from just saying!1/12/2021 1:25 AM120Very much so1/12/2021 1:25 AM121Bath sides of all the intersections that were mentioned. Bell/Mufreesboro Pk to Highwarp1/12/2021 1:25 AM121La cross Mufreesboro Road from UnA Articch to LavergneCouchville, and thefolowing <b< td=""><td>100</td><td>Down Cane Ridge Road, Blairfield Drive</td><td>1/12/2021 7:13 PM</td></b<>	100	Down Cane Ridge Road, Blairfield Drive	1/12/2021 7:13 PM
Not sure 1/12/2021 4.13 PM 104 from hamilton church to mt view 1/12/2021 3.18 PM 105 Neighbors surrounding Apollo Middle School, Murfreesboro rd, Bell Rd 1/12/2021 3.04 PM 106 All areas possible and feasible 1/12/2021 2.45 PM 107 Everywhere 1/12/2021 2.24 PM 108 The area which had the nice restaurants/bars. 1/12/2021 2.44 PM 109 Closer to schools. Incelly hate seeing sidewalks that deadend to nowhere. Sidewalks should 1/12/2021 1.24 PM 110 Everywhere 1/12/2021 1.24 PM 111 NOT SURE 1/12/2021 1.24 PM 112 On Hamitton rd 1/12/2021 1.24 PM 112 On Hamitton rd 1/12/2021 1.24 PM 113 everywhere.main roads/ roads leading into neighborhoods. within neighborhoods if there is 1/12/2021 1.24 PM 114 Everywhere 1/12/2021 1.24 PM 1/12/2021 1.24 PM 115 All up and down Murfreesboro and Bell road. 1/12/2021 1.24 PM 116 Down zelda stret 1/12/2021 1.25 AM 117 Anderson Road 1/12/2021 6.20 AM 118	101	Both side of the road and in residential areas	1/12/2021 5:52 PM
144from hamilton church to mt view1/12/2021 3:18 PM105Neighbors surrounding Apollo Middle School, Murfreesboro rd, Bell Rd1/12/2021 2:04 PM106All areas possible and feasible1/12/2021 2:25 PM107Everywhere1/12/2021 2:25 PM108The area which had the nice restaurants/bars.1/12/2021 2:24 PM109Closer to schools. I really hate seeing sidewalks that deadend to nowhere. Sidewalks should1/12/2021 1:47 PM110Everywhere1/12/2021 1:24 PM111NOT SURE1/12/2021 1:24 PM112On Hamilton rd1/12/2021 1:24 PM113everywhere. main roads/ roads leading into neighborhoods. within neighborhoods if there is orm- sparingly1/12/2021 1:24 PM114Everywhere. main roads/ roads leading into neighborhoods. within neighborhoods if there is orm- sparingly1/12/2021 1:24 PM115All up and down Murfreesboro and Bell road.1/12/2021 1:36 AM116Down zelda street1/12/2021 0:56 AM117Anderson Road1/12/2021 6:50 AM118Hamilton church. Mount view.1/12/2021 6:50 AM119Both sites of all the intersections that were mentioned. Bell/Murfreesboro Pk to Highway writer.1/12/2021 1:36 PM120Veyr much so1/11/2021 1:35 AM121Fuery Street1/11/2021 1:35 PM123All across Murfreesboro Road from Una Antioch to LaVergne/Couchville and the following connecting corridors (i.e. Bell Road, Hamilton Church, Hobson, Pinhook, LaVergne Couchville All 1/12/2021 1:35 PM124All across Murfreesbo	102	Along murfreesboro pike	1/12/2021 5:39 PM
105Neighbors surrounding Apollo Middle School, Murfreesboro rd, Bell Rd1/12/2021.3:04 PM106All areas possible and feasible1/12/2021.2:45 PM107Everywhere1/12/2021.2:25 PM108The area which had the nice restaurants/bars.1/12/2021.2:14 PM109Closer to schools. I really hate seeing sidewalks that deadend to nowhere. Sidewalks should involve consistent connection and not just stop.1/12/2021.1:47 PM110Everywhere1/12/2021.1:47 PM111NOT SURE1/12/2021.1:2:48 PM112On Hamilton rd1/12/2021.1:2:48 PM113everywhere. main roads/ roads leading into neighborhoods. within neighborhoods if there is orom- sparingly1/12/2021.1:2:61 PM114Bown zelda street1/12/2021.1:2:61 PM115All up and down Murfreesboro and Bell road.1/12/2021.1:2:61 PM116Anderson Road1/12/2021.8:30 AM117Anderson Road1/12/2021.8:30 AM118Hamilton church. Mount view.1/12/2021.1:2:65 AM119Murfreesboro rd. Nashvori village Hamilton church. Exsisting side walks are over grown and yrikept1/12/2021.1:2:65 AM121Sh sides of all the intersections that were mentioned. Bell/Murfreesboro Pk to Highway Mt. View Road1/12/2021.1:3:65 AM122All across Murfreesboro Road from Una Antioch to LaVergne/Couchville and the following omnecting combines (i.e. Bell Road, Hamilton church, Hobson, Pinhook, LaVergne Couchwill Mt. View Road1/11/2021.1:3:5 AM123I lavers Studifeesboro Road from Una Antioch to LaVergne/Couchville and the following om	103	Not sure	1/12/2021 4:13 PM
106All areas possible and feasible1/12/2021 2:45 PM107Everywhere1/12/2021 2:25 PM108The area which had the nice restaurants/bars.1/12/2021 2:14 PM109Closer to schools. I really hate seeing sidewalks that deadend to nowhere. Sidewalks should involve consistent connection and not just stop.1/12/2021 1:47 PM110Everywhere1/12/2021 1:2:49 PM111NOT SURE1/12/2021 1:2:48 PM112On Hamilton rd1/12/2021 1:2:48 PM113everywhere. main roads/ roads leading into neighborhoods. within neighborhoods if there is room-sparingly1/12/2021 1:1:6 AM114Everywhere. main roads/ roads leading into neighborhoods. within neighborhoods if there is pown zelda streat1/12/2021 1:1:6 AM115All up and down Murfreesboro and Bell road.1/12/2021 8:10 AM116Down zelda streat1/12/2021 8:10 AM117Anderson Road1/12/2021 8:10 AM118Hamilton church. Mount view.1/12/2021 6:50 AM119Murfreesboro rd. Nashvori village Hamilton church. Exsisting side walks are over grown and yrikept1/12/2021 6:50 AM120Very much so1/12/2021 6:50 AM121Both sides of all the intersections that were mentioned. Bell/Murfreesboro Pk to Highway1/12/2021 1:43 PM122All across Murfreesboro Road from Una Antioch to LaVergne/Couchville and the following onnecting cordios (i.e. Bell Road, Hamilton Church, Hobson, Pinhook, LaVergne Couchville1/11/2021 1:32 PM123Every street1/11/2021 0:49 PM1/11/2021 0:49 PM124 <td< td=""><td>104</td><td>from hamilton church to mt view</td><td>1/12/2021 3:18 PM</td></td<>	104	from hamilton church to mt view	1/12/2021 3:18 PM
107EverywhereJ12/2021 2:25 PM108The area which had the nice restaurants/bars.J12/2021 2:14 PM109Closer to schools. I really hate seeing sidewalks that deadend to nowhere. Sidewalks should involve consistent connection and not just stop.J12/2021 1:47 PM110EverywhereJ12/2021 1:24 PM111NOT SUREJ12/2021 1:24 PM112On Hamilton ridJ12/2021 1:27 AM113everywhere. main roads/ roads leading into neighborhoods. within neighborhoods if there is room- sparinglyJ12/2021 1:16 AM114EverywhereJ12/2021 1:16 AM115All up and down Murfreesboro and Bell road.J12/2021 1:228 AM116Down zelda streetJ12/2021 8:0 AM117Anderson RoadJ12/2021 7:29 AM118Hamilton church. Mount view.J12/2021 7:29 AM119Murfreesboro rol. Nashvori village Hamilton church . Exsisting side walks are over grown and yrkeptJ12/2021 1:25 AM121Soth sides of all the intersections that were mentioned. Bell/Murfreesboro Pk to Highway Patrol. I'm just saying!J11/2021 1:25 AM122Every streetJ11/2021 1:25 AM123Every streetJ11/2021 1:25 AM124All across Murfreesboro Road from Una Antioch to LaVergne/Couchville and the following!J11/2021 1:32 AM124I hit way to Donelson PkJ11/2021 1:32 AM125I wish there were sidewalks along the length of Anderson Rd.J11/2021 8:38 PM125I wish there were sidewalks along the length of Anderson Rd.J11/2021 8:38 PM12	105	Neighbors surrounding Apollo Middle School, Murfreesboro rd, Bell Rd	1/12/2021 3:04 PM
108The area which had the nice restaurants/bars.1/1/2/2021 2:14 PM109Closer to schools. I really hate seeing sidewalks that deadend to nowhere. Sidewalks should involve consistent connection and not just stop.1/1/2/2021 12:49 PM110Everywhere1/1/2/2021 12:49 PM111NOT SURE1/1/2/2021 12:49 PM112On Hamilton rd1/1/2/2021 11:27 AM113everywhere. main roads/ roads leading into neighborhoods. within neighborhoods if there is room-sparingly1/1/2/2021 11:16 AM114Everywhere. main roads/ roads leading into neighborhoods. within neighborhoods if there is room-sparingly1/1/2/2021 12:49 PM114Everywhere. main roads/ roads leading into neighborhoods. within neighborhoods if there is room-sparingly1/1/2/2021 12:43 PM115All up and down Murfreesboro and Bell road.1/1/2/2021 12:50 AM116Down zelda street1/1/2/2021 8:50 AM117Anderson Road1/1/2/2021 8:50 AM118Hamilton church. Mount view.1/1/2/2021 9:21 AS119Murfreesboro rd. Nashvori village Hamilton church. Exsisting side walks are over grown and whree grown and whree grown and patrol. I'm just saying!1/1/2/2021 12:55 AM120Very much so1/1/2/2021 12:55 AM121Both sides of all the intersections that were mentioned. Bell/Murfreesboro Pk to Highway Mt. View Road1/1/2/2021 12:55 AM122Every street1/1/2/2021 12:55 AM123Every street1/1/2/2021 13:34 PM124All across Murfreesboro Road from Una Antioch to LaVergne/Couchville and the following	106	All areas possible and feasible	1/12/2021 2:45 PM
109Note consistent connection and not just stop.1110110Everywhere1/12/2021 1:47 PM111NOT SURE1/12/2021 1:248 PM112On Hamilton rd1/12/2021 1:27 AM113everywhere. main roads/ roads leading into neighborhoods. within neighborhoods if there is paringly1/12/2021 1:27 AM114Everywhere. main roads/ roads leading into neighborhoods. within neighborhoods if there is paringly1/12/2021 1:16 AM114Everywhere1/12/2021 0:56 AM114Everywhere1/12/2021 3:14 PM114Everywhere1/12/2021 1:16 AM116Down zelda street1/12/2021 3:19 AM117Anderson Road1/12/2021 6:50 AM118Hamilton church. Mount view.1/12/2021 6:50 AM119Muffreesboro rd. Nashvori village Hamilton church. Exsisting side walks are over grown and ynkept1/12/2021 1:25 AM120Very much so1/12/2021 1:25 AM121Both sides of all the intersections that were mentioned. Bell/Muffreesboro Pk to Highway whrt. View Road1/11/2021 1:25 AM122All across Muffreesboro Road from Una Antioch to LaVergne/Couchville and the following connecting corridors (i.e. Bell Road, Hamilton Church, Hobson, Pinhook, LaVergne Couchville getting hit by cars. Because we had sidewalks, not just on one side. So stupid here!!1/11/2021 8:34 PM123Everywhere!!!! Grew up in Michigan they were our lifesaving. Harley ever hearing of people getting hit by cars. Because we had sidewalks, not just on one side. So stupid here!!!1/11/2021 8:34 PM124Mufreesboro Road and Hamilton Pik	107	Everywhere	1/12/2021 2:25 PM
involve consistent connection and not just stop. 110 Forsywhere 1/2/021 12:49 PM 111 NOT SURE 1/2/021 12:48 PM 112 On Hamiton rd 1/2/021 12:48 PM 113 Roywhere, main roads/ roads leading into neighborhoods, within neighborhoods filtereis in springly 1/2/021 12:7 AM 114 Forsywhere, main roads/ roads leading into neighborhoods, within neighborhoods filtereis in springly 1/2/021 12:6 AM 115 Al up and down Mufreesbora and Bell road. 1/2/021 12:1 AM 116 Down zelda street 1/2/021 12:3 AM 117 Anderson Road 1/2/021 12:3 AM 118 Hamiton church. Mount view. 1/2/021 12:3 AM 119 Suffersbord Abstropt village Hamilton church. Existing side walks are over grown and stop springly 1/2/021 12:3 AM 120 Ver much so 1/2/021 12:3 AM 1/2/021 12:3 AM 121 Bactors Suffreesbord Road from Una Anticoch to LaVergne/Couchville and the following to the view Road 1/1/2021 12:3 AM 121 Ver street 1/1/2021 12:3 AM 1/1/2021 12:3 AM 122 Suffreesbord Road from Una Anticoch to LaVergne/Couchville and Lavergne Couch and Hamilton Church, Hobson, Pinhock,	108	The area which had the nice restaurants/bars.	1/12/2021 2:14 PM
111NOT SURE1/12/2021 12:248 PM112On Hamilton rd1/12/2021 11:27 AM113everywhere, main roads/ roads leading into neighborhoods. within neighborhoods if there is noom-sparingly1/12/2021 11:16 AM114Everywhere1/12/2021 10:56 AM115All up and down Murfreesboro and Bell road.1/12/2021 9:21 AM116Down zelda street1/12/2021 9:21 AM117Anderson Road1/12/2021 8:50 AM118Hamilton church. Mount view.1/12/2021 7:29 AM119Murfreesboro rd. Nashvori village Hamilton church. Exsisting side walks are over grown and ynkept1/12/2021 1:48 AM120Very much so1/12/2021 1:25 SAM121Both sides of all the intersections that were mentioned. Bell/Murfreesboro Pk to Highway1/12/2021 1:25 AM122All across Murfreesboro Road from Una Antioch to LaVergne/Couchville and the following conscriting corridors (i.e. Bell Road, Hamilton Church, Hobson, Pinhook, LaVergne Couchville Mt. View Road1/11/2021 1:34 PM124All the way to Donelson Pk1/11/2021 8:38 PM125I wish there were sidewalks along the length of Anderson Rd.1/11/2021 8:38 PM125I wish there were sidewalks along the length of Anderson Rd.1/11/2021 8:32 PM127Murfreesboro Road and Hamilton Pike1/11/2021 8:32 PM128All along Murfreesboro Pike and Bell Road.1/11/2021 8:32 PM129Setting hit by cars. Because we had sidewalks, not just on one side. So stupid here!!1/11/2021 8:32 PM126Kurfreesboro Road and Hamilton Pike1/11/202	109		1/12/2021 1:47 PM
112On Hamilton rd1/12/2021 11:27 AM113everywhere, main roads/ roads leading into neighborhoods. within neighborhoods if there is1/12/2021 11:16 AM114Everywhere1/12/2021 10:56 AM115All up and down Murfreesboro and Bell road.1/12/2021 9:21 AM116Down zelda street1/12/2021 8:50 AM117Anderson Road1/12/2021 8:19 AM118Hamilton church. Mount view.1/12/2021 6:50 AM119Murfreesboro rd. Nashvori village Hamilton church . Exsisting side walks are over grown and ynkept1/12/2021 6:50 AM120Very much so1/12/2021 1:48 AM121Both sides of all the intersections that were mentioned. Bell/Murfreesboro Pk to Highway patrol. I'm just saying!1/12/2021 1:255 AM122Every street1/11/2021 10:49 PM123Every street1/11/2021 0:49 PM124All the way to Donelson Pk1/11/2021 0:49 PM125I wish there were sidewalks along the length of Anderson Rd.1/11/2021 0:29 AS126Everywhere!!! Grew up in Michigan they were our lifesaving. Harley ever hearing of people getting hit by cars. Because we had sidewalks, not just on one side. So stupid here!!1/11/2021 8:34 PM127Murfreesboro Road and Hamilton Pike1/11/2021 8:28 PM128All along Murfreesboro Pike and Bell Road.1/11/2021 7:30 PM129Hamilton church, and Anderson Rd1/11/2021 6:26 PM	110	Everywhere	1/12/2021 12:49 PM
113everywhere. main roads/ roads leading into neighborhoods. within neighborhoods if there is room- sparingly1/12/2021 11:16 AM114Everywhere1/12/2021 10:56 AM115All up and down Murfreesboro and Bell road.1/12/2021 9:21 AM116Down zelda street1/12/2021 8:50 AM117Anderson Road1/12/2021 8:19 AM118Hamilton church. Mount view.1/12/2021 7:29 AM119Murfreesboro rd. Nashvori village Hamilton church . Exsisting side walks are over grown and ynkept1/12/2021 1:48 AM120Very much so1/12/2021 1:48 AM121Both sides of all the intersections that were mentioned. Bell/Murfreesboro Pk to Highway Patrol. I'm just saying!1/12/2021 1:255 AM122All across Murfreesboro Road from Una Antioch to LaVergne/Couchville and the following, Mt. View Road1/11/2021 10:49 PM123Every street1/11/2021 10:49 PM124All the way to Donelson Pk1/11/2021 8:38 PM125I wish there were sidewalks along the length of Anderson Rd.1/11/2021 8:38 PM126Everywhere!!! Grew up in Michigan they were our lifesaving. Harley ever hearing of people getting hit by cars. Because we had sidewalks, not just on one side. So stupid here!!1/11/2021 8:34 PM127Murfreesboro Road and Hamilton Pike1/11/2021 8:32 PM128All along Murfreesboro Pike and Bell Road.1/11/2021 7:30 PM129Hamilton church and Anderson Rd1/11/2021 6:26 PM	111	NOT SURE	1/12/2021 12:48 PM
ioom sparingly114Everywhere1/12/2021 10:56 AM115All up and down Murfreesboro and Bell road.1/12/2021 9:21 AM116Down zelda street1/12/2021 8:50 AM117Anderson Road1/12/2021 8:19 AM118Hamilton church. Mount view.1/12/2021 7:29 AM119Murfreesboro nd. Nashvori village Hamilton church. Exsisting side walks are over grown and ynkept1/12/2021 1:25 AM120Very much so1/12/2021 1:25 AM121Both sides of all the intersections that were mentioned. Bell/Murfreesboro Pk to Highway atroi. I'm just saying!1/12/2021 1:25 AM122All across Murfreesboro Road from Una Antioch to LaVergne/Couchville and the following ort. View Road1/11/2021 11:34 PM123Every street1/11/2021 10:49 PM124All the way to Donelson Pk1/11/2021 10:49 PM125Ivish typer esidewalks along the length of Anderson Rd.1/11/2021 8:34 PM126Everywheref!! Grew up in Michigan they were our lifesaving. Harley ever hearing of people getting hit by cars. Because we had sidewalks, not just on one side. So stupid here!!1/11/2021 8:32 PM127Murfreesboro Road and Hamilton Pike1/11/2021 8:32 PM128All along Murfreesboro Pike and Bell Road.1/11/2021 8:32 PM128All along Murfreesboro Pike and Bell Road.1/11/2021 7:30 PM129Hamilton church and Anderson Rd1/11/2021 7:30 PM	112	On Hamilton rd	1/12/2021 11:27 AM
115All up and down Murfreesboro and Bell road.1/12/2021 9:21 AM116Down zelda street1/12/2021 8:50 AM117Anderson Road1/12/2021 8:50 AM118Hamilton church. Mount view.1/12/2021 7:29 AM119Murfreesboro rd. Nashvori village Hamilton church . Exsisting side walks are over grown and ynkept1/12/2021 6:50 AM120Very much so1/12/2021 1:48 AM121Both sides of all the intersections that were mentioned. Bell/Murfreesboro Pk to Highway Patrol. I'm just saying!1/12/2021 1:255 AM122All across Murfreesboro Road from Una Antioch to LaVergne/Couchville and the following connecting corridors (i.e. Bell Road, Hamilton Church, Hobson, Pinhook, LaVergne Couchville, Mt. View Road1/11/2021 1:34 PM123Every street1/11/2021 10:49 PM124All the way to Donelson Pk1/11/2021 8:38 PM125I wish there were sidewalks along the length of Anderson Rd.1/11/2021 8:38 PM126Everywhere!!! Grew up in Michigan they were our lifesaving. Harley ever hearing of people getting hit by cars. Because we had sidewalks, not just on one side. So stupid here!!1/11/2021 8:38 PM127Murfreesboro Road and Hamilton Pike1/11/2021 8:28 PM128All along Murfreesboro Pike and Bell Road.1/11/2021 7:30 PM129Hamilton church and Anderson Rd1/11/2021 7:30 PM	113		1/12/2021 11:16 AM
116Down zelda street1/12/2021 8:50 AM117Anderson Road1/12/2021 8:19 AM118Hamilton church. Mount view.1/12/2021 7:29 AM119Mufreesboro rd. Nashvori village Hamilton church . Exsisting side walks are over grown and ynkept1/12/2021 6:50 AM120Very much so1/12/2021 1:48 AM121Both sides of all the intersections that were mentioned. Bell/Murfreesboro Pk to Highway partic. I'm just saying!1/12/2021 1:255 AM122All across Murfreesboro Road from Una Antioch to LaVergne/Couchville and the following connecting corridors (i.e. Bell Road, Hamilton Church, Hobson, Pinhook, LaVergne Couchville, Mt. View Road1/11/2021 11:34 PM123Every street1/11/2021 10:49 PM124All the way to Donelson Pk1/11/2021 9:58 PM125I wish there were sidewalks along the length of Anderson Rd.1/11/2021 8:38 PM126Everywhere!!! Grew up in Michigan they were our lifesaving. Harley ever hearing of people getting hit by cars. Because we had sidewalks, not just on one side. So stupid here!!1/11/2021 8:38 PM127Murfreesboro Pike and Bell Road.1/11/2021 8:38 PM128All along Murfreesboro Pike and Bell Road.1/11/2021 8:30 PM129Hamilton church and Anderson Rd1/11/2021 7:30 PM	114	Everywhere	1/12/2021 10:56 AM
117Anderson Road1/12/2021 8:19 AM118Hamilton church. Mount view.1/12/2021 7:29 AM119Murfreesboro rd. Nashvori village Hamilton church . Exsisting side walks are over grown and ynkept1/12/2021 6:50 AM120Very much so1/12/2021 1:48 AM121Both sides of all the intersections that were mentioned. Bell/Murfreesboro Pk to Highway Patrol. I'm just saying!1/12/2021 12:55 AM122All across Murfreesboro Road from Una Antioch to LaVergne/Couchville and the following connecting corridors (i.e. Bell Road, Hamilton Church, Hobson, Pinhook, LaVergne Couchville, Mt. View Road1/11/2021 11:34 PM123Every street1/11/2021 10:49 PM124All the way to Donelson Pk1/11/2021 9:58 PM125I wish there were sidewalks along the length of Anderson Rd.1/11/2021 8:38 PM126Everywhere!!! Grew up in Michigan they were our lifesaving. Harley ever hearing of people getting hit by cars. Because we had sidewalks, not just on one side. So stupid here!!1/11/2021 8:34 PM127Murfreesboro Road and Hamilton Pike1/11/2021 8:32 PM128All along Murfreesboro Pike and Bell Road.1/11/2021 7:30 PM129Hamilton church and Anderson Rd1/11/2021 6:26 PM	115	All up and down Murfreesboro and Bell road.	1/12/2021 9:21 AM
118Hamilton church. Mount view.1/12/2021 7:29 AM119Muffreesboro rd. Nashvori village Hamilton church . Exsisting side walks are over grown and ynkept1/12/2021 6:50 AM120Very much so1/12/2021 1:48 AM121Both sides of all the intersections that were mentioned. Bell/Muffreesboro Pk to Highway Patrol. I'm just saying!1/12/2021 12:55 AM122All across Muffreesboro Road from Una Antioch to LaVergne/Couchville and the following connecting corridors (i.e. Bell Road, Hamilton Church, Hobson, Pinhook, LaVergne Couchville, Mt. View Road1/11/2021 10:49 PM123Every street1/11/2021 9:58 PM124All the way to Donelson Pk1/11/2021 9:58 PM125I wish there were sidewalks along the length of Anderson Rd.1/11/2021 8:38 PM126Everywhere!!! Grew up in Michigan they were our lifesaving. Harley ever hearing of people getting hit by cars. Because we had sidewalks, not just on one side. So stupid here!!1/11/2021 8:38 PM127Muffreesboro Road and Hamilton Pike1/11/2021 8:38 PM128All along Muffreesboro Pike and Bell Road.1/11/2021 7:30 PM129Hamilton church and Anderson Rd1/11/2021 7:30 PM	116	Down zelda street	1/12/2021 8:50 AM
119Murfreesboro rd. Nashvori village Hamilton church . Exsisting side walks are over grown and ynkept1/12/2021 6:50 AM120Very much so1/12/2021 1:48 AM121Both sides of all the intersections that were mentioned. Bell/Murfreesboro Pk to Highway Patrol. I'm just saying!1/12/2021 12:55 AM122All across Murfreesboro Road from Una Antioch to LaVergne/Couchville and the following connecting corridors (i.e. Bell Road, Hamilton Church, Hobson, Pinhook, LaVergne Couchville, Mt. View Road1/11/2021 11:34 PM123Every street1/11/2021 10:49 PM124All the way to Donelson Pk1/11/2021 9:58 PM125I wish there were sidewalks along the length of Anderson Rd.1/11/2021 8:38 PM126Everywhere!!! Grew up in Michigan they were our lifesaving. Harley ever hearing of people getting hit by cars. Because we had sidewalks, not just on one side. So stupid here!!1/11/2021 8:38 PM127Murfreesboro Road and Hamilton Pike1/11/2021 8:28 PM128All along Murfreesboro Pike and Bell Road.1/11/2021 7:30 PM129Hamilton church and Anderson Rd1/11/2021 6:26 PM	117	Anderson Road	1/12/2021 8:19 AM
ynkept120Very much so1/12/2021 1:48 AM121Both sides of all the intersections that were mentioned. Bell/Mufreesboro Pk to Highway Patrol. I'm just saying!1/12/2021 12:55 AM122All across Mufreesboro Road from Una Antioch to LaVergne/Couchville and the following connecting corridors (i.e. Bell Road, Hamilton Church, Hobson, Pinhook, LaVergne Couchville, Mt. View Road1/11/2021 11:34 PM123Every street1/11/2021 10:49 PM124All the way to Donelson Pk1/11/2021 9:58 PM125I wish there were sidewalks along the length of Anderson Rd.1/11/2021 8:38 PM126Everywhere!!! Grew up in Michigan they were our lifesaving. Harley ever hearing of people getting hit by cars. Because we had sidewalks, not just on one side. So stupid here!!1/11/2021 8:38 PM127Mufreesboro Road and Hamilton Pike1/11/2021 8:28 PM128All along Mufreesboro Pike and Bell Road.1/11/2021 6:26 PM129Hamilton church and Anderson Rd1/11/2021 6:26 PM	118	Hamilton church. Mount view.	1/12/2021 7:29 AM
121Both sides of all the intersections that were mentioned. Bell/Murfreesboro Pk to Highway Patrol. I'm just saying!1/12/2021 12:55 AM122All across Murfreesboro Road from Una Antioch to LaVergne/Couchville and the following connecting corridors (i.e. Bell Road, Hamilton Church, Hobson, Pinhook, LaVergne Couchville, Mt. View Road1/11/2021 11:34 PM123Every street1/11/2021 10:49 PM124All the way to Donelson Pk1/11/2021 9:58 PM125I wish there were sidewalks along the length of Anderson Rd.1/11/2021 8:38 PM126Everywhere!!! Grew up in Michigan they were our lifesaving. Harley ever hearing of people getting hit by cars. Because we had sidewalks, not just on one side. So stupid here!!1/11/2021 8:38 PM127Murfreesboro Road and Hamilton Pike1/11/2021 8:28 PM128All along Murfreesboro Pike and Bell Road.1/11/2021 7:30 PM129Hamilton church and Anderson Rd1/11/2021 6:26 PM	119		1/12/2021 6:50 AM
Patrol. I'm just saying!122All across Murfreesboro Road from Una Antioch to LaVergne/Couchville and the following connecting corridors (i.e. Bell Road, Hamilton Church, Hobson, Pinhook, LaVergne Couchville, Mt. View Road1/11/2021 11:34 PM123Every street1/11/2021 10:49 PM124All the way to Donelson Pk1/11/2021 9:58 PM125I wish there were sidewalks along the length of Anderson Rd.1/11/2021 8:38 PM126Everywhere!!! Grew up in Michigan they were our lifesaving. Harley ever hearing of people getting hit by cars. Because we had sidewalks, not just on one side. So stupid here!!1/11/2021 8:28 PM127Murfreesboro Road and Hamilton Pike1/11/2021 8:28 PM128All along Murfreesboro Pike and Bell Road.1/11/2021 7:30 PM129Hamilton church and Anderson Rd1/11/2021 6:26 PM	120	Very much so	1/12/2021 1:48 AM
connecting corridors (i.e. Bell Road, Hamilton Church, Hobson, Pinhook, LaVergne Couchville, Mt. View Road1/11/2021 10:49 PM123Every street1/11/2021 9:58 PM124All the way to Donelson Pk1/11/2021 9:58 PM125I wish there were sidewalks along the length of Anderson Rd.1/11/2021 8:38 PM126Everywhere!!! Grew up in Michigan they were our lifesaving. Harley ever hearing of people getting hit by cars. Because we had sidewalks, not just on one side. So stupid here!!1/11/2021 8:34 PM127Murfreesboro Road and Hamilton Pike1/11/2021 8:28 PM128All along Murfreesboro Pike and Bell Road.1/11/2021 7:30 PM129Hamilton church and Anderson Rd1/11/2021 6:26 PM	121		1/12/2021 12:55 AM
124All the way to Donelson Pk1/11/2021 9:58 PM125I wish there were sidewalks along the length of Anderson Rd.1/11/2021 8:38 PM126Everywhere!!! Grew up in Michigan they were our lifesaving. Harley ever hearing of people getting hit by cars. Because we had sidewalks, not just on one side. So stupid here!!1/11/2021 8:34 PM127Murfreesboro Road and Hamilton Pike1/11/2021 8:28 PM128All along Murfreesboro Pike and Bell Road.1/11/2021 7:30 PM129Hamilton church and Anderson Rd1/11/2021 6:26 PM	122	connecting corridors (i.e. Bell Road, Hamilton Church, Hobson, Pinhook, LaVergne Couchville,	1/11/2021 11:34 PM
125I wish there were sidewalks along the length of Anderson Rd.1/11/2021 8:38 PM126Everywhere!!! Grew up in Michigan they were our lifesaving. Harley ever hearing of people getting hit by cars. Because we had sidewalks, not just on one side. So stupid here!!1/11/2021 8:34 PM127Murfreesboro Road and Hamilton Pike1/11/2021 8:28 PM128All along Murfreesboro Pike and Bell Road.1/11/2021 7:30 PM129Hamilton church and Anderson Rd1/11/2021 6:26 PM	123	Every street	1/11/2021 10:49 PM
126Everywhere!!! Grew up in Michigan they were our lifesaving. Harley ever hearing of people getting hit by cars. Because we had sidewalks, not just on one side. So stupid here!!1/11/2021 8:34 PM127Murfreesboro Road and Hamilton Pike1/11/2021 8:28 PM128All along Murfreesboro Pike and Bell Road.1/11/2021 7:30 PM129Hamilton church and Anderson Rd1/11/2021 6:26 PM	124	All the way to Donelson Pk	1/11/2021 9:58 PM
getting hit by cars. Because we had sidewalks, not just on one side. So stupid here!!127Murfreesboro Road and Hamilton Pike1/11/2021 8:28 PM128All along Murfreesboro Pike and Bell Road.1/11/2021 7:30 PM129Hamilton church and Anderson Rd1/11/2021 6:26 PM	125	I wish there were sidewalks along the length of Anderson Rd.	1/11/2021 8:38 PM
128All along Murfreesboro Pike and Bell Road.1/11/2021 7:30 PM129Hamilton church and Anderson Rd1/11/2021 6:26 PM	126		1/11/2021 8:34 PM
129 Hamilton church and Anderson Rd 1/11/2021 6:26 PM	127	Murfreesboro Road and Hamilton Pike	1/11/2021 8:28 PM
	128	All along Murfreesboro Pike and Bell Road.	1/11/2021 7:30 PM
130 I personally feel there should be sidewalks and bike lanes wherever possible provided they are 1/11/2021 5:15 PM	129	Hamilton church and Anderson Rd	1/11/2021 6:26 PM
	130	I personally feel there should be sidewalks and bike lanes wherever possible provided they are	1/11/2021 5:15 PM

designed with user safety as a priority in areas where any motor vehicles are present.

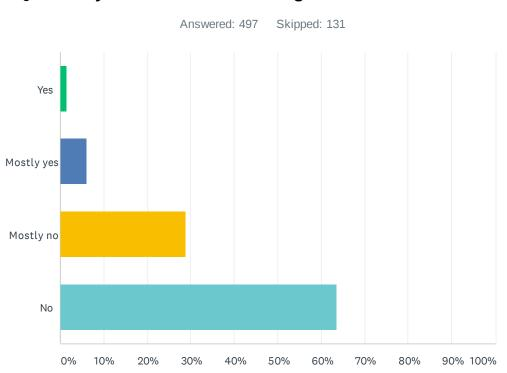
	designed with user safety as a priority in areas where any motor vehicles are present.	
131	Anderson Road from Smith Springs to Recreation area	1/11/2021 4:54 PM
132	Most streets.	1/11/2021 4:38 PM
133	Along the roads	1/11/2021 4:33 PM
134	I don't care.	1/11/2021 3:52 PM
135	On main streets	1/11/2021 3:34 PM
136	Sidewalks should be continuous along the major arteries, like Bell Rd and Murfreesboro Rd. Hamilton Church and Mt. View are experiencing heavy construction of homes and apartments, but those roads are still tiny two lane surfaces not appropriate for the quantity of people in the area.	1/11/2021 2:46 PM
137	Sidewalks exist along Murfreeesboro Road, however they are right up on the curb and I don't feel safe walking them.	1/11/2021 2:45 PM
138	Along Murfreesboro Pike. Give businesses an incentive to build sidewalks by not charging property taxes the year the business builds the sidewalk in front of their property.	1/11/2021 2:34 PM
139	Murfreesboro road, both sides	1/11/2021 1:56 PM
140	We need a complete sidewalk on Hamilton Church Road from Mountain View Road to Murfreesboro Road.	1/11/2021 1:49 PM
141	in residential areas	1/11/2021 1:46 PM
142	Yes	1/11/2021 1:43 PM
143	Residential areas. One area not mentioned that desperately needs sidewalks is Una-Antioch Pike.	1/11/2021 1:38 PM
144	yes, or upgrades	1/11/2021 1:33 PM
145	Hamilton church	1/11/2021 12:53 PM
146	All Zelida and Hamilton Church area and further down into district 33 to Mt. View and the whole stretch of Murf road.	1/11/2021 12:32 PM
147	Expenditures for sidewalks should be postponed until all education needs in our communities are met - teachers are underpaid, facilities are in poor condition/inadequate. Can the sidewalk initiative.	1/11/2021 12:24 PM
148	Continuous sidewalks along Murfreesboro Rd. That would allow easy access between bus stops, restaurants and grocery stores.	1/11/2021 11:47 AM
149	Hamilton Church	1/11/2021 11:33 AM
150	Nashville is DEFINITELY short on sidewalks. Major thoroughfares need sidewalks, preferably on both sides of the street. Although I don't walk, many people do and need the protection of a sidewalk.	1/11/2021 11:30 AM
151	Anderson road	1/11/2021 11:28 AM
152	Anderson road has heavy foot traffic and is not safe for pedestrians. Many people walking on street at night that are hard to see. Murfreesboro rd sidewalks should be connected	1/11/2021 11:12 AM
153	On the major cross streets in the area	1/11/2021 10:34 AM
154	Sidewalks along all roads in the area	1/11/2021 10:33 AM
155	Neighborhoods	1/11/2021 10:24 AM
156	Neighborhoods beyond Anderson	1/11/2021 10:17 AM
157	Bell Road, Hamilton Church Road	1/11/2021 9:48 AM
158	N/a	1/11/2021 9:13 AM
159	why are we spending money on sidewalks when are roads can't handle the traffic. Once that	1/11/2021 8:41 AM

	big apartment complex is rented on Mt View and Mufreesboro the traffic will be a nightmare.	
160	ON MT. VIEW RD. PEOPLE RIDE BIKES AND WALK ON THE ROAD THERE AND IT'S DANGEROUS!!	1/11/2021 8:31 AM
161	In the residential areas.	1/11/2021 8:25 AM
162	Worry about the police precinct before you install sidewalks in Antioch	1/11/2021 8:18 AM
163	Fully down each side.	1/11/2021 8:04 AM
164	N/A	1/11/2021 7:16 AM
165	not sure	1/11/2021 6:28 AM
166	All of the neighborhood roads leading to Murfreesboro, Bell. Murfreesboro Pike near Edge O Lake in particular needs a sidewalk and secure crossing area.	1/11/2021 5:50 AM
167	There should be sidewalks everywhere in Antioch!	1/11/2021 4:45 AM
168	In all areas of the outlined area.	1/11/2021 3:35 AM
169	No where	1/11/2021 1:25 AM
170	everywhere	1/11/2021 1:12 AM
171	Any where pedestrians traffic is found	1/10/2021 11:48 PM
172	Along Murfreesboro pike	1/10/2021 11:43 PM
173	A continuous pathway on any of the major corridors in the area. It is unfair & unsafe to install Bike and Walk ways that are not connected to END for no good reason.	1/10/2021 11:02 PM
174	Murfreesboro Pike, Bell Road, Anderson Road	1/10/2021 10:12 PM
175	N/A	1/10/2021 9:55 PM
176	In every neighborhood in Antioch. EVERY neighborhood.	1/10/2021 9:32 PM
177	Everywhere!!! Like literally!	1/10/2021 9:25 PM
178	Along Hamilton church	1/10/2021 9:18 PM
179	Everywhere in The Priest Lake area	1/10/2021 8:56 PM
180	Anderson, Towne Village, hamilton church, mt view	1/10/2021 8:45 PM
181	Murfreesboro Rd Bell Rd Hamilton Church Rd	1/10/2021 8:44 PM
182	Along Hamilton Church Road and Bell road	1/10/2021 8:29 PM
183	Anderson rd	1/10/2021 8:27 PM
184	In the residential areas off Mboro rd(Anderson Rd/Smith Springs	1/10/2021 8:15 PM
185	Anderson Road	1/10/2021 7:56 PM
186	All over!!	1/10/2021 7:52 PM
187	Anderson Road, Bell Road, Murfreesboro Pike, Hamilton Church Road, Nolensville Pike	1/10/2021 7:27 PM
188	All sections currently without side walls.	1/10/2021 7:13 PM
189	Need sidewalks on both sides of the street	1/10/2021 6:33 PM
190	Yes	1/10/2021 6:17 PM
191	Everywhere	1/10/2021 5:49 PM
192	All up & down the entire area.	1/10/2021 5:36 PM
193	All over the area	1/10/2021 5:24 PM
194	Hamilton Church Rd.	1/10/2021 5:20 PM
195	all around	1/10/2021 5:19 PM

196	The entire area.	1/10/2021 5:11 PM
197	Everywhere	1/10/2021 5:07 PM
198	Asheford crossing	1/10/2021 4:59 PM
199	Main streets & neighborhood	1/10/2021 4:45 PM
200	Along all street corridors	1/10/2021 4:36 PM
201	Throughout	1/10/2021 4:15 PM
202	All of Antioch	1/10/2021 3:36 PM
203	All of Nashboro Blvd & Bell rd	1/10/2021 2:24 PM
204	Everywhere. There should not be blocks wide gaps in the sidewalks	1/10/2021 1:55 PM
205	From Forrest View to Hamilton Church	1/10/2021 1:46 PM
206	As I've not walked the area I cannot speak to this. But good sidewalks should be available on both sides of Murfreesboro Pk.	1/10/2021 1:36 PM
207	Hamilton Church Rd	1/10/2021 1:29 PM
208	Down Hamilton Church and all down Murfreesboro. A lot of people walk to the store in these areas and need a safe way to get to the store and the drivers less afraid of hitting a pedestrian.	1/10/2021 1:26 PM
209	On streets leading to businesses, green spaces and apartment complexes. To be honest sidewalks should be on all streets where homes and businesses are located. Moving here and not seeing sidewalks is just odd.	1/10/2021 1:15 PM
210	All over!	1/10/2021 1:13 PM
211	All over	1/10/2021 1:03 PM
212	Much further down Murfreesboro Pike and Bell Rd than the intersection area.	1/10/2021 12:57 PM
213	Anderson Rd. Hamilton Church	1/10/2021 12:49 PM
214	Between Hamilton Crossings Townhomes and the Club of Hickory Hollow!	1/10/2021 12:41 PM
215	There should be sidewalks everywhere. I saw a blind man walking on the side of the road that didn't even have a bike lane by this area. He had maybe 6 inches between road line and grass.	1/10/2021 12:20 PM
216	All over if possible.	1/10/2021 12:04 PM
217	Murfreesboro rd	1/10/2021 12:01 PM
218	The entire area the sidewalk needs to be continuous. There are too many gaps.	1/10/2021 11:34 AM
219	Going down Bell Rd	1/10/2021 8:51 AM
220	100% of Murfreesboro Rd should have sidewalks, not just this small segment of the city	1/10/2021 2:12 AM
221	Not sure	1/10/2021 12:01 AM
222	Murfressboro Rd. has quite a bit of foot track especially near Hamilton Church.	1/9/2021 11:45 PM
223	Lining the street from the 1st study area to the next.	1/9/2021 10:34 PM
224	Everywhere	1/9/2021 9:54 PM
225	Everywhere	1/9/2021 9:28 PM
226	Leading from Murfreesboro Pike to Nolensville Rd	1/9/2021 8:53 PM
227	Outside of this area. BELL ROAD UNDER I-24. That intersection should be torn down and redone more urgently than the Bell/ Mboro Rd area.	1/9/2021 8:52 PM
228	On both sides of Murfreesboro Road	1/9/2021 7:58 PM
229	Bell road	1/9/2021 7:56 PM

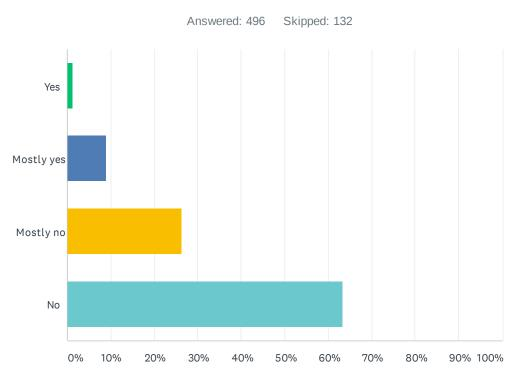
230	Everywhere.	1/9/2021 7:48 PM
231	Hamilton Church	1/9/2021 7:21 PM
232	Anderson Road Smith Springs	1/9/2021 7:19 PM
233	Everywhere	1/9/2021 6:08 PM
234	Hamilton Church Anderson Rd (connects to Bell)	1/9/2021 6:01 PM
235	Every where	1/9/2021 5:34 PM
236	Anderson Road	1/9/2021 4:23 PM
237	Mufressboro and bell road, Hamilton, moutainview	1/9/2021 3:34 PM
238	EVERYWHERE	1/9/2021 2:10 PM
239	Everywhere!	1/9/2021 1:50 PM
240	Bell Rd	1/9/2021 1:34 PM
241	Along Murfreesboro Pike, Bell Road & LaVergne Couch illegal Pike	1/9/2021 12:45 PM
242	So the way down M'Boro Pike	1/9/2021 11:34 AM
243	We need sidewalks on both sides of major streets. Sometimes you have to cross the street to get to the next section of sidewalks. Side streets need sidewalks too.	1/9/2021 11:04 AM
244	Along the entite street as well aa bike lane	1/9/2021 10:35 AM
245	Both sides of Mossdale Drive, Bell Road between Mossdale drive and the Shell Station on Smith Springs Road. Both sides of Anderson Road throughout.	1/9/2021 9:31 AM
246	On all streets	1/9/2021 8:32 AM
247	Midway between Forest Gentry and Bell Rd	1/9/2021 8:04 AM
248	Throughout	1/9/2021 7:50 AM
249	Everywhere, it is ridiculous to not have any sidewalks in and leading into the area. I sometimes pick people up who are walking in the grass	1/9/2021 7:21 AM
250	All along Murfreesboro Road, where the most traffic is	1/9/2021 6:47 AM
251	None	1/9/2021 6:32 AM
252	Hamilton church rd	1/9/2021 6:24 AM
253	Everywhere	1/9/2021 6:07 AM
254	Along Murfreesboro and Bell rd.	1/9/2021 1:56 AM
255	All the roads in the study area and the neighborhoods around it	1/9/2021 12:18 AM
256	Everywhere!	1/9/2021 12:15 AM
257		1/8/2021 11:16 PM
258	Spread into communities. It doesn't make sense to put in sidewalks on a main corridor if people can't safely walk to and from their homes.	1/8/2021 10:53 PM
259	Hamilton Church Rd specifically	1/8/2021 10:38 PM
260	Everywhere	1/8/2021 10:15 PM
261	At the intersection of Hamilton Church Rd and Murfreesboro Rd and beyond hopefully to Mt. View Rd	1/8/2021 10:00 PM
262	Down more of Rural Hill Rd., down Hamilton Church Rd (where the Methodist church is), in the neighborhoods	1/8/2021 9:31 PM
263	Completely on both sides of the study area.	1/8/2021 9:25 PM
264	All over- wherever they are able!	1/8/2021 9:18 PM

265	EVERYWHERE and they should connect to area neighborhoods. Would like to walk from home.	1/8/2021 9:10 PM
266	ALL	1/8/2021 8:50 PM
267	Around residential areas	1/8/2021 8:48 PM
268	Hamilton church area, bell rd area, Murfreesboro Rd area	1/8/2021 8:39 PM
269	Pin Hook Rd, Hamilton Church Rd, Hobson Pike, La Vergne-Couchville Pike, and Mt. View Rd.	1/8/2021 8:26 PM
270	Mt. View road	1/8/2021 8:01 PM
271	On all the major roads in the area but especially halmilton church	1/8/2021 7:35 PM
272	Hamilton church, mt. View road, Anderson road,	1/8/2021 6:55 PM
273	Murfreesboro Pike, Bell Road, Hamilton Church Road, and Anderson Road.	1/8/2021 6:54 PM
274	down Hamilton Church towards Zelida Avenue and back on the other side of Murfreesboro Road.	1/8/2021 6:32 PM
275	Along Murfreesboro and Bell Rd. They should connect all bus stops	1/8/2021 6:18 PM
276	Throughout.	1/8/2021 5:57 PM
277	Along all major roads and major connector roads	1/8/2021 5:39 PM
278	At the areas where there are no sidewalks.	1/8/2021 5:32 PM
279	I've never walked this area, but sidewalks are spotty across the city.	1/8/2021 5:31 PM
280	Main roads	1/8/2021 5:25 PM
281	Continuous sidewalks and not the chopped up ones we have only in front of new construction.	1/8/2021 5:22 PM
282	Everywhere	1/8/2021 5:22 PM
283	Past CVS heading towards Hamilton Church	1/8/2021 5:14 PM
284	All roads should have them and all connected. Also we have major need for Red lights at Townpark road and Murfreesboro Pike.	1/8/2021 5:14 PM
285	Do we want people walking on Bell Rd? Maybe sidewalks in a green space/park off of the road? There's a LOT of traffic on Murfreesboro and Bell.	1/8/2021 5:11 PM
286	Complete Nashboro Blvd	1/8/2021 5:11 PM
287	All roads	1/8/2021 5:05 PM
288	EVERYWHERE YOU CAN POSSIBLY PUT THEM!!!!	1/8/2021 5:04 PM
289	I live in Hamilton crossings. The side that go towards zelida. My family member walked from bus stop off of bell rd. And it was dangerous. He had to walk on grass. Cars drive too fast. He was in highschool at the time.	1/8/2021 5:02 PM
290	Every neighborhood	1/8/2021 4:58 PM



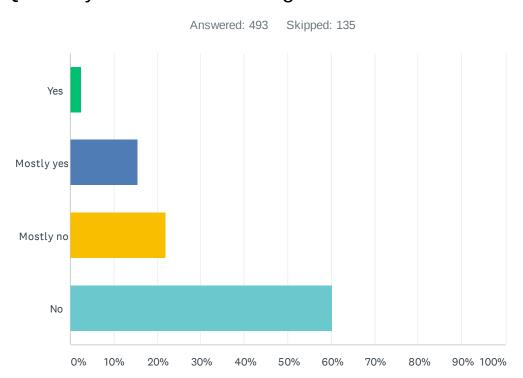
Q21 Do you feel safe crossing Murfreesboro Pike

ANSWER CHOICES	RESPONSES	
Yes	1.41% 7	
Mostly yes	6.04% 30	
Mostly no	28.97% 144	
No	63.58% 316	
TOTAL	497	



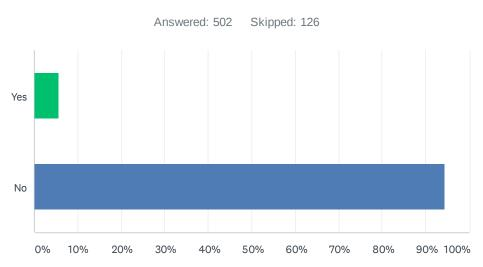
Q22 Do you feel safe crossing Bell Road?

ANSWER CHOICES	RESPONSES	
Yes	1.21%	6
Mostly yes	9.07% 4	,5
Mostly no	26.41% 13	1
No	63.31% 31	.4
TOTAL	49	6



023 Do	vou feel safe o	crossing Hamilton	Church Road?
Q20 D0	you icei suie e	siossing riamitor	Onuron Rouu.

ANSWER CHOICES	RESPONSES	
Yes	2.43%	12
Mostly yes	15.42%	76
Mostly no	21.91%	108
No	60.24%	297
TOTAL		493



Q24 Do you ever bike in the study area?

ANSWER CHOICES	RESPONSES	
Yes	5.58%	28
No	94.42%	474
TOTAL		502

Q25 What would encourage you to bike more?

Answered: 311 Skipped: 317

#	DESDONSES	DATE
#	RESPONSES	DATE
1	speed limit - Murfreesboro Rd is very busy street - Some drivers act like	4/30/2021 12:21 PM
2	See 18.	4/4/2021 10:05 AM
3	Sidewalks and bike lanes coo bed Not just one If both are not in place it's still unsafe	3/30/2021 7:41 AM
4	An actual safe space to bike. I love to bike but don't feel safe to do so on anything but a trail due to bike lanes being too close to motorized vehicles and extremely careless drivers	3/28/2021 4:33 PM
5	police presence	3/25/2021 3:30 PM
6	Sidewalks!	3/25/2021 3:08 PM
7	Bike ways with safety post	3/25/2021 2:47 PM
8	More lanes for bikes	3/24/2021 12:42 PM
9	nothing traffic in this area is too high and will get worse with all the new buildings going on.	3/24/2021 10:04 AM
10	Nothing hate to say it but somebody would be stupid riding the bike on a public road the way these drivers are today especially the ones with the limo tint on the front windows which is against the law but you cannot blame the police for not unfortunate they get rushed nails driving through their hand for just about anything nowadays	3/24/2021 12:00 AM
11	Just not safe. Maybe barriers between cars and bike lane	3/21/2021 9:52 PM
12	Sidewalks	3/17/2021 11:40 PM
13	bike lanes	3/2/2021 2:59 PM
14	Bike routes and or sidewalks	2/15/2021 9:49 AM
15	N/A	2/13/2021 9:56 PM
16	Lights, police, cameras, sidewalks	2/12/2021 1:07 PM
17	Bike lanes added	2/11/2021 8:49 AM
18	N/A	2/10/2021 10:16 PM
19	Bike paths are needed	2/10/2021 8:26 PM
20	Enjoying the option	2/9/2021 10:56 PM
21	I don't bike.	2/9/2021 10:20 PM
22	Nashville is not a safe place to bike, period. Encouraging it here is simply dangerous.	2/9/2021 10:07 PM
23	Nothing	2/9/2021 9:31 PM
24	If the area were safe, conducive for bike riding, and well-lit.	2/9/2021 8:47 PM
25	Nothing	2/9/2021 7:22 PM
26	Bike lanes, sidewalks, less trash in the area.	2/9/2021 5:21 PM
27	nothing	2/9/2021 5:20 PM
28	Bike paths	2/9/2021 3:34 PM
29	Bike lanes	2/9/2021 3:31 PM
30	someplace away from traffic. The bike lanes that are there are totally unsafe.	2/9/2021 3:03 PM

31	I will not bike in the area because of speeding motorists.	2/9/2021 2:43 PM
32	Nothing! Lack of police presence makes me avoid this area as much as possible especially with all of the street racing.	2/9/2021 2:38 PM
33	Same as previous	2/9/2021 2:32 PM
34	I am not interested in biking.	2/9/2021 2:04 PM
35	slower trafficbike lanes	2/9/2021 1:53 PM
36	Na	2/9/2021 1:13 PM
37	Sidewalks, lighting, security and safety infastructure.	2/3/2021 12:55 PM
38	Sidewalks	1/31/2021 11:49 AM
39	Bikeways on the street are unsafe. Let the few who ride bikes share wit pedestrians on wide sidewalks.	1/29/2021 4:19 PM
40	I wouldn't	1/29/2021 10:44 AM
41	Lose my car	1/28/2021 4:20 PM
42	more green space	1/24/2021 9:10 AM
43	Again more police presence	1/23/2021 8:52 PM
44	The bike lanes are nothing but the existing street and sometimes you and the car doesn't fit	1/23/2021 7:24 AM
45	Not physically able	1/22/2021 2:51 PM
46	More sidewalks and less traffic.	1/21/2021 7:24 PM
47	bike lanes marked	1/21/2021 3:42 PM
48	Nothing, bikes on that street would be dangerous due to lack of street lights and also amount of traffic in the area	1/21/2021 1:34 PM
49	get control on the Bell Road and Murfreesboro Road race track always speeders at hi rate	1/21/2021 12:43 PM
50	Bike lanes,,police patrol	1/20/2021 11:58 PM
51	Enforcing/restricting parking in bike lanes.	1/20/2021 8:34 PM
52	Nothing	1/20/2021 3:37 PM
53	protected bike lanes like by TSU in Nashville	1/20/2021 12:11 PM
54	I don't know	1/19/2021 10:34 PM
55	Bike lanes, signage	1/19/2021 10:06 PM
56	Greenways	1/19/2021 5:45 PM
57	Safety. Same as walking	1/19/2021 4:52 PM
58	The same things that would encourage me to walk more would encourage me to bike more in this area.	1/19/2021 1:52 PM
59	I occasionally bike to businesses between on M'Boro Pk between Bell and Edge-O-Lake. I wish there were more bike racks at businesses and that bike lanes were better marked.	1/19/2021 9:43 AM
60	better drivers in the area. lots of fast/racing cars and people driving erratically.	1/19/2021 8:19 AM
61	Bike lanes	1/19/2021 1:33 AM
62	Bike lanes, maybe	1/18/2021 9:28 PM
63	I do not feel safe biking in the same lane as a car. The drivers do not pay attention and a biker is often in the driver's blind spot. I would bike more if there was a separate sidewalk or trail solely for bikers.	1/18/2021 9:02 PM
64	Bike lanes	1/18/2021 7:44 PM

65	Safety	1/18/2021 5:16 PM
66	bike lane protected by curb	1/18/2021 4:49 PM
67	Right now I would only bike (and allow my children to bike) in a park with designated bike or trail areas.	1/18/2021 10:55 AM
68	Have a as bike	1/18/2021 10:00 AM
69	Trails or sidewalks	1/18/2021 9:38 AM
70	Less Homeless People, Safety, Attractiveness	1/17/2021 8:27 PM
71	Wider roads	1/17/2021 8:15 PM
72	Sidewalks	1/17/2021 7:40 PM
73	Wider bike lanes and slower traffic	1/17/2021 7:23 PM
74	Nothing. Too much traffic.	1/17/2021 5:40 PM
75	More police and change of the neighborhood demographics	1/17/2021 4:44 PM
76	Divided bike lanes	1/17/2021 2:58 AM
77	I don't own a bike	1/16/2021 11:03 PM
78	Bike lanes.	1/16/2021 4:51 PM
79	Safety, bike lanes	1/16/2021 2:05 PM
80	Don't bike at all I'm almost 70	1/15/2021 8:20 PM
81	Marked bike lanes	1/15/2021 7:49 PM
82	Bike lanes with some kind of barrier, especially on the busier roads.	1/15/2021 6:17 PM
83	Nothing	1/15/2021 4:31 PM
84	Bike lanes	1/15/2021 11:52 AM
85	Not something I would do	1/15/2021 11:08 AM
86	Can't bike	1/14/2021 7:11 PM
87	A well-marked bike lane	1/14/2021 5:11 PM
88	More policing, less speeders, designated areas	1/14/2021 2:33 PM
89	Much better bike lanes . Crossing Bell, Murfreesboro road at Hamilton Church is lethal.	1/14/2021 10:37 AM
90	Additional safety protocols in place and bike lanes	1/14/2021 10:00 AM
91	Owning a bike	1/14/2021 8:28 AM
92	Na	1/14/2021 4:40 AM
93	Dedicated paths	1/13/2021 8:49 PM
94	Bike route	1/13/2021 6:49 PM
95	Safer sidewalks, green spaces	1/13/2021 5:28 PM
96	Nothing	1/13/2021 1:53 PM
97	Bike route	1/13/2021 1:39 PM
98	Wider/safer bike lanes	1/13/2021 12:05 PM
99	Sidewalk / pedestrian crossings	1/13/2021 10:16 AM
100	Less traffic and aggressive driving, designated biking areas	1/13/2021 7:08 AM
101	Safer roads	1/12/2021 10:32 PM
102	Bike lanes, stores with bicycle lock ups	1/12/2021 9:53 PM

Number of the second			
Adequate, dedicated bike lanes, sidewalks, greenspace 1/12/2021 9:37 PM 106 Safety 1/12/2021 9:30 PM 107 Safety 1/12/2021 5:39 PM 108 More police on the road! That road is too busy for anyone to ide a bike on it! 1/12/2021 5:39 PM 109 Bike lanes or trail 1/12/2021 4:39 PM 1010 None 1/12/2021 4:31 PM 1111 a safe place to ride at 1/12/2021 4:31 PM 1112 Bike crossings 1/12/2021 2:41 PM 1114 a safe place to ride at 1/12/2021 4:41 PM 1112 Bike crossings 1/12/2021 1:42 PM 1114 I am awalker and probably would never bike. 1/12/2021 1:44 PM 1114 I am awalker and probably would never bike. 1/12/2021 1:24 SPM 1114 Police presence 1/12/2021 1:24 PM 1117 Police presence 1/12/2021 1:24 SPM 1118 I DONT BIKE 1/12/2021 1:24 PM 1122 Police presence 1/12/2021 1:24 PM 1121 I dny bike on greenways. 1/12/2021 1:22 AM places for families to ride bikes together	103	Green space with a bike trail.	1/12/2021 9:45 PM
106Safety1/12/2021 9:30 PM107Safety1/12/2021 5:39 PM108More police on the read! That read is too busy for anyone to ride a bike on it!1/12/2021 7:13 PM109Bike lanes or trail1/12/2021 7:13 PM101a safe place to ride at1/12/2021 3:18 PM111a safe place to ride at1/12/2021 3:18 PM1111Bike crossings1/12/2021 2:25 PM1113Nothing1/12/2021 2:14 PM11141 am a walker and probably would never bike.1/12/2021 1:47 PM1115Biking trail. Not one shared with traffic flow.1/12/2021 1:47 PM1116More Greenways1/12/2021 1:44 PM1117Police presence1/12/2021 1:42 PM1118I DONT BIKE1/12/2021 1:24 PM1129Safer reads1/12/2021 1:24 PM1120Safer roads1/12/2021 1:24 PM1121L only bike on greenways.1/12/2021 1:24 PM1120Safer roads1/12/2021 1:24 PM1121L only bike on greenways.1/12/2021 1:24 PM1122Signals1/12/2021 1:24 PM1122Signals1/12/2021 1:24 PM1224Notring1/12/2021 1:24 PM1225Nothing1/12/2021 1:24 PM1226Notring1/12/2021 1:24 PM1226Notring1/12/2021 1:24 PM1226Notring1/12/2021 1:24 PM1226Signals1/12/2021 1:24 PM1226Notring1/12/2021 1:24 PM1226Notring1/12/2021 1:25	104	Safer neighborhood, cleaner neighborhood, green spaces, less trafic, bike trails.	1/12/2021 9:38 PM
107Safety112/2021 6:59 PM108More police on the road! That road is too busy for anyone to ride a bike on it!112/2021 7:33 PM109Bike lanes or trail112/2021 7:33 PM110None112/2021 7:33 PM1111a safe place to ride at112/2021 7:33 PM1112Bike crossings112/2021 7:34 PM1112Bike crossings112/2021 7:43 PM112Bike crossings112/2021 2:24 PM1134Nothing112/2021 2:14 PM1144I am a walker and probably would never bike.112/2021 1:47 PM1155Biking trail. Not one shared with traffic flow.112/2021 1:42 PM1164Hore Greenways112/2021 1:24 PM1177Police presence112/2021 1:24 PM1178DOIT BIKE112/2021 1:24 PM1179Safer roads112/2021 1:24 PM1180Safer roads112/2021 1:24 PM1191Greenways.112/2021 1:24 PM1192I only like on greenways.112/2021 1:24 PM1204I only like on greenways.112/2021 1:24 PM1214I only like on greenways.112/2021 1:20 PM1224Signals112/2021 1:20 PM1234Nothing112/2021 1:20 PM1244Signals112/2021 1:20 PM1254Safety112/2021 1:20 PM1264More police presence112/2021 6:30 PM1274Lots of speeders and light runners in the area. In adequate bike lanes112/2021 6:30 PM1284Hake it a safe neighborhood<	105	Adequate, dedicated bike lanes, sidewalks, parks, greenspace	1/12/2021 9:37 PM
108 More police on the road That road is too busy for anyone to ride a bike on it! 1/12/2021 7:13 PM 109 Bike lanes or trail 1/12/2021 5:39 PM 110 None 1/12/2021 3:18 PM 111 a safe place to ride at 1/12/2021 3:18 PM 111 Bike crossings 1/12/2021 2:25 PM 112 Bike crossings 1/12/2021 2:24 PM 113 Nothing 1/12/2021 1:47 PM 114 I am a walker and probably would never bike. 1/12/2021 1:47 PM 115 Biking trail. Not one shared with traffic flow. 1/12/2021 1:24 PM 116 More Greenways 1/12/2021 1:24 PM 117 Police presence 1/12/2021 1:24 PM 118 I DONT BIKE 1/12/2021 1:24 PM 119 Safer roads 1/12/2021 1:24 PM 1120 piper shoulder on road with space to ride, would be nice if park areas (around Lake) had 1/12/2021 1:27 AM 1120 piper shoulder on orad with space to ride, would be nice if park areas (around Lake) had 1/12/2021 1:20 AM 1121 I only bike on greenways. 1/12/2021 1:20 AM 1122 Kafer ne	106	Safety	1/12/2021 9:30 PM
Bike lanes or trail1/12/2021 5:39 PM110None1/12/2021 4:13 PM1111a safe place to ride at1/12/2021 3:18 PM1112Bike crossings1/12/2021 2:25 PM1112Bike crossings1/12/2021 2:25 PM1113Nothing1/12/2021 2:21 PM1114I ara a walker and probably would never bike.1/12/2021 1:47 PM1115Biking trail. Not one shared with traffic flow.1/12/2021 1:47 PM1116More Greenways1/12/2021 1:47 PM1117Police presence1/12/2021 1:24 PM1118I DONT BIKE1/12/2021 1:24 PM1129Safer roads1/12/2021 1:24 PM1120proper shoulder on road with space to ride. would be nice if park areas (around Lake) had proper shoulder on road with space to ride. would be nice if park areas (around Lake) had proper shoulder on road with space to ride. would be nice if park areas (around Lake) had proper shoulder on road with space to ride. would be nice if park areas (around Lake) had proper shoulder on road with space to ride. would be nice if park areas (around Lake) had proper shoulder on road with space to ride. would be nice if park areas (around Lake) had proper shoulder on road with space to ride. would be nice if park areas (around Lake) had proper shoulder on road with space to ride. would be nice if park areas (around Lake) had proper shoulder on road with space to ride. would be nice if park areas (around Lake) had proper shoulder on road with space to ride. would be nice if park areas (around Lake) had proper shoulder on road with space to ride. would be nice if park areas (around Lake) had proper shoulder on road with space to ride. would be nice if park areas (around Lake) had	107	Safety	1/12/2021 8:59 PM
110None1/12/2021 4:13 PM1111a safe place to ride at1/12/2021 3:18 PM1112Bike crossings1/12/2021 2:25 PM1113Nothing1/12/2021 2:25 PM1114I am a waker and probably would never bike.1/12/2021 1:47 PM1115Biking trail. Not one shared with traffic flow.1/12/2021 1:47 PM1116More Greenways1/12/2021 1:45 PM1117Police presence1/12/2021 1:24 PM1118I DONT BIKE1/12/2021 1:24 PM1119Safer roads1/12/2021 1:24 PM1120I DONT BIKE1/12/2021 1:27 AM1121I only bike on greenways.1/12/2021 1:16 AM1122I ong regenways.1/12/2021 1:16 AM1123Nothing1/12/2021 1:22 AM1124Signals1/12/2021 1:02 AM1124Signals1/12/2021 1:02 AM1124Signals1/12/2021 1:02 AM1125safety1/12/2021 9:07 AM1126More greenways./bike lanes1/12/2021 9:07 AM1127I don't greenways./bike lanes1/12/2021 9:07 AM1126Signals1/12/2021 9:07 AM1127I don't greenenee1/12/2021 9:07 AM1128Signals1/12/2021 9:07 AM1129I did back in the greenee1/12/2021 9:07 AM1120I don't greenee1/12/2021 9:07 AM1126I don't greenee1/12/2021 9:07 AM1127I don't greenee1/12/2021 9:07 AM1128Signals1/12/2021 9:07 AM<	108	More police on the road! That road is too busy for anyone to ride a bike on it!	1/12/2021 7:13 PM
111a safe place to ride at1/12/2021 3: 8 PM112Bike crossings1/12/2021 2: 5 PM113Nothing1/12/2021 2: 4 PM114I am a walker and probably would never bike.1/12/2021 1: 47 PM115Biking trail. Not one shared with traffic flow.1/12/2021 1: 45 PM116More Greenways1/12/2021 1: 24 PM117Police presence1/12/2021 1: 24 PM118I DONT BIKE1/12/2021 1: 24 PM119Safer roads1/12/2021 1: 24 PM119Safer roads1/12/2021 1: 24 PM120proper shoulder on road with space to ride: would be nice if park areas (around Lake) had places for families to ride bikes together (Not dirt bikes) but in open safe area1/12/2021 1: 24 PM121I only bike on greenways.1/12/2021 1: 27 AM122More greenways/bike lanes1/12/2021 1: 20 AM123Nothing1/12/2021 9: 07 AM124Signals1/12/2021 9: 07 AM125safety1/12/2021 9: 07 AM126Signals1/12/2021 9: 07 AM127Lots of speeders and light runners in the area. In adequate bike lanes1/12/2021 9: 07 AM128Make it a safer neighborhood1/12/2021 1: 48 PM129I did back in the 90s but too many cars and not enough crossing lights for safety.1/12/2021 1: 48 PM131Bike trails1/12/2021 1: 48 PM1/12/2021 1: 48 PM132I don't own a bike. The area feels unsafe for this activity.1/11/2021 1: 49 PM133More bike protecton like throutes. Wheny	109	Bike lanes or trail	1/12/2021 5:39 PM
112Bike crossings1/12/2021 2:25 PM113Nothing1/12/2021 2:14 PM114I am a walker and probably would never bike.1/12/2021 1:47 PM115Biking trail. Not one shared with traffic flow.1/12/2021 1:45 PM116More Greenways1/12/2021 1:24 PM117Police presence1/12/2021 1:24 PM118I DONT BIKE1/12/2021 1:24 PM119Safer roads1/12/2021 1:27 AM120proper shoulder on road with space to ride, would be nice if park areas (around Lake) had places for families to ride bikes together (Not dirt bikes) but in open safe area1/12/2021 1:16 AM121I only bike on greenways.1/12/2021 0:20 AM122More greenways/bike lanes1/12/2021 0:20 AM123Signals1/12/2021 9:21 AM124Signals1/12/2021 0:20 AM125safety1/12/2021 0:20 AM126Lot of speeders and light runners in the area. In adequate bike lanes1/12/2021 7:29 AM127Lot of speeders and light runners in the area. In adequate bike lanes1/12/2021 7:29 AM128Make it a safer neighborhood1/12/2021 1:25 AM139Bike trails1/11/2021 1:34 PM1314Bike trails1/11/2021 1:34 PM1315I dont own a bike. The area feels unsafe for this activity.1/11/2021 1:34 PM1316I dont own a bike. The area feels unsafe for this activity.1/11/2021 1:34 PM1317Hore are too many reckless drivers in the area.1/11/2021 6:30 PM1318More bike protection	110	None	1/12/2021 4:13 PM
Nothing 11/12/021 2:14 PM 114 I am a walker and probably would never bike. 11/12/2021 1:47 PM 115 Biking trail. Not one shared with traffic flow. 11/12/2021 1:45 PM 116 More Greenways 11/12/2021 1:24 PM 117 Police presence 11/12/2021 1:24 PM 118 I DONT BIKE 11/12/2021 1:24 PM 119 Safer roads 11/12/2021 1:27 AM 120 proper shoulder on road with space to ride. would be nice if park areas (around Lake) had places for families to ride bikes together (Not dirt bikes) but in open safe area 11/12/2021 1:27 AM 121 I only bike on greenways. 11/12/2021 0:20 AM 122 More greenways/bike lanes 11/12/2021 0:20 AM 123 Nothing 11/12/2021 0:20 AM 124 Signals 11/12/2021 0:20 AM 125 safety 11/12/2021 0:20 AM 126 More police presence 11/12/2021 0:20 AM 127 Lots of speeders and light runners in the area. In adequate bike lanes 11/12/2021 0:20 AM 128 Make it a safer neighborhood 11/12/2021 0:20 AM 1310 Hidd back i	111	a safe place to ride at	1/12/2021 3:18 PM
144I am a walker and probably would never bike.1/12/2021 1:47 PM115Biking trail. Not one shared with traffic flow.1/12/2021 1:45 PM116More Greenways1/12/2021 1:24 PM117Police presence1/12/2021 1:2:48 PM118I DONT BIKE1/12/2021 1:2:48 PM119Safer roads1/12/2021 1:2:7 AM120proper shoulder on road with space to ride. would be nice if park areas (around Lake) had places for families to ride bikes together (Not dirt bikes) but in open safe area1/12/2021 1:1:6 AM121I only bike on greenways.1/12/2021 0:20 AM122More greenways/bike lanes1/12/2021 0:20 AM123Nothing1/12/2021 0:20 AM124Signals1/12/2021 0:20 AM125safety1/12/2021 0:20 AM126More police presence1/12/2021 0:20 AM127Lots of speeders and light runners in the area. In adequate bike lanes1/12/2021 0:20 AM128Make it a safer neighborhood1/12/2021 0:20 AM129I did back in the 90s but too many cars and not enough crossing lights for safety.1/12/2021 0:20 AM130Reduced speed limits Sidewalks More traffic lights Well lit streets1/11/2021 0:21 0:24 BM131Bike trails1/11/2021 0:20 AM132I dont own a bike. The area feels unsafe for this activity.1/11/2021 0:20 AM133More bike protection like they have downtown! Always looking out for the tourist. We shold1/11/2021 0:20 AM133Bike trails1/11/2021 0:20 AM134Were b	112	Bike crossings	1/12/2021 2:25 PM
Biking trail. Not one shared with traffic flow.1/12/2021 1:45 PM116More Greenways1/12/2021 1:24 PM117Police presence1/12/2021 1:24 PM118I DONT BIKE1/12/2021 1:27 AM119Safer roads1/12/2021 1:27 AM120proper shoulder on road with space to ride. would be nice if park areas (around Lake) had places for families to ride bikes together (Not dirt bikes) but in open safe area1/12/2021 1:27 AM121I only bike on greenways.1/12/2021 1:26 AM122More greenways.1/12/2021 0:20 AM123Nothing1/12/2021 9:21 AM124Signals1/12/2021 9:21 AM125safety1/12/2021 9:07 AM126More greenways/bike lanes1/12/2021 8:08 AM127Lots of speeders and light runners in the area. In adequate bike lanes1/12/2021 1:26 SO AM128Make it a safer neighborhood1/12/2021 1:26 SO AM129I did back in the 90s but too many cars and not enough crossing lights for safety.1/12/2021 1:26 AM130Reduced speed limits Sidewalks More traffic lights Well lit streets1/11/2021 1:34 PM131Bike trails1/11/2021 1:34 SPM133More police interent!!! Were they tax payers. It should not matter where you live period S1/11/2021 8:34 PM133Hort own a bike. The area feels unsafe for this activity.1/11/2021 8:34 PM133There are too many reckless drivers in the area.1/11/2021 8:34 PM134Vey large clear bike routes1/11/2021 7:30 PM135There are	113	Nothing	1/12/2021 2:14 PM
InitialMore GreenwaysJ/12/2021 1:04 PMII17Police presenceJ/12/2021 12:49 PMII18I DONT BIKEJ/12/2021 12:48 PMII19Safer roadsJ/12/2021 11:27 AMII20proper shoulder on road with space to ride. would be nice if park areas (around Lake) had places for families to ride bikes together (Not dirt bikes) but in open safe areaJ/12/2021 11:16 AMII21I only bike on greenways.J/12/2021 10:20 AMII22More greenways/bike lanesJ/12/2021 9:21 AMII23NothingJ/12/2021 9:07 AMII24SignalsJ/12/2021 9:07 AMII25safetyJ/12/2021 8:00 AMII26More police presenceJ/12/2021 9:07 AMII27Lots of speeders and light runners in the area. In adequate bike lanesJ/12/2021 9:07 AMII28Make it a safer neighborhoodJ/12/2021 9:07 AMII29I did back in the 90s but too many cars and not enough crossing lights for safety.J/12/2021 1:26 AMII30Reduced speed limits Sidewalks More traffic lights Well lit streetsJ/11/2021 1:34 PMII31Bike traitsJ/11/2021 1:34 PMII33More bike protection like they have downtown! Always looking out for the tourist. We should get the same treatment!!! We're they tax payers. It should not matter where you live periodJ/11/2021 7:30 PMII324I don't own a bike. The area feels unsafe for this activity.J/11/2021 7:30 PMII33More bike protection like they have downtown! Always looking out for the tourist. We should get the same treatment!!! We're they tax payers. It should not ma	114	I am a walker and probably would never bike.	1/12/2021 1:47 PM
117Police presence1/12/2021 12:49 PM118I DONT BIKE1/12/2021 12:48 PM119Safer roads1/12/2021 11:16 AM1200proper shoulder on road with space to ride. would be nice if park areas (around Lake) had places for families to ride bikes together (Not dirt bikes) but in open safe area1/12/2021 11:16 AM121I only bike on greenways.1/12/2021 10:20 AM122More greenways/bike lanes1/12/2021 9:21 AM123Nothing1/12/2021 9:21 AM124Signals1/12/2021 9:07 AM125safety1/12/2021 8:50 AM126More police presence1/12/2021 8:06 AM127Lots of speeders and light runners in the area. In adequate bike lanes1/12/2021 9:27 A9128Make it a safer neighborhood1/12/2021 1:48 AM129I did back in the 90s but too many cars and not enough crossing lights for safety.1/12/2021 1:25 AM130Reduced speed limits Sidewalks More traffic lights Well lit streets1/11/2021 1:34 PM131Bike trails1/11/2021 1:34 PM132I don't own a bike. The area feels unsafe for this activity.1/11/2021 8:38 PM133More bike protection like they have downtown! Always looking out for the tourist. We should get the same treatment!!! We're they tax payers. It should not matter where you live period get the same treatment!!! We're they tax payers. It should not matter where you live period get the same treatment!!! We're they tax payers. It should not matter where you live period get the same treatment!!! We're they tax payers. It should not matter where you live period get the same tre	115	Biking trail. Not one shared with traffic flow.	1/12/2021 1:45 PM
118I DONT BIKE1/12/2021 12:48 PM119Safer roads1/12/2021 11:27 AM120proper shoulder on road with space to ride. would be nice if park areas (around Lake) had <bbr></bbr> places for families to ride bikes together (Not diit bikes) but in open safe area1/12/2021 11:16 AM121I only bike on greenways.1/12/2021 10:20 AM122More greenways/bike lanes1/12/2021 9:21 AM123Nothing1/12/2021 9:07 AM124Signals1/12/2021 8:06 AM125safety1/12/2021 8:06 AM126More police presence1/12/2021 7:29 AM127Lots of speeders and light runners in the area. In adequate bike lanes1/12/2021 12:55 AM128Make it a safer neighborhood1/12/2021 12:55 AM129I did back in the 90s but too many cars and not enough crossing lights for safety.1/12/2021 12:55 AM130Reduced speed limits Sidewalks More traffic lights Well lit streets1/11/2021 11:34 PM131Bike trails1/11/2021 10:49 PM132I don't own a bike. The area feels unsafe for this activity.1/11/2021 10:49 PM133More bike protection like they have downtown! Always looking out for the tourist. We should get the same treatment!!! Were they tax payers. It should not matter where you live period Si1/11/2021 7:30 PM133There are too many reckless drivers in the area.1/11/2021 7:30 PM134Very large clear bike routes1/11/2021 7:30 PM135There are too many reckless drivers in the area.1/11/2021 7:30 PM136I don't own a bike.<	116	More Greenways	1/12/2021 1:04 PM
119Safer roads1/12/2021 11:27 AM120proper shoulder on road with space to ride. would be nice if park areas (around Lake) had places for families to ride bikes together (Not dit bikes) but in open safe area1/12/2021 11:16 AM121I only bike on greenways.1/12/2021 10:20 AM122More greenways/bike lanes1/12/2021 9:21 AM123Nothing1/12/2021 9:07 AM124Signals1/12/2021 8:08 AM125safety1/12/2021 8:08 AM126More police presence1/12/2021 7:29 AM127Lots of speeders and light runners in the area. In adequate bike lanes1/12/2021 1:48 AM128Make it a safer neighborhood1/12/2021 1:25 AM129I did back in the 90s but too many cars and not enough crossing lights for safety.1/12/2021 1:25 AM130Reduced speed limits Sidewalks More traffic lights Well lit streets1/11/2021 11:34 PM131Bike trails1/11/2021 11:34 PM133I don't own a bike. The area feels unsafe for this activity.1/11/2021 1:38 PM133Very large clear bike routes1/11/2021 7:46 PM134Very large clear bike routes1/11/2021 7:30 PM135There are too many reckless drivers in the area.1/11/2021 7:30 PM136I don't own a bike.1/11/2021 7:30 PM137Bicycle lanes, less litter1/11/2021 7:30 PM138giving myself a kick in my own ass1/11/2021 6:26 PM	117	Police presence	1/12/2021 12:49 PM
120proper shoulder on road with space to ride. would be nice if park areas (around Lake) had places for families to ride bikes together (Not dirt bikes) but in open safe area1/12/2021 11:16 AM121I only bike on greenways.1/12/2021 9:21 AM122More greenways/bike lanes1/12/2021 9:21 AM123Nothing1/12/2021 9:21 AM124Signals1/12/2021 9:07 AM125safety1/12/2021 8:50 AM126More police presence1/12/2021 7:29 AM127Lots of speeders and light runners in the area. In adequate bike lanes1/12/2021 6:50 AM128Make it a safer neighborhood1/12/2021 1:48 AM129I did back in the 90s but too many cars and not enough crossing lights for safety.1/12/2021 11:34 PM131Bike trails1/11/2021 10:49 PM132I don't own a bike. The area feels unsafe for this activity.1/11/2021 8:38 PM133More pike protection like they have downtown! Always looking out for the tourist. We should get the same treatment!!! We're they tax payers. It should not matter where you live preiod S1/11/2021 7:46 PM133I don't own a bike.1/11/2021 7:46 PM134Very large clear bike routes1/11/2021 7:30 PM135There are too many reckless drivers in the area.1/11/2021 7:30 PM136I don't own a bike.1/11/2021 7:30 PM137Bicycle lanes, less litter1/11/2021 6:26 PM138giving myself a kick in my own ass1/11/2021 5:15 PM	118	I DONT BIKE	1/12/2021 12:48 PM
places for families to ride bikes together (Not dirt bikes) but in open safe area121I only bike on greenways.122More greenways/bike lanes123Nothing124Signals125safety126More police presence127Lots of speeders and light runners in the area. In adequate bike lanes128Make it a safer neighborhood129I did back in the 90s but too many cars and not enough crossing lights for safety.130Reduced speed limits Sidewalks More traffic lights Well lit streets131Bike trails132I don't own a bike. The area feels unsafe for this activity.133More polecero bike protection like they have downtown! Always looking out for the tourist. We should get the same treatment!!! Were they tax payers. It should not matter where you live period134Very large clear bike routes135I don't own a bike.136I don't own a bike.137Bicycle lanes, less litter138giving myself a kick in my own ass	119	Safer roads	1/12/2021 11:27 AM
122More greenways/bike lanes1/12/2021 9:21 AM123Nothing1/12/2021 9:07 AM124Signals1/12/2021 8:50 AM125safety1/12/2021 8:08 AM126More police presence1/12/2021 7:29 AM127Lots of speeders and light runners in the area. In adequate bike lanes1/12/2021 1:48 AM128Make it a safer neighborhood1/12/2021 1:48 AM129I did back in the 90s but too many cars and not enough crossing lights for safety.1/12/2021 1:25 AM130Reduced speed limits Sidewalks More traffic lights Well lit streets1/11/2021 1:32 PM131Bike trails1/11/2021 10:49 PM132I don't own a bike. The area feels unsafe for this activity.1/11/2021 8:38 PM133More bike protection like they have downtown! Always looking out for the tourist. We should get the same treatment!!! We're they tax payers. It should not matter where you live period ©1/11/2021 7:46 PM134Very large clear bike routes1/11/2021 6:50 PM135There are too many reckless drivers in the area.1/11/2021 6:50 PM136I don't own a bike.1/11/2021 6:26 PM137Bicycle lanes, less litter1/11/2021 6:26 PM138giving myself a kick in my own ass1/11/2021 5:15 PM	120		1/12/2021 11:16 AM
123Nothing1/12/2021 9:07 AM124Signals1/12/2021 8:50 AM125safety1/12/2021 8:50 AM126More police presence1/12/2021 7:29 AM127Lots of speeders and light runners in the area. In adequate bike lanes1/12/2021 6:50 AM128Make it a safer neighborhood1/12/2021 1:48 AM129I did back in the 90s but too many cars and not enough crossing lights for safety.1/12/2021 12:55 AM130Reduced speed limits Sidewalks More traffic lights Well lit streets1/11/2021 12:55 AM131Bike trails1/11/2021 10:49 PM132I don't own a bike. The area feels unsafe for this activity.1/11/2021 8:38 PM133More bike protection like they have downtown! Always looking out for the tourist. We should get the same treatment!!! We're they tax payers. It should not matter where you live period \$1/11/2021 7:30 PM134Very large clear bike routes1/11/2021 6:50 PM135There are too many reckless drivers in the area.1/11/2021 6:50 PM136I don't own a bike.1/11/2021 6:26 PM137Bicycle lanes, less litter1/11/2021 6:26 PM138giving myself a kick in my own ass1/11/2021 5:15 PM	121	I only bike on greenways.	1/12/2021 10:20 AM
124Signals1/12/2021 8:50 AM125safety1/12/2021 8:50 AM126More police presence1/12/2021 7:29 AM127Lots of speeders and light runners in the area. In adequate bike lanes1/12/2021 1:26 AM128Make it a safer neighborhood1/12/2021 1:48 AM129I did back in the 90s but too many cars and not enough crossing lights for safety.1/12/2021 1:25 AM130Reduced speed limits Sidewalks More traffic lights Well lit streets1/11/2021 11:34 PM131Bike trails1/11/2021 10:49 PM132I don't own a bike. The area feels unsafe for this activity.1/11/2021 8:38 PM133More bike protection like they have downtown! Always looking out for the tourist. We should get the same treatment!!! We're they tax payers. It should not matter where you live period S1/11/2021 7:46 PM135There are too many reckless drivers in the area.1/11/2021 6:50 PM136I don't own a bike.1/11/2021 6:50 PM137Bicycle lanes, less litter1/11/2021 6:26 PM138giving myself a kick in my own ass1/11/2021 5:15 PM	122	More greenways/bike lanes	1/12/2021 9:21 AM
125safety1/12/2021 8:08 AM126More police presence1/12/2021 7:29 AM127Lots of speeders and light runners in the area. In adequate bike lanes1/12/2021 6:50 AM128Make it a safer neighborhood1/12/2021 1:48 AM129I did back in the 90s but too many cars and not enough crossing lights for safety.1/12/2021 12:55 AM130Reduced speed limits Sidewalks More traffic lights Well lit streets1/11/2021 11:34 PM131Bike trails1/11/2021 10:49 PM132I don't own a bike. The area feels unsafe for this activity.1/11/2021 8:38 PM133More bike protection like they have downtown! Always looking out for the tourist. We should get the same treatment!!! We're they tax payers. It should not matter where you live period S1/11/2021 7:46 PM135There are too many reckless drivers in the area.1/11/2021 6:50 PM136I don't own a bike.1/11/2021 6:50 PM137Bicycle lanes, less litter1/11/2021 6:26 PM138giving myself a kick in my own ass1/11/2021 5:15 PM	123	Nothing	1/12/2021 9:07 AM
126More police presence1/12/2021 7:29 AM127Lots of speeders and light runners in the area. In adequate bike lanes1/12/2021 6:50 AM128Make it a safer neighborhood1/12/2021 1:48 AM129I did back in the 90s but too many cars and not enough crossing lights for safety.1/12/2021 1:2:55 AM130Reduced speed limits Sidewalks More traffic lights Well lit streets1/11/2021 11:34 PM131Bike trails1/11/2021 10:49 PM132I don't own a bike. The area feels unsafe for this activity.1/11/2021 8:38 PM133More bike protection like they have downtown! Always looking out for the tourist. We should get the same treatment!!! We're they tax payers. It should not matter where you live period ©1/11/2021 7:46 PM135There are too many reckless drivers in the area.1/11/2021 7:30 PM136I don't own a bike.1/11/2021 6:50 PM137Bicycle lanes, less litter1/11/2021 6:26 PM138giving myself a kick in my own ass1/11/2021 5:15 PM	124	Signals	1/12/2021 8:50 AM
127Lots of speeders and light runners in the area. In adequate bike lanes1/12/2021 6:50 AM128Make it a safer neighborhood1/12/2021 1:48 AM129I did back in the 90s but too many cars and not enough crossing lights for safety.1/12/2021 12:55 AM130Reduced speed limits Sidewalks More traffic lights Well lit streets1/11/2021 11:34 PM131Bike trails1/11/2021 10:49 PM132I don't own a bike. The area feels unsafe for this activity.1/11/2021 8:38 PM133More bike protection like they have downtown! Always looking out for the tourist. We should get the same treatment!!! We're they tax payers. It should not matter where you live period (************************************	125	safety	1/12/2021 8:08 AM
128Make it a safer neighborhood1/12/2021 1:48 AM129I did back in the 90s but too many cars and not enough crossing lights for safety.1/12/2021 12:55 AM130Reduced speed limits Sidewalks More traffic lights Well lit streets1/11/2021 11:34 PM131Bike trails1/11/2021 10:49 PM132I don't own a bike. The area feels unsafe for this activity.1/11/2021 8:38 PM133More bike protection like they have downtown! Always looking out for the tourist. We should get the same treatment!!! We're they tax payers. It should not matter where you live period ③1/11/2021 7:46 PM134Very large clear bike routes1/11/2021 7:30 PM136I don't own a bike.1/11/2021 6:50 PM137Bicycle lanes, less litter1/11/2021 6:26 PM138giving myself a kick in my own ass1/11/2021 5:15 PM	126	More police presence	1/12/2021 7:29 AM
129I did back in the 90s but too many cars and not enough crossing lights for safety.1/12/2021 12:55 AM130Reduced speed limits Sidewalks More traffic lights Well lit streets1/11/2021 11:34 PM131Bike trails1/11/2021 10:49 PM132I don't own a bike. The area feels unsafe for this activity.1/11/2021 8:38 PM133More bike protection like they have downtown! Always looking out for the tourist. We should get the same treatment!!! We're they tax payers. It should not matter where you live period ③1/11/2021 8:34 PM134Very large clear bike routes1/11/2021 7:46 PM135There are too many reckless drivers in the area.1/11/2021 7:30 PM136I don't own a bike.1/11/2021 6:50 PM137Bicycle lanes, less litter1/11/2021 6:26 PM138giving myself a kick in my own ass1/11/2021 5:15 PM	127	Lots of speeders and light runners in the area. In adequate bike lanes	1/12/2021 6:50 AM
130Reduced speed limits Sidewalks More traffic lights Well lit streets1/11/2021 11:34 PM131Bike trails1/11/2021 10:49 PM132I don't own a bike. The area feels unsafe for this activity.1/11/2021 8:38 PM133More bike protection like they have downtown! Always looking out for the tourist. We should get the same treatment!!! We're they tax payers. It should not matter where you live period ③1/11/2021 8:34 PM134Very large clear bike routes1/11/2021 7:46 PM135There are too many reckless drivers in the area.1/11/2021 7:30 PM136I don't own a bike.1/11/2021 6:50 PM137Bicycle lanes, less litter1/11/2021 6:50 PM138giving myself a kick in my own ass1/11/2021 5:15 PM	128	Make it a safer neighborhood	1/12/2021 1:48 AM
131Bike trails1/11/2021 10:49 PM132I don't own a bike. The area feels unsafe for this activity.1/11/2021 8:38 PM133More bike protection like they have downtown! Always looking out for the tourist. We should get the same treatment!!! We're they tax payers. It should not matter where you live period S1/11/2021 8:34 PM134Very large clear bike routes1/11/2021 7:46 PM135There are too many reckless drivers in the area.1/11/2021 7:30 PM136I don't own a bike.1/11/2021 6:50 PM137Bicycle lanes, less litter1/11/2021 6:26 PM138giving myself a kick in my own ass1/11/2021 5:15 PM	129	I did back in the 90s but too many cars and not enough crossing lights for safety.	1/12/2021 12:55 AM
132I don't own a bike. The area feels unsafe for this activity.1/11/2021 8:38 PM133More bike protection like they have downtown! Always looking out for the tourist. We should get the same treatment!!! We're they tax payers. It should not matter where you live period ③1/11/2021 8:34 PM134Very large clear bike routes1/11/2021 7:46 PM135There are too many reckless drivers in the area.1/11/2021 7:30 PM136I don't own a bike.1/11/2021 6:50 PM137Bicycle lanes, less litter1/11/2021 6:26 PM138giving myself a kick in my own ass1/11/2021 5:15 PM	130	Reduced speed limits Sidewalks More traffic lights Well lit streets	1/11/2021 11:34 PM
133More bike protection like they have downtown! Always looking out for the tourist. We should get the same treatment!!! We're they tax payers. It should not matter where you live period ③1/11/2021 8:34 PM134Very large clear bike routes1/11/2021 7:46 PM135There are too many reckless drivers in the area.1/11/2021 7:30 PM136I don't own a bike.1/11/2021 6:50 PM137Bicycle lanes, less litter1/11/2021 6:26 PM138giving myself a kick in my own ass1/11/2021 5:15 PM	131	Bike trails	1/11/2021 10:49 PM
get the same treatment!!! We're they tax payers. It should not matter where you live period ③134Very large clear bike routes1/11/2021 7:46 PM135There are too many reckless drivers in the area.1/11/2021 7:30 PM136I don't own a bike.1/11/2021 6:50 PM137Bicycle lanes, less litter1/11/2021 6:26 PM138giving myself a kick in my own ass1/11/2021 5:15 PM	132	I don't own a bike. The area feels unsafe for this activity.	1/11/2021 8:38 PM
135There are too many reckless drivers in the area.1/11/2021 7:30 PM136I don't own a bike.1/11/2021 6:50 PM137Bicycle lanes, less litter1/11/2021 6:26 PM138giving myself a kick in my own ass1/11/2021 5:15 PM	133		1/11/2021 8:34 PM
136I don't own a bike.1/11/2021 6:50 PM137Bicycle lanes, less litter1/11/2021 6:26 PM138giving myself a kick in my own ass1/11/2021 5:15 PM	134	Very large clear bike routes	1/11/2021 7:46 PM
137Bicycle lanes, less litter1/11/2021 6:26 PM138giving myself a kick in my own ass1/11/2021 5:15 PM	135	There are too many reckless drivers in the area.	1/11/2021 7:30 PM
138 giving myself a kick in my own ass 1/11/2021 5:15 PM	136	I don't own a bike.	1/11/2021 6:50 PM
	137	Bicycle lanes, less litter	1/11/2021 6:26 PM
139 Nothing would 1/11/2021 4:54 PM	138	giving myself a kick in my own ass	1/11/2021 5:15 PM
	139	Nothing would	1/11/2021 4:54 PM

140	Safety and security	1/11/2021 4:47 PM
141	Less trash and broken glass to ride through. The amount of litter in this and surrounding areas is obscene.	1/11/2021 4:38 PM
142	Nothing. Why would you think we'd feel safe walking or riding a bike in Antioch? Are you crazy? People drive like bats out of hell. What makes you think a pedestrian or biker would actually survive in that area??	1/11/2021 3:52 PM
143	Nothing. Too much traffic and always a wreck on these roads. There's always a homeless person at the busy intersections. Some passed out or look very high.	1/11/2021 3:48 PM
144	Nothing	1/11/2021 3:34 PM
145	The drivers in this area can be reckless and unaware. Designated bike lanes or large sidewalks with separation from the road would help increase safety of riding.	1/11/2021 2:46 PM
146	I'm not sure how much could be done for that. I don't feel safe using the existing bike lanes around town as they are used by vehicles quite often both to drive and park in.	1/11/2021 2:45 PM
147	Bike lanes constructed off the road rather than bike lanes striped on the road. Striped bike lanes are too dangerous for bikers. We don't want to reduce vehicle speeds just so we can add striped bike lanes. Look at the Netherlands to see how to do bike lanes in suburban areas.	1/11/2021 2:34 PM
148	I'd have to buy a bicycle!	1/11/2021 1:49 PM
149	Bike lanes	1/11/2021 1:43 PM
150	bike paths, better signage	1/11/2021 1:33 PM
151	Owning a bike	1/11/2021 12:53 PM
152	Safety	1/11/2021 12:33 PM
153	Hamilton Church needs to be developed more and widened wut sidewalks. The intersection needs re-woking. I'd honestly love to see a second entrance and exit to Wal-Mart via Murfreesboro Road.	1/11/2021 12:32 PM
154	using bicycles on a busy road is poor judgement - a 200 lb bike/biker is no match vs a 3500 lb car - the two don't mix. I have bikes - we ride only on side roads, greenways, etc. can the bike riding initiative - it is a fantasy.	1/11/2021 12:24 PM
155	Me, 40 years ago.	1/11/2021 11:47 AM
156	Bike lanes that or lit, I have a bike but I just bike around my house.	1/11/2021 11:33 AM
157	Nothing. Not my thing.	1/11/2021 11:30 AM
158	Bike paths	1/11/2021 11:12 AM
159	Bikeways	1/11/2021 10:34 AM
160	more designated bike lanes	1/11/2021 10:33 AM
161	Nothing	1/11/2021 10:24 AM
162	Probably nothing	1/11/2021 10:17 AM
163	Biking lanes	1/11/2021 9:48 AM
164	N/a	1/11/2021 9:13 AM
165	I don't know how to ride a bike	1/11/2021 8:42 AM
166	no it caused more traffic and some cyclists don't adhere to the rules of the road.	1/11/2021 8:41 AM
167	I do not bike ride nor do I like bike riding in busy city areas/roads.	1/11/2021 8:37 AM
168	Less aggressive traffic	1/11/2021 8:25 AM
169	The road is treated as a raceway, people will pass you on the turning lane. If there was a way to control traffic flow. Very dangerous area	1/11/2021 8:21 AM
170	Police precinct and police presence	1/11/2021 8:18 AM

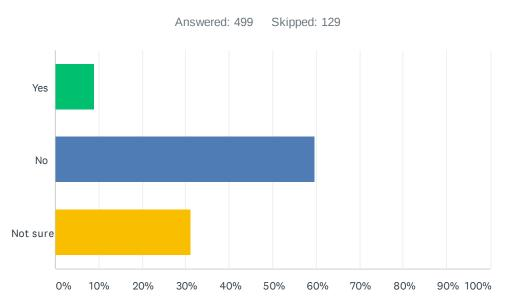
172nothing re: the area111/2021 7:50 AM173I wouldn't bike in this area because the drivers are the worst Ive seen in Nashville. I live on Smith Spings and see accidents nearly 3 times a month for the last 3 years.1/11/2021 7:38 AM174The COMPLETE AREA need Treffic calming, In the a bike, but that areas is WAY TO DNGEROUSE even for me to ride through.1/11/2021 6:28 AM175nothing1/11/2021 6:28 AM176Triffic calming and bike lanes. There are sections of these roads that are terrifying for pediestinars and bikes. If I verture out and find myself in one of those spots, it doesn't encourage me to go out again.1/11/2021 5:15 AM177Bike lane Lower spend Wider street1/11/2021 3:25 AM178Lower crime rate.1/11/2021 3:25 AM179Lower crime rate.1/11/2021 1:25 AM181safer1/11/2021 1:25 AM182If I had one.1/11/2021 1:25 AM183safer1/11/2021 1:25 AM184Better traffic control and contagious paths to travel long distances safely.1/11/2021 1:12 AM185I would enver bike in a commercial area.1/10/2021 1:12 PM186Nothing.1/10/2021 1:12 PM187Please address bad driving and speeding cars first.1/10/2021 9:25 PM188Bike lanes with safety barriers to protect riders from careless drivers, street racers, etc.1/10/2021 9:25 PM189Nothing1/10/2021 9:25 PM1/10/2021 9:25 PM189Nothing1/10/2021 9:25 PM1/10/2021 9:25 PM189Nothing1/10/2021 9:25 PM1/1			
173I wouldn't bike in this area because the drivers are the worst I ve seen in Nashville. I live on Smith Springs and see accleates nany's times a month for the last 3 years.1/1/1221 7:38 AM174The COMPLETE AREA need Triffic calming. I ride a bike, but that areas is WAY TO DNGEROUSE even for me to ride through.1/11/2021 6:28 AM175nothing1/11/2021 5:50 AM176Triffic calming and bikes. If I verture out and find myself in one of these spots. It doesn't encourage me to go out again.1/11/2021 5:15 AM177Bike lane Lower spend Wider street1/11/2021 5:15 AM178Again, drivers in Antioch drive with no regard to speed limits or anyone's safety.1/11/2021 1:25 AM179Lower crime rate.1/11/2021 1:25 AM179Lower crime rate.1/11/2021 1:26 AM179Lower crime rate.1/11/2021 1:26 AM171Bike lane Lower speed Wider street1/11/2021 1:26 AM178If I had one.1/11/2021 1:26 AM178Safer1/11/2021 1:26 AM179Lower crime rate.1/11/2021 1:26 AM171Bike lane switch are to leave if my car did not work.1/11/2021 1:26 AM178Bite traffic control and contagious paths to travel long distances safely.1/10/2021 1:12 AM178I don't bike1/10/2021 1:12 AM178Piease address bad driving and speeding cars first.1/10/2021 1:02 PM179Piease address bad driving and speeding cars first.1/10/2021 9:25 PM179Nothing1/10/2021 9:25 PM179Nebing that would encourage me to walk m	171	Nothing. People don't know how to drive.	1/11/2021 8:04 AM
Smith Springs and see accidents nearly 3 times a month for the last 3 years.174The COMPLETE AREA need Traffic calming. I ride a bike, but that areas is WAY TO Dispersive and the through.1/11/2021 7:16 AM175nothing1/11/2021 6:28 AM176Traffic calming and bike lanes. There are sections of these roads that are terrifying for encourage me to go out again.1/11/2021 5:50 AM177Bike lane Lower spend Wider street1/11/2021 5:51 AM178Again, drivers in Antioch drive with no regard to speed limits or anyone's safety,1/11/2021 4:54 AM179Lower orime rate.1/11/2021 1:25 AM1810safer1/11/2021 1:25 AM1812If I had one.1/11/2021 1:25 AM1818I don't bike1/10/2021 1:12 AM1820If I had one.1/10/2021 1:12 AM1830I don't bike1/10/2021 1:12 AM1841Better traffic control and contagious paths to travel long distances safely.1/10/2021 1:12 PM1842I leadene bike in a commercial area.1/10/2021 1:02 PM1843Bike lanes with safety barriers to protect riders from careless drivers, street racers, etc.1/10/2021 9:25 PM1844Nothing.1/10/2021 9:25 PM1845Same things that would encourage me to walk more. This area is run down and unpleasant.1/10/2021 9:25 PM1846Bike lanes with safety barriers to protect riders from careless drivers, street racers, etc.1/10/2021 9:25 PM1847Same things that would encourage me to walk more. This area is run down and unpleasant.1/10/2021 9:25 PM1848	172	nothing re: the area	1/11/2021 7:50 AM
DNCEEROUSE even for me to ride through. ¹ J1J2021 6.28 AM 175 nothing JJJ2021 6.28 AM 176 Traffic calming and bike lanes. There are sections of these roads that are terrifying for pedestrians and bikes. If I venture out and find myself in one of those spots, it doesn't encourage me to go out again. JJJ2021 5.15 AM 177 Bike lane Lower spond Wider street JJJ12021 5.15 AM 178 Again, drivers in Antioch drive with no regard to speed limits or anyone's safety. JJJ2021 1.25 AM 179 Lower crime rate. JJJ2021 1.12 AM 1810 I would only ride a bike in this area to leave if my car did not work. JJJ2021 1.12 AM 182 I f had one. JJJ2021 1.12 AM 183 I don't bike JJJ2021 1.12 PM 184 Better traffic control and contagious paths to travel long distances safely. JJJ2021 1.02 PM 184 I kould never bike in a commercial area. JJJ2021 1.02 PM 185 I would never bike in a commercial area. JJJ20221 9.2 PM 186 Bake lanes with safety barriers to protect riders from careless drivers, street racers, etc. JJJ20221 9.2 PM 187 Please address bad driving and speeding cars first. JJ102021 9.2 PM <	173		1/11/2021 7:38 AM
1746Traffic calming and bike lanes. There are sections of these roads that are terrifying for pedestrians and bikes. If I venture out and find myself in one of those spots, it doesn't encourage me to go out again.1/11/2021 5:50 AM1777Bike lane Lower spend Wider street1/11/2021 4:45 AM178Again, drivers in Antioch drive with no regard to speed limits or anyone's safety.1/11/2021 4:45 AM179Lower crime rate.1/11/2021 1:25 AM180I would only ride a bike in this area to leave if my car did not work.1/11/2021 1:25 AM181safer1/11/2021 1:24 AM182If I had one.1/10/2021 11:48 PM183I don't bike1/10/2021 1:43 PM184Better traffic control and contagious paths to travel long distances safely.1/10/2021 10:12 PM184Nothing.1/10/2021 10:12 PM185I would never bike in a commercial area.1/10/2021 10:12 PM186Nothing.1/10/2021 9:55 PM187Please address bad driving and speeding cars first.1/10/2021 9:25 PM188Bike lanes with safety barriers to protect riders from careless drivers, street racers, etc.1/10/2021 9:25 PM199Yes1/10/2021 9:25 PM1/10/2021 9:25 PM191Same things that would encourage me to walk more. This area is run down and unpleasant.1/10/2021 9:15 PM191Same things that would encourage me to walk more. This area is run down and unpleasant.1/10/2021 9:15 PM192Sidewalks. Otherwise it's street to ditch on most the roads.1/10/2021 8:27 PM193Designated bike	174		1/11/2021 7:16 AM
pedestrians and bikes. If 1 venture out and find myself in one of those spots, if doesn't into out age me to go out again. 177 Bike lane Lower spend Wider street 1/11/2021 5.15 AM 178 Again, drivers in Antioch drive with no regard to speed limits or anyone's safety, 1/11/2021 4.45 AM 179 Lower crime rate. 1/11/2021 3.35 AM 180 I would only ride a bike in this area to leave if my car did not work. 1/11/2021 1.25 AM 181 safer 1/11/2021 1.25 AM 182 If I had one. 1/10/2021 11:48 PM 183 I don't bike 1/10/2021 11:43 PM 184 Better traffic control and contagious paths to travel long distances safely. 1/10/2021 11:02 PM 185 I would never bike in a commercial area. 1/10/2021 9:55 PM 186 Nothing. 1/10/2021 9:55 PM 187 Please address bad driving and speeding cars first. 1/10/2021 9:32 PM 188 Bike lanes with safety barriers to protect riders from careless drivers, street racers, etc. 1/10/2021 9:32 PM 189 Yes 1/10/2021 9:15 PM 1/10/2021 9:15 PM 191 Same things that would encourage me to walk more. This area is run down and	175	nothing	1/11/2021 6:28 AM
178 Again, drivers in Antioch drive with no regard to speed limits or anyone's safety, 1/11/2021 4:45 AM 179 Lower crime rate. 1/11/2021 3:35 AM 180 I would only ride a bike in this area to leave if my car did not work. 1/11/2021 1:25 AM 181 safer 1/11/2021 1:25 AM 182 If I had one. 1/11/2021 1:12 AM 183 I don't bike 1/10/2021 1:143 PM 184 Better traffic control and contagious paths to travel long distances safely. 1/10/2021 1:12 PM 185 I would never bike in a commercial area. 1/10/2021 0:12 PM 186 Nothing. 1/10/2021 9:15 PM 187 Please address bad driving and speeding cars first. 1/10/2021 9:15 PM 188 Bike lanes with safety barriers to protect riders from careless drivers, street racers, etc. 1/10/2021 9:15 PM 189 Yes 1/10/2021 9:15 PM 1/10/2021 9:15 PM 191 Same things that would encourage me to walk more. This area is run down and unpleasant. 1/10/2021 9:12 PM 192 Sidewalks. Otherwise it's street to ditch on most the roads. 1/10/2021 9:12 PM 193 Designated bike traii 1/10/2021	176	pedestrians and bikes. If I venture out and find myself in one of those spots, it doesn't	1/11/2021 5:50 AM
Lower crime rate. 1/11/2021 3:35 AM 180 I would only ride a bike in this area to leave if my car did not work. 1/11/2021 1:25 AM 181 safer 1/11/2021 1:25 AM 182 If I had one. 1/11/2021 1:24 AM 182 I fold one. 1/10/2021 11:48 PM 183 I don't bike 1/10/2021 11:43 PM 184 Better traffic control and contagious paths to travel long distances safely. 1/10/2021 10:12 PM 185 I would never bike in a commercial area. 1/10/2021 10:12 PM 186 Nothing. 1/10/2021 9:55 PM 187 Please address bad driving and speeding cars first. 1/10/2021 9:32 PM 188 Bike lanes with safety barriers to protect riders from careless drivers, street racers, etc. 1/10/2021 9:32 PM 190 Nothing 1/10/2021 9:18 PM 191 Same things that would encourage me to walk more. This area is run down and unpleasant. 1/10/2021 9:18 PM 192 Sidewalks. Otherwise it's street to ditch on most the roads. 1/10/2021 8:45 PM 193 Designated bike Iane. 1/10/2021 8:25 PM 194 Nothing 1/10/2021 7:52 PM </td <td>177</td> <td>Bike lane Lower spend Wider street</td> <td>1/11/2021 5:15 AM</td>	177	Bike lane Lower spend Wider street	1/11/2021 5:15 AM
1 would only ride a bike in this area to leave if my car did not work.1/11/2021 1:25 AM181safer1/11/2021 1:12 AM182If I had one.1/10/2021 11:48 PM183I don't bike1/10/2021 11:43 PM184Better traffic control and contagious paths to travel long distances safely.1/10/2021 11:02 PM185I would never bike in a commercial area.1/10/2021 10:12 PM186Nothing.1/10/2021 0:12 PM187Please address bad driving and speeding cars first.1/10/2021 9:55 PM188Bike lanes with safety barriers to protect riders from careless drivers, street racers, etc.1/10/2021 9:32 PM190Nothing1/10/2021 9:25 PM191Same things that would encourage me to walk more. This area is run down and unpleasant.1/10/2021 9:15 PM192Sidewalks. Otherwise it's street to ditch on most the roads.1/10/2021 8:29 PM193Designated bike trail1/10/2021 8:29 PM194Nothing1/10/2021 8:29 PM195Less traffic1/10/2021 8:29 PM196A dedicated bike lane.1/10/2021 8:29 PM197No bikes! Only side walks.1/10/2021 8:29 PM198fi all of the drag racing vehicles were impounded. They do over 80 mph on Mufreesboro Pike1/10/2021 7:27 PM199Safer roads and a bike lane1/10/2021 7:27 PM199Safer roads and a bike lane1/10/2021 7:32 PM201Police cracking down on aggressive and weckless drivers1/10/2021 7:32 PM202Morthing1/10/2021 5:36 PM <td>178</td> <td>Again, drivers in Antioch drive with no regard to speed limits or anyone's safety,</td> <td>1/11/2021 4:45 AM</td>	178	Again, drivers in Antioch drive with no regard to speed limits or anyone's safety,	1/11/2021 4:45 AM
asfer1/11/2021 1:12 AM182If had one.1/10/2021 11:48 PM183I don't bike1/10/2021 11:43 PM184Better traffic control and contagious paths to travel long distances safely.1/10/2021 11:02 PM185I would never bike in a commercial area.1/10/2021 10:12 PM186Nothing.1/10/2021 9:55 PM187Please address bad driving and speeding cars first.1/10/2021 9:32 PM188Bike lanes with safety barriers to protect riders from careless drivers, street racers, etc.1/10/2021 9:32 PM190Nothing1/10/2021 9:13 PM191Same things that would encourage me to walk more. This area is run down and unpleasant.1/10/2021 9:15 PM192Sidewalks. Othenvise it's street to ditch on most the roads.1/10/2021 9:15 PM193Designated bike trail1/10/2021 8:29 PM194Nothing1/10/2021 8:29 PM195Less traffic1/10/2021 8:29 PM196A dedicated bike lane.1/10/2021 7:52 PM197No bikes! Only side walks.1/10/2021 7:52 PM198If all of the drag racing vehicles were impounded. They do over 80 mph on Murfreesboro Pike1/10/2021 7:27 PM199Safer roads and a bike lane1/10/2021 7:27 PM201Nothing1/10/2021 7:32 PM202Nothing1/10/2021 7:32 PM203Morting down on aggressive and wreckless drivers1/10/2021 7:32 PM204Police cracking down on aggressive and wreckless drivers1/10/2021 5:36 PM205Morting1/10/	179	Lower crime rate.	1/11/2021 3:35 AM
122If I had one.1/10/2021 11:48 PM123I don't bike1/10/2021 11:43 PM124Better traffic control and contagious paths to travel long distances safely.1/10/2021 11:43 PM125I would never bike in a commercial area.1/10/2021 10:12 PM126Nothing.1/10/2021 0:12 PM127Please address bad driving and speeding cars first.1/10/2021 9:25 PM128Bike lanes with safety barriers to protect riders from careless drivers, street racers, etc.1/10/2021 9:25 PM1290Nothing1/10/2021 9:25 PM1301Same things that would encourage me to walk more. This area is run down and unpleasant.1/10/2021 9:15 PM1302Sidewalks. Otherwise it's street to ditch on most the roads.1/10/2021 9:16 PM1304Nothing1/10/2021 8:29 PM1305Less traffic1/10/2021 8:29 PM1306A dedicated bike trail1/10/2021 8:29 PM1307No bikes! Only side walks.1/10/2021 8:29 PM1308Bif all of the drag racing vehicles were impounded. They do over 80 mph on Murfreesboro Pike all the time.1/10/2021 7:27 PM1309Safer roads and a bike lane1/10/2021 7:27 PM1301Police cracking down on aggressive and wreckless drivers1/10/2021 6:33 PM1302Police cracking down on aggressive and wreckless drivers1/10/2021 5:36 PM1304Nothing1/10/2021 5:36 PM1304Nothing1/10/2021 5:36 PM1304Nothing1/10/2021 5:36 PM1304Nothing1/10/2021 5:36 PM </td <td>180</td> <td>I would only ride a bike in this area to leave if my car did not work.</td> <td>1/11/2021 1:25 AM</td>	180	I would only ride a bike in this area to leave if my car did not work.	1/11/2021 1:25 AM
183I don't bike1/10/2021 11:43 PM184Better traffic control and contagious paths to travel long distances safely.1/10/2021 11:02 PM185I would never bike in a commercial area.1/10/2021 10:12 PM186Nothing.1/10/2021 10:12 PM187Please address bad driving and speeding cars first.1/10/2021 9:55 PM188Bike lanes with safety barriers to protect riders from careless drivers, street racers, etc.1/10/2021 9:32 PM189Yes1/10/2021 9:25 PM190Nothing1/10/2021 9:25 PM191Same things that would encourage me to walk more. This area is run down and unpleasant.1/10/2021 9:15 PM192Sidewalks. Otherwise it's street to ditch on most the roads.1/10/2021 8:45 PM193Designated bike trail1/10/2021 8:29 PM194Nothing1/10/2021 8:27 PM195Less traffic1/10/2021 7:56 PM196A dedicated bike lane.1/10/2021 7:56 PM197No bikes! Only side walks.1/10/2021 7:52 PM198If all of the drag racing vehicles were impounded. They do over 80 mph on Murfreesboro Pike1/10/2021 7:27 PM199Safer roads and a bike lane1/10/2021 7:32 PM200Nothing1/10/2021 7:32 PM201Police cracking down on aggressive and wreckless drivers1/10/2021 7:32 PM202More police presence.1/10/2021 7:32 PM203Nothing1/10/2021 5:36 PM204Moting1/10/2021 5:36 PM205Morting1/10/2021 5:36 PM	181	safer	1/11/2021 1:12 AM
184Better traffic control and contagious paths to travel long distances safely.1/10/2021 11:02 PM185I would never bike in a commercial area.1/10/2021 10:12 PM186Nothing.1/10/2021 10:12 PM187Please address bad driving and speeding cars first.1/10/2021 9:55 PM188Bike lanes with safety barriers to protect riders from careless drivers, street racers, etc.1/10/2021 9:22 PM189Yes1/10/2021 9:25 PM190Nothing1/10/2021 9:25 PM191Same things that would encourage me to walk more. This area is run down and unpleasant.1/10/2021 9:15 PM192Sidewalks. Otherwise it's street to ditch on most the roads.1/10/2021 8:29 PM193Designated bike trail1/10/2021 8:29 PM194Nothing1/10/2021 8:29 PM195Less traffic1/10/2021 8:27 PM196A dedicated bike lane.1/10/2021 7:56 PM197No bikes! Only side walks.1/10/2021 7:52 PM198If all of the drag racing vehicles were impounded. They do over 80 mph on Murfreesboro Pike all the time.1/10/2021 7:27 PM199Safer roads and a bike lane1/10/2021 7:32 PM201Police cracking down on aggressive and wreckless drivers1/10/2021 7:32 PM202More police presence.1/10/2021 7:32 PM203Nothing1/10/2021 5:34 PM204Nothing1/10/2021 5:34 PM205Nothing1/10/2021 5:24 PM206Nothing1/10/2021 5:24 PM207Nothing1/10/2021 5:24	182	If I had one.	1/10/2021 11:48 PM
185I would never bike in a commercial area.1/10/2021 10:12 PM186Nothing.1/10/2021 10:12 PM187Please address bad driving and speeding cars first.1/10/2021 9:55 PM188Bike lanes with safety barriers to protect riders from careless drivers, street racers, etc.1/10/2021 9:25 PM189Yes1/10/2021 9:25 PM190Nothing1/10/2021 9:18 PM191Same things that would encourage me to walk more. This area is run down and unpleasant.1/10/2021 9:15 PM192Sidewalks. Otherwise it's street to ditch on most the roads.1/10/2021 8:45 PM193Designated bike trail1/10/2021 8:27 PM194Nothing1/10/2021 8:27 PM195Less traffic1/10/2021 7:56 PM196A dedicated bike lane.1/10/2021 7:56 PM197No bikes! Only side walks.1/10/2021 7:56 PM198If all of the drag racing vehicles were impounded. They do over 80 mph on Murfreesboro Pike1/10/2021 7:27 PM199Safer roads and a bike lane1/10/2021 7:32 PM201Police cracking down on aggressive and wreckless drivers1/10/2021 7:32 PM202More police presence.1/10/2021 7:32 PM203Nothing1/10/2021 5:34 PM204Nothing1/10/2021 5:34 PM205Kothing1/10/2021 5:34 PM206Nothing1/10/2021 5:34 PM207Nothing1/10/2021 5:24 PM208Nothing1/10/2021 5:24 PM209Nothing1/10/2021 5:24 PM201<	183	I don't bike	1/10/2021 11:43 PM
186Nothing.1/10/2021 10:12 PM187Please address bad driving and speeding cars first.1/10/2021 9:55 PM188Bike lanes with safety barriers to protect riders from careless drivers, street racers, etc.1/10/2021 9:25 PM189Yes1/10/2021 9:25 PM190Nothing1/10/2021 9:25 PM191Same things that would encourage me to walk more. This area is run down and unpleasant.1/10/2021 9:15 PM192Sidewalks. Otherwise it's street to ditch on most the roads.1/10/2021 8:29 PM193Designated bike trail1/10/2021 8:27 PM194Nothing1/10/2021 8:27 PM195Less traffic1/10/2021 8:15 PM196A dedicated bike lane.1/10/2021 7:26 PM197No bikes! Only side walks.1/10/2021 7:26 PM198If all of the drag racing vehicles were impounded. They do over 80 mph on Murfreesboro Pike1/10/2021 7:27 PM199Safer roads and a bike lane1/10/2021 7:27 PM201Police cracking down on aggressive and wreckless drivers1/10/2021 7:27 PM202More police presence.1/10/2021 7:27 PM203Nothing1/10/2021 5:34 PM204Nothing1/10/2021 5:24 PM205Nothing1/10/2021 5:24 PM206Nothing1/10/2021 5:24 PM	184	Better traffic control and contagious paths to travel long distances safely.	1/10/2021 11:02 PM
187Please address bad driving and speeding cars first.1/10/2021 9:55 PM188Bike lanes with safety barriers to protect riders from careless drivers, street racers, etc.1/10/2021 9:32 PM189Yes1/10/2021 9:25 PM190Nothing1/10/2021 9:35 PM191Same things that would encourage me to walk more. This area is run down and unpleasant.1/10/2021 9:15 PM192Sidewalks. Otherwise it's street to ditch on most the roads.1/10/2021 8:29 PM193Designated bike trail1/10/2021 8:29 PM194Nothing1/10/2021 8:29 PM195Less traffic1/10/2021 8:27 PM196A dedicated bike lane.1/10/2021 7:56 PM197No bikes! Only side walks.1/10/2021 7:56 PM198If all of the drag racing vehicles were impounded. They do over 80 mph on Murfreesboro Pike1/10/2021 7:27 PM199Safer roads and a bike lane1/10/2021 7:27 PM200Nothing1/10/2021 6:33 PM201Police cracking down on aggressive and wreckless drivers1/10/2021 5:36 PM202More police presence.1/10/2021 5:36 PM203Nothing1/10/2021 5:36 PM204Nothing1/10/2021 5:20 PM	185	I would never bike in a commercial area.	1/10/2021 10:12 PM
188Bike lanes with safety barriers to protect riders from careless drivers, street racers, etc.1/10/2021 9:32 PM189Yes1/10/2021 9:25 PM190Nothing1/10/2021 9:18 PM191Same things that would encourage me to walk more. This area is run down and unpleasant.1/10/2021 9:15 PM192Sidewalks. Otherwise it's street to ditch on most the roads.1/10/2021 8:29 PM193Designated bike trail1/10/2021 8:29 PM194Nothing1/10/2021 8:27 PM195Less traffic1/10/2021 8:15 PM196A dedicated bike lane.1/10/2021 7:56 PM197No bikes! Only side walks.1/10/2021 7:52 PM198If all of the drag racing vehicles were impounded. They do over 80 mph on Murfreesboro Pike all the time.1/10/2021 7:27 PM199Safer roads and a bike lane1/10/2021 6:33 PM200Nothing1/10/2021 5:36 PM201Police cracking down on aggressive and wreckless drivers1/10/2021 5:36 PM202More police presence.1/10/2021 5:36 PM203Nothing1/10/2021 5:36 PM204Mothing1/10/2021 5:36 PM205Mothing1/10/2021 5:36 PM	186	Nothing.	1/10/2021 10:12 PM
189Yes1/10/2021 9:25 PM190Nothing1/10/2021 9:18 PM191Same things that would encourage me to walk more. This area is run down and unpleasant.1/10/2021 9:15 PM192Sidewalks. Otherwise it's street to ditch on most the roads.1/10/2021 8:45 PM193Designated bike trail1/10/2021 8:27 PM194Nothing1/10/2021 8:27 PM195Less traffic1/10/2021 8:15 PM196A dedicated bike lane.1/10/2021 8:15 PM197No bikes! Only side walks.1/10/2021 7:56 PM198If all of the drag racing vehicles were impounded. They do over 80 mph on Murfreesboro Pike all the time.1/10/2021 7:27 PM199Safer roads and a bike lane1/10/2021 7:27 PM200Nothing1/10/2021 6:33 PM201Police cracking down on aggressive and wreckless drivers1/10/2021 5:36 PM202More police presence.1/10/2021 5:36 PM203Nothing1/10/2021 5:24 PM204Nothing1/10/2021 5:24 PM	187	Please address bad driving and speeding cars first.	1/10/2021 9:55 PM
190Nothing1/10/2021 9:18 PM191Same things that would encourage me to walk more. This area is run down and unpleasant.1/10/2021 9:15 PM192Sidewalks. Otherwise it's street to ditch on most the roads.1/10/2021 8:45 PM193Designated bike trail1/10/2021 8:29 PM194Nothing1/10/2021 8:27 PM195Less traffic1/10/2021 8:27 PM196A dedicated bike lane.1/10/2021 7:56 PM197No bikes! Only side walks.1/10/2021 7:52 PM198If all of the drag racing vehicles were impounded. They do over 80 mph on Murfreesboro Pike all the time.1/10/2021 7:27 PM199Safer roads and a bike lane1/10/2021 7:27 PM200Nothing1/10/2021 5:30 PM201Police cracking down on aggressive and wreckless drivers1/10/2021 5:30 PM203Nothing1/10/2021 5:24 PM204Nothing1/10/2021 5:24 PM	188	Bike lanes with safety barriers to protect riders from careless drivers, street racers, etc.	1/10/2021 9:32 PM
191Same things that would encourage me to walk more. This area is run down and unpleasant.1/10/2021 9:15 PM192Sidewalks. Otherwise it's street to ditch on most the roads.1/10/2021 8:45 PM193Designated bike trail1/10/2021 8:29 PM194Nothing1/10/2021 8:27 PM195Less traffic1/10/2021 8:15 PM196A dedicated bike lane.1/10/2021 7:56 PM197No bikes! Only side walks.1/10/2021 7:52 PM198If all of the drag racing vehicles were impounded. They do over 80 mph on Murfreesboro Pike all the time.1/10/2021 7:27 PM199Safer roads and a bike lane1/10/2021 7:27 PM200Nothing1/10/2021 5:30 PM201Police cracking down on aggressive and wreckless drivers1/10/2021 5:49 PM202More police presence.1/10/2021 5:24 PM203Nothing1/10/2021 5:24 PM204Nothing1/10/2021 5:20 PM	189	Yes	1/10/2021 9:25 PM
192Sidewalks. Otherwise it's street to ditch on most the roads.1/10/201 8:45 PM193Designated bike trail1/10/201 8:29 PM194Nothing1/10/201 8:27 PM195Less traffic1/10/201 8:15 PM196A dedicated bike lane.1/10/201 7:56 PM197No bikes! Only side walks.1/10/201 7:52 PM198If all of the drag racing vehicles were impounded. They do over 80 mph on Murfreesboro Pike all the time.1/10/201 7:27 PM199Safer roads and a bike lane1/10/201 7:13 PM200Nothing1/10/201 6:33 PM201Police cracking down on aggressive and wreckless drivers1/10/201 5:49 PM202More police presence.1/10/201 5:36 PM203Nothing1/10/201 5:32 PM204Nothing1/10/201 5:24 PM	190	Nothing	1/10/2021 9:18 PM
193Designated bike trail1/10/2021 8:29 PM194Nothing1/10/2021 8:27 PM195Less traffic1/10/2021 8:15 PM196A dedicated bike lane.1/10/2021 7:56 PM197No bikes! Only side walks.1/10/2021 7:52 PM198If all of the drag racing vehicles were impounded. They do over 80 mph on Murfreesboro Pike all the time.1/10/2021 7:27 PM199Safer roads and a bike lane1/10/2021 7:13 PM200Nothing1/10/2021 6:33 PM201Police cracking down on aggressive and wreckless drivers1/10/2021 5:49 PM202More police presence.1/10/2021 5:36 PM203Nothing1/10/2021 5:24 PM204Nothing1/10/2021 5:20 PM	191	Same things that would encourage me to walk more. This area is run down and unpleasant.	1/10/2021 9:15 PM
194Nothing1/10/2021 8:27 PM195Less traffic1/10/2021 8:15 PM196A dedicated bike lane.1/10/2021 7:56 PM197No bikes! Only side walks.1/10/2021 7:52 PM198If all of the drag racing vehicles were impounded. They do over 80 mph on Murfreesboro Pike all the time.1/10/2021 7:27 PM199Safer roads and a bike lane1/10/2021 7:13 PM200Nothing1/10/2021 6:33 PM201Police cracking down on aggressive and wreckless drivers1/10/2021 5:49 PM202More police presence.1/10/2021 5:36 PM203Nothing1/10/2021 5:24 PM204Nothing1/10/2021 5:20 PM	192	Sidewalks. Otherwise it's street to ditch on most the roads.	1/10/2021 8:45 PM
195Less traffic1/10/2021 8:15 PM196A dedicated bike lane.1/10/2021 7:56 PM197No bikes! Only side walks.1/10/2021 7:52 PM198If all of the drag racing vehicles were impounded. They do over 80 mph on Murfreesboro Pike all the time.1/10/2021 7:27 PM199Safer roads and a bike lane1/10/2021 7:13 PM200Nothing1/10/2021 6:33 PM201Police cracking down on aggressive and wreckless drivers1/10/2021 5:49 PM202More police presence.1/10/2021 5:36 PM203Nothing1/10/2021 5:24 PM204Nothing1/10/2021 5:24 PM	193	Designated bike trail	1/10/2021 8:29 PM
196A dedicated bike lane.1/10/2021 7:56 PM197No bikes! Only side walks.1/10/2021 7:52 PM198If all of the drag racing vehicles were impounded. They do over 80 mph on Murfreesboro Pike all the time.1/10/2021 7:27 PM199Safer roads and a bike lane1/10/2021 7:13 PM200Nothing1/10/2021 6:33 PM201Police cracking down on aggressive and wreckless drivers1/10/2021 5:49 PM202More police presence.1/10/2021 5:36 PM203Nothing1/10/2021 5:24 PM204Nothing1/10/2021 5:20 PM	194	Nothing	1/10/2021 8:27 PM
197No bikes! Only side walks.1/10/2021 7:52 PM198If all of the drag racing vehicles were impounded. They do over 80 mph on Murfreesboro Pike all the time.1/10/2021 7:27 PM199Safer roads and a bike lane1/10/2021 7:13 PM200Nothing1/10/2021 6:33 PM201Police cracking down on aggressive and wreckless drivers1/10/2021 5:49 PM202More police presence.1/10/2021 5:36 PM203Nothing1/10/2021 5:24 PM204Nothing1/10/2021 5:20 PM	195	Less traffic	1/10/2021 8:15 PM
198If all of the drag racing vehicles were impounded. They do over 80 mph on Murfreesboro Pike all the time.1/10/2021 7:27 PM199Safer roads and a bike lane1/10/2021 7:13 PM200Nothing1/10/2021 6:33 PM201Police cracking down on aggressive and wreckless drivers1/10/2021 5:49 PM202More police presence.1/10/2021 5:36 PM203Nothing1/10/2021 5:24 PM204Nothing1/10/2021 5:20 PM	196	A dedicated bike lane.	1/10/2021 7:56 PM
all the time.1/10/2021 7:13 PM199Safer roads and a bike lane1/10/2021 7:13 PM200Nothing1/10/2021 6:33 PM201Police cracking down on aggressive and wreckless drivers1/10/2021 5:49 PM202More police presence.1/10/2021 5:36 PM203Nothing1/10/2021 5:24 PM204Nothing1/10/2021 5:20 PM	197	No bikes! Only side walks.	1/10/2021 7:52 PM
200Nothing1/10/2021 6:33 PM201Police cracking down on aggressive and wreckless drivers1/10/2021 5:49 PM202More police presence.1/10/2021 5:36 PM203Nothing1/10/2021 5:24 PM204Nothing1/10/2021 5:20 PM	198		1/10/2021 7:27 PM
201Police cracking down on aggressive and wreckless drivers1/10/2021 5:49 PM202More police presence.1/10/2021 5:36 PM203Nothing1/10/2021 5:24 PM204Nothing1/10/2021 5:20 PM	199	Safer roads and a bike lane	1/10/2021 7:13 PM
202 More police presence. 1/10/2021 5:36 PM 203 Nothing 1/10/2021 5:24 PM 204 Nothing 1/10/2021 5:20 PM	200	Nothing	1/10/2021 6:33 PM
203 Nothing 1/10/2021 5:24 PM 204 Nothing 1/10/2021 5:20 PM	201	Police cracking down on aggressive and wreckless drivers	1/10/2021 5:49 PM
204 Nothing 1/10/2021 5:20 PM	202	More police presence.	1/10/2021 5:36 PM
	203	Nothing	1/10/2021 5:24 PM
205 sidewalks, bikeways 1/10/2021 5:19 PM	204	Nothing	1/10/2021 5:20 PM
	205	sidewalks, bikeways	1/10/2021 5:19 PM

207NothingJ10/2021.45P PM208Bike paths, safetyJ10/2021.45P PM209ParkJ10/2021.43F PM2010I ont have a bikeJ10/2021.43F PM2111Increased streetightsJ10/2021.43F PM2122More bike lanes and sidewalksJ10/2021.43F PM2133I dide the greenway in Nastiville and Murfreesboro.J10/2021.34P PM2144Bike laneJ10/2021.34P PM2154Sate bike lanesJ10/2021.33F PM2164Sate bike lanesJ10/2021.33F PM2174Clearly labeledi, safe bike routesJ10/2021.33F PM2184More room for bikersJ10/2021.33F PM2194Hue saste.A exyou for real. Who would walk or bike in Antioch.J10/2021.33F PM2194Hue saste.A exyou for real. Who would walk or bike in Antioch.J10/2021.32F PM2194More room for bikersJ10/2021.32F PM2194Hue saste.A exyou for real. Who would walk or bike in Antioch.J10/2021.32F PM2194More and better marked bike lanesJ10/2021.13F PM2205Roff and bike lanesJ10/2021.13F PM2216Hort ride a bikeJ10/2021.13F PM2217Bike lane, better markings, longer light, working street lights, art, green space.J10/2021.13F PM2226Roter traffic comingJ10/2021.13F PM2237Patter marked bike lanesJ10/2021.13F PM2348Biter driving or at the very least bike lanes and paths. Small walking thridges bitJ10/2021.13F PM2359Safe delined bike paths	206	Sidewalks, safety features, crosswalks, more of a neighborhood feel.	1/10/2021 5:11 PM
ParkJ10/2021 4.36 PM210I don't have a bikeJ10/2021 4.35 PM211Increased streetlightsJ10/2021 4.35 PM212More bike lanes and sidewalksJ10/2021 3.42 PM213I ide the greenway in Nashville and Mufreesboro.J10/2021 3.42 PM214Bike lanesJ10/2021 3.42 PM215More bike lanesJ10/2021 3.42 PM216Safe bike lanesJ10/2021 3.42 PM217Clearly labeled, safe bike routesJ10/2021 3.43 PM218More com for bikersJ10/2021 3.42 PM219If it was safe. Are you for real. Who would walk or bike in Antioch.J10/2021 3.42 PM220More and better marked bike lanesJ10/2021 3.42 PM221Owning a bikeJ10/2021 3.40 PM222I dort ride a bike lanesJ10/2021 3.42 PM223Bike lane. better marked bike lanesJ10/2021 3.40 PM224Bike lane. better marked bike lanesJ10/2021 3.40 PM225Better daffic controlJ10/2021 3.40 PM226Bike lane. better markings, longer light cycles (particularly Mufreesboro at Bell)J10/2021 1.32 PM226Better daffic controlJ10/2021 1.32 PM227Probably nothing, tiendy police presence. Safe bike lanes and paths. Small walking bridges thatJ10/2021 1.32 PM228Safe defined bike pathsJ10/2021 1.32 PM229More generous bike laneJ10/2021 1.32 PM220Probably nothing, I don't trust the way people drive here.J10/2021 1.13 PM231Bike lanes and a wid	207	Nothing	1/10/2021 5:07 PM
1I don't have a bike1/10/2021 4:35 PM211Increased streetlights1/10/2021 4:25 PM212More bike lanes and sidewalks1/10/2021 3:35 PM213I fide the greenway in Nashville and Murfreesboro.1/10/2021 3:36 PM214Bike lane1/10/2021 3:36 PM215More bike lanes1/10/2021 3:36 PM216Safe bike lanes1/10/2021 3:36 PM217Clearly labeled, safe bike routes1/10/2021 3:36 PM218More room for bikers1/10/2021 3:36 PM219If it was safe. Are you for real. Who would walk or bike in Antioch.1/10/2021 3:36 PM219If it was safe. Are you for real. Who would walk or bike in Antioch.1/10/2021 3:36 PM220More and better marked bike lanes1/10/2021 1:35 PM221I don't nide a bike1/10/2021 1:35 PM222I don't nide a bike1/10/2021 1:35 PM223Bike lane, better markings, longer light cycles (particularly Murfreesboro at Belly)1/10/2021 1:35 PM224Patter faffic control1/10/2021 1:35 PM225Better faffic control1/10/2021 1:35 PM226Taffic calming finger fught cycles (particularly Murfreesboro at Belly)1/10/2021 1:35 PM227Probably nothing.1/10/2021 1:35 PM228Safe defined bike paths1/10/2021 1:35 PM229More generous bike lanes1/10/2021 1:32 PM230Lass drag racing and speeding1/10/2021 1:32 PM231More generous bike lanes1/10/2021 1:32 PM232 <td< td=""><td>208</td><td>Bike paths, safety</td><td>1/10/2021 4:59 PM</td></td<>	208	Bike paths, safety	1/10/2021 4:59 PM
11Increased streetlights11/0/2014 4.25 PM12.10More bike lanes and sidewalks11/0/2013 3.52 PM21.31I ride the greenway in Nashville and Mufreesboro.11/0/2013 3.52 PM21.41Bike lane11/0/2013 3.69 PM21.52More bike lanes11/0/2013 3.69 PM21.61Safe bike lanes11/0/2013 3.69 PM21.71Clearly labeled, safe bike noutes11/0/2013 3.69 PM21.71Clearly labeled, safe bike noutes11/0/2013 3.69 PM21.72More noom for bikers11/0/2013 3.69 PM21.73More noom for bikers11/0/2013 3.69 PM21.74More noom for bikers11/0/2013 3.69 PM21.74More and better marked bike lanes11/0/2013 3.69 PM22.74More and better marked bike lanes11/0/2013 3.69 PM22.74Owning a bike11/0/2013 3.69 PM22.75I dort ride a bike11/0/2013 3.69 PM22.74More and better markings, longer light cycles (particularly Murreesboro at Bell)11/0/2011 3.69 PM22.74Better raffic control11/0/2011 3.69 PM22.75Better driving or at the very least bike lanes and paths. Small walking bridges bike11/0/2011 3.29 PM22.74Probaby nothing.11/0/2011 3.69 PM22.75Probaby nothing.11/0/2011 3.69 PM23.76Better driving or at the very least bike lanes and paths. Small walking bridges bik11/0/2011 3.69 PM23.74Probaby nothing.11/0/2011 3.69 PM11/0/2011 3.69 PM23.75More genoreus bike lanes11/0/2	209	Park	1/10/2021 4:36 PM
1212More hike lanes and sidewalks1/10/2021 3:52 PM2134I ride the greenway in Nashville and Murfreesboro.1/10/2021 3:35 PM2144Bike lane1/10/2021 3:38 PM2155More hike lanes1/10/2021 3:38 PM216Safe bike lanes1/10/2021 3:38 PM217Clearly labeled, safe bike routes1/10/2021 3:30 PM218More noom for bikers1/10/2021 3:30 PM219If it was safe. Are you for real. Who would walk or bike in Antioch.1/10/2021 2:30 PM220More and better marked bike lanes1/10/2021 2:24 PM221Owning a bike1/10/2021 1:35 PM222I dont ride a bike1/10/2021 1:36 PM223Bike lane, better markings, longer light cycles (particularly Murfreesboro at Bell)1/10/2021 1:26 PM224Better fraffic control1/10/2021 1:36 PM225Better driving or at the very least bike lanes1/10/2021 1:36 PM226Bite lane, better markings, longer light cycles (particularly Murfreesboro at Bell)1/10/2021 1:26 PM226Bite lane divides1/10/2021 1:20 PM227Probably nothing.1/10/2021 1:20 PM228Safe defined bike paths1/10/2021 1:20 PM229More generus bike lanes1/10/2021 1:20 PM230Bike generus bike lane1/10/2021 1:20 PM231Bike lanes and wider road.1/10/2021 1:20 PM232Bike lanes and wider road.1/10/2021 1:20 PM233Bike lanes1/10/2021 1:20 PM234Bike lanes1/10/2	210	I don't have a bike	1/10/2021 4:35 PM
111	211	Increased streetlights	1/10/2021 4:25 PM
214Bike lane1/0/2021 3/3 PM215More bike lanes1/0/2021 3/3 PM216Sate bike lanes1/0/2021 3/3 PM217Clearly labeled, safe bike routes1/0/2021 3/3 PM218More ono for bikers1/0/2021 3/3 PM219If it was safe. Are you for real. Who would walk or bike in Antioch.1/0/2021 2/3 PM220More and better marked bike lanes1/0/2021 1/3 PM221I dort ride a bike1/0/2021 1/3 PM222I dort ride a bike1/0/2021 1/3 PM223Bike lane, better markings, longer light cycles (particularly Murfreesboro at Bell)1/0/2021 1/3 PM224Better traffic control1/0/2021 1/3 PM225Better driving or at the very least bike lanes1/0/2021 1/3 PM226Better driving or at the very least bike lanes and paths. Small walking bridges brad and activities.1/0/2021 1/3 PM227Probaby nothing.1/0/2021 1/3 PM228Sate defined bike paths1/0/2021 1/3 PM229More generous bike lane1/0/2021 1/3 PM220Kore generous bike lane1/0/2021 1/3 PM231Bike lanes1/0/2021 1/3 PM232Bike lanes and avider road.1/0/2021 1/3 PM233Bike lanes1/0/2021 1/3 PM234Bike lanes1/0/2021 1/3 PM235Bike lanes1/0/2021 1/3 PM236Bike lanes1/0/2021 1/3 PM237Bike lanes1/0/2021 1/3 PM238Bike path1/0/2021 1/3 PM239Bike	212	More bike lanes and sidewalks	1/10/2021 4:15 PM
11More bike lanes11/0/2021 3:38 PM215Safe bike lanes11/0/2021 3:38 PM217Clearly labeled, safe bike routes11/0/2021 3:36 PM218More room for bikers11/0/2021 3:04 PM219If it was safe. Are you for real. Who would walk or bike in Antioch.11/0/2021 2:39 PM220More and better marked bike lanes11/0/2021 2:32 PM221Owning a bike11/0/2021 1:55 PM222I dont ride a bike11/0/2021 1:65 PM223Bike lane, better markings, longer light cycles (particularly Murfreesboro at Bell)11/0/2021 1:36 PM224Better tarfic control11/0/2021 1:26 PM225Better tarfic ontrol11/0/2021 1:26 PM226Better driving or at the very least bike lanes11/0/2021 1:26 PM227Probably nothing, findly police presence. Safe bike lanes and paths. Small walking bridgest bit sort over the busiest streets. More streets lights, working street lights, art, green space, and activities11/0/2021 1:32 PM228Safe defined bike paths11/0/2021 1:02 PM229More generous bike lane11/0/2021 1:02 PM230Less drag racing and speeding11/0/2021 1:02 PM231Honestly probably nothing. I don't trust the way people drive here.11/0/2021 1:02 PM232Bike lanes11/0/2021 1:02 PM233Bike path11/0/2021 1:02 PM234Bike path11/0/2021 1:02 PM235Bike path11/0/2021 1:02 PM236Bike path11/0/2021 1:02 PM237Pop	213	I ride the greenway in Nashville and Murfreesboro.	1/10/2021 3:52 PM
216Safe bike famesJ/10/2021 3.38 PM217Clearly labeled, safe bike routesJ/10/2021 3.36 PM218More room for bikersJ/10/2021 3.04 PM219If it was safe. Are you for real. Who would walk or bike in Antioch.J/10/2021 2.39 PM220More and better marked bike lanesJ/10/2021 2.32 PM221Owning a bikeJ/10/2021 2.24 PM222I dom ride a bikeJ/10/2021 1.45 PM223Bike lane, better markings, longer light cycles (particularly Murfreesboro at Bell)J/10/2021 1.36 PM224Better traffic controlJ/10/2021 1.32 PM225Better driving or at the very least bike lanesJ/10/2021 1.26 PM226Traffic calming, friendly police presence. Safe bike lanes and paths. Small walking bridgest bikJ/10/2021 1.13 PM227Probably nothing.J/10/2021 1.13 PMJ/10/2021 1.13 PM228Safe defined bike pathsJ/10/2021 1.13 PM229More generous bike laneJ/10/2021 1.13 PM230Less drag racing and speedingJ/10/2021 1.13 PM231Honestly probably nothing. I don't trust the way people drive here.J/10/2021 1.13 PM232Bike lanesJ/10/2021 1.20 PM233Bike lanesJ/10/2021 1.21 PM234Bike lanesJ/10/2021 1.22 PM235Bike lanesJ/10/2021 1.22 PM236Bike lanesJ/10/2021 1.23 PM237Bike lanesJ/10/2021 1.23 PM238Bike lanesJ/10/2021 1.24 PM239Bike lanesJ/10/2021	214	Bike lane	1/10/2021 3:40 PM
217Clearly labeled, safe bike routes1/10/2021 3:36 PM218More room for bikers1/10/2021 3:04 PM219If it was safe. Are you for real. Who would walk or bike in Antioch.1/10/2021 2:39 PM220More and better marked bike lanes1/10/2021 2:24 PM221Owning a bike1/10/2021 1:35 PM222I don't ride a bike1/10/2021 1:35 PM223Bike lane, better markings, longer light cycles (particularly Mufreesboro at Bell)1/10/2021 1:36 PM224Better traffic control1/10/2021 1:26 PM225Better driving or at the very least bike lanes1/10/2021 1:26 PM226Better driving or at the very least bike lanes and paths. Small walking bridges that and activities.1/10/2021 1:37 PM227Probably nothing.1/10/2021 1:31 PM228Safe defined bike paths1/10/2021 1:31 PM229More generous bike lane1/10/2021 1:32 PM230Less drag racing and speeding1/10/2021 1:03 PM231Honestly probably nothing. I don't trust the way people drive here.1/10/2021 1:03 PM232Bike lanes and a wider road.1/10/2021 1:2:04 PM233Bike lanes and a wider road.1/10/2021 1:2:04 PM234Bike lanes and a wider road.1/10/2021 1:2:04 PM235Not something I would consider. Traffic is very fast all the time1/10/2021 1:2:04 PM236Not something I would consider. Traffic is very fast all the time1/10/2021 1:2:04 PM237Pople obeying driving laws.1/10/2021 1:2:04 PM23	215	More bike lanes	1/10/2021 3:38 PM
218More room for bikers1/10/2021 3:04 PM219If it was safe. Are you for real. Who would walk or bike in Antioch.1/10/2021 2:39 PM220More and better marked bike lanes1/10/2021 2:24 PM221Owning a bike1/10/2021 1:55 PM222I don't ride a bike1/10/2021 1:36 PM223Bike lane, better markings, longer light cycles (particularly Murfreesboro at Bell)1/10/2021 1:36 PM224Better drific control1/10/2021 1:29 PM225Better driving or at the very least bike lanes1/10/2021 1:29 PM226Traffic calming, friendly police presence. Safe bike lanes and paths. Small walking bridges that connect over the busiest streets. More streets lights, working street lights, art, green space.1/10/2021 1:13 PM226Pobably nothing.1/10/2021 1:13 PM227Pobably nothing.1/10/2021 1:13 PM228Safe defined bike paths1/10/2021 1:10 PM229More generous bike lane1/10/2021 1:03 PM230Less drag racing and speeding1/10/2021 1:20 PM231Honestly probably nothing. I don't trust the way people drive here.1/10/2021 1:20 PM232Bike lanes1/10/2021 1:20 PM233Bike lanes1/10/2021 1:20 PM234Bike lanes1/10/2021 1:20 PM235Not something I would consider. Traffic is very fast all the time1/10/2021 1:21 PM236Noting1/10/2021 1:21 PM237People obeying driving laws.1/10/2021 1:22 PM238Noting1/10/2021 1:21 PM <td>216</td> <td>Safe bike lanes</td> <td>1/10/2021 3:38 PM</td>	216	Safe bike lanes	1/10/2021 3:38 PM
11110/2021 2:39 PM219If it was safe. Are you for real. Who would walk or bike in Antioch.110/2021 2:39 PM220More and better marked bike lanes110/2021 2:24 PM221Owning a bike110/2021 1:55 PM222I don't ride a bike110/2021 1:36 PM223Bike lane, better markings, longer light cycles (particularly Murfreesboro at Bell)110/2021 1:36 PM224Better traffic control110/2021 1:26 PM225Better traffic control110/2021 1:26 PM226Traffic calming, friendly police presence. Safe bike lanes and paths. Small walking bridges th connect over the busiest streets. More streets lights, working street lights, art, green space. and activities.110/2021 1:13 PM226Safe defined bike paths110/2021 1:13 PM227Probably nothing.110/2021 1:13 PM228Safe defined bike paths110/2021 1:13 PM230Less drag racing and speeding110/2021 1:13 PM231Honestly probably nothing. I don't trust the way people drive here.110/2021 1:20 PM232Bike lanes and a wider road.110/2021 1:20 PM233Bike path110/2021 1:21 PM234Bike lanes110/2021 1:21 PM235Natosomething I would consider. Traffic is very fast all the time110/2021 1:21 PM236Natosomething I would consider. Traffic is very fast all the time110/2021 1:13 PM237People obeying driving laws.110/2021 1:13 PM238Natosomething I would consider. Traffic is very fast all the time110/2021 1:13 PM	217	Clearly labeled, safe bike routes	1/10/2021 3:36 PM
220More and better marked bike lanes1/10/2021 2:24 PM221Owning a bike1/10/2021 1:55 PM222I dont ride a bike1/10/2021 1:35 PM223Bike lane, better markings, longer light cycles (particularly Mufreesboro at Bell)1/10/2021 1:36 PM224Better traffic control1/10/2021 1:29 PM225Better driving or at the very least bike lanes1/10/2021 1:26 PM226Traffic calming, friendly police presence. Safe bike lanes and paths. Small walking bridgets high connect over the busiest streets. More streets lights, working street lights, art, green space. and activities.1/10/2021 1:13 PM226Probably nothing.1/10/2021 1:13 PM227Probably nothing.1/10/2021 1:13 PM228Safe defined bike paths1/10/2021 1:13 PM229More generous bike lane1/10/2021 1:13 PM230Less drag racing and speeding1/10/2021 1:13 PM231Honestly probably nothing. I don't trust the way people drive here.1/10/2021 1:24 PM232Bike lanes and a wider road.1/10/2021 1:24 PM233Bike lanes1/10/2021 1:24 PM234Bike lanes1/10/2021 1:24 PM235Not something I would consider. Traffic is very fast all the time1/10/2021 1:24 PM236Nationg1/10/2021 1:24 PM237Pople obeying driving laws.1/10/2021 1:24 PM238Na1/10/2021 1:24 PM239Nationg1/10/2021 1:24 PM231Pople obeying driving laws.1/10/2021 1:24 PM232	218	More room for bikers	1/10/2021 3:04 PM
211NumberNumber221Owning a bike1/10/2021 1:55 PM222I dont ride a bike1/10/2021 1:46 PM223Bike lane, better markings, longer light cycles (particularly Murfreesboro at Bell)1/10/2021 1:36 PM224Better traffic control1/10/2021 1:29 PM225Better driving or at the very least bike lanes1/10/2021 1:26 PM226Traffic calming, friendly police presence. Safe bike lanes and paths. Small walking bridges that and activities.1/10/2021 1:15 PM227Probably nothing.1/10/2021 1:15 PM228Safe defined bike paths1/10/2021 1:13 PM229Nore generous bike lane1/10/2021 1:10 PM230Less drag racing and speeding1/10/2021 1:20 PM231Bike lanes and a wider road.1/10/2021 1:22 PM232Bike lanes and a wider road.1/10/2021 1:24 PM233Bike lanes and a wider road.1/10/2021 1:24 PM234Bike lanes and a wider road.1/10/2021 1:24 PM235No something I would consider. Traffic is very fast all the time1/10/2021 1:24 PM236No something I would consider. Traffic is very fast all the time1/10/2021 1:24 PM237Peple boeying driving laws.1/10/2021 1:24 PM238Na1/10/2021 1:24 PM239Na something I would consider. Traffic is very fast all the time1/10/2021 1:24 PM231Pople boeying driving laws.1/10/2021 1:24 PM232Na something I would consider. Traffic is very fast all the time1/10/2021 1:24 PM </td <td>219</td> <td>If it was safe. Are you for real. Who would walk or bike in Antioch.</td> <td>1/10/2021 2:39 PM</td>	219	If it was safe. Are you for real. Who would walk or bike in Antioch.	1/10/2021 2:39 PM
222I don' ide a bike1/10/2021 1:46 PM223Bike lane, better markings, longer light cycles (particularly Murfreesboro at Bell)1/10/2021 1:36 PM224Better traffic control1/10/2021 1:29 PM225Better traffic control1/10/2021 1:26 PM226Better traffic calming, friendly police presence. Safe bike lanes and paths. Small walking bridges that connect over the busiest streets. More streets lights, working street lights, art, green space. and activities.1/10/2021 1:15 PM226Probably nothing.1/10/2021 1:13 PM227Probably nothing.1/10/2021 1:13 PM228Safe defined bike paths1/10/2021 1:10 PM229More generous bike lane1/10/2021 1:20 PM230Less drag racing and speeding1/10/2021 1:20 PM231Bike lanes and a wider road.1/10/2021 1:20 PM233Bike path1/10/2021 1:20 PM234Bike lanes1/10/2021 1:20 PM235Not something I would consider. Traffic is very fast all the time1/10/2021 1:20 PM236Not something I would consider. Traffic is very fast all the time1/10/2021 1:21 PM236Not something I would consider. Traffic is very fast all the time1/10/2021 1:20 PM237People obeying driving laws.1/10/2021 1:20 PM238Na1/10/2021 1:21 PM239More bike lanes. Bridges over Murfreesboro Pike at Bell Rd and Hamilton Church1/10/2021 1:21 PM239More bike lanes. Bridges over Murfreesboro Pike at Bell Rd and Hamilton Church1/9/2021 0:34 PM239 <td>220</td> <td>More and better marked bike lanes</td> <td>1/10/2021 2:24 PM</td>	220	More and better marked bike lanes	1/10/2021 2:24 PM
223Bike lane, better markings, longer light cycles (particularly Murfreesboro at Bell)1/10/2021 1:36 PM224Better traffic control1/10/2021 1:29 PM225Better driving or at the very least bike lanes1/10/2021 1:26 PM226Briter driving or at the very least bike lanes and paths. Small walking bridges bik connect over the busiest streets. More streets lights, working street lights, art, green space. and activities.1/10/2021 1:16 PM226Probably nothing.1/10/2021 1:13 PM227Probably nothing.1/10/2021 1:10 PM228Safe defined bike paths1/10/2021 1:10 PM229More generous bike lane1/10/2021 1:20 PM230Less drag racing and speeding1/10/2021 1:20 PM231Bike lanes and a wider road.1/10/2021 1:20 PM233Bike lanes1/10/2021 1:20 PM234Bike lanes1/10/2021 1:20 PM235Notsomething I would consider. Traffic is very fast all the time1/10/2021 1:20 PM236Nothing1/10/2021 1:20 PM237People obeying driving laws.1/10/2021 1:20 PM238Na1/10/2021 1:20 PM239Nothing1/10/2021 1:20 PM230Nothing1/10/2021 1:20 PM231Bike lanes1/10/2021 1:20 PM232Bike lanes1/10/2021 1:20 PM233Bike lanes1/10/2021 1:20 PM234More generous bike lane.1/10/2021 1:20 PM235Nothing1/10/2021 1:20 PM236Na1/10/2021 1:20 PM<	221	Owning a bike	1/10/2021 1:55 PM
224Better traffic control1/10/2021 1:29 PM225Better driving or at the very least bike lanes1/10/2021 1:26 PM226Traffic calming, friendly police presence. Safe bike lanes and paths. Small walking bridges that connect over the busiest streets. More streets lights, working street lights, art, green space, and activities.1/10/2021 1:15 PM227Probably nothing.1/10/2021 1:13 PM228Safe defined bike paths1/10/2021 1:10 PM230Less drag racing and speeding1/10/2021 1:02 PM231Honestly probably nothing. I don't trust the way people drive here.1/10/2021 1:20 PM232Bike lanes and a wider road.1/10/2021 1:20 PM233Bike path1/10/2021 1:20 PM234Bike lanes1/10/2021 1:20 PM235Not something I would consider. Traffic is very fast all the time1/10/2021 1:20 PM236Nething1/10/2021 1:20 PM237People obeying driving laws.1/10/2021 1:20 PM238Nike path1/10/2021 1:20 PM239Not something I would consider. Traffic is very fast all the time1/10/2021 1:21 PM236Nothing1/10/2021 1:21 PM237People obeying driving laws.1/10/2021 1:20 PM238Not1/10/2021 1:21 PM239More bike lanes. Bridges over Murfreesboro Pike at Bell Rd and Hamilton Church1/9/2021 1:24 PM239Nothing1/9/2021 9:28 PM240Nothing1/9/2021 9:28 PM241Bikeways and lower speed limits1/9/2021 9:28 PM	222	I don't ride a bike	1/10/2021 1:46 PM
225Better driving or at the very least bike lanes1/10/2021 1:26 PM226Traffic calming, friendly police presence. Safe bike lanes and paths. Small walking bridges that connect over the busiest streets. More streets lights, working street lights, art, green space, and activities.1/10/2021 1:15 PM227Probably nothing.1/10/2021 1:13 PM228Safe defined bike paths1/10/2021 1:10 PM229More generous bike lane1/10/2021 1:03 PM230Less drag racing and speeding1/10/2021 1:249 PM231Honestly probably nothing. I don't trust the way people drive here.1/10/2021 1:220 PM232Bike lanes and a wider road.1/10/2021 1:201 PM233Bike path1/10/2021 1:210 PM234Bike lanes1/10/2021 1:210 PM235Not something I would consider. Traffic is very fast all the time1/10/2021 1:212 AM236Nothing1/10/2021 1:212 AM237People obeying driving laws.1/10/2021 1:212 AM238Na1/10/2021 1:212 AM239More bike lanes. Bridges over Murfreesboro Pike at Bell Rd and Hamilton Church1/9/2021 1:32 PM239More bike lanes. Bridges over Murfreesboro Pike at Bell Rd and Hamilton Church1/9/2021 9:28 PM240Nothing1/9/2021 9:28 PM1/9/2021 9:28 PM241Bikeways and lower speed limits1/9/2021 7:55 PM	223	Bike lane, better markings, longer light cycles (particularly Murfreesboro at Bell)	1/10/2021 1:36 PM
226Traffic calming, friendly police presence. Safe bike lanes and paths. Small walking bridges that connect over the busiest streets. More streets lights, working street lights, art, green space, and activities.1/10/2021 1:15 PM227Probably nothing.1/10/2021 1:13 PM228Safe defined bike paths1/10/2021 1:10 PM229More generous bike lane1/10/2021 1:03 PM230Less drag racing and speeding1/10/2021 1:2:49 PM231Honestly probably nothing. I don't trust the way people drive here.1/10/2021 1:2:04 PM232Bike lanes and a wider road.1/10/2021 1:2:04 PM233Bike path1/10/2021 1:2:04 PM234Bike path1/10/2021 1:2:04 PM235Not something I would consider. Traffic is very fast all the time1/10/2021 1:2:04 PM236Nothing1/10/2021 1:2:04 PM237People obeying driving laws.1/10/2021 1:2:04 PM238Nothing1/10/2021 1:2:04 PM239Nothing I would consider. Traffic is very fast all the time1/10/2021 1:2:04 PM236Nothing1/10/2021 1:2:04 PM237People obeying driving laws.1/10/2021 1:2:04 PM238N/a1/10/2021 1:2:04 PM239More bike lanes. Bridges over Murfreesboro Pike at Bell Rd and Hamilton Church1/9/2021 10:34 PM239Nothing1/9/2021 0:34 PM230Nothing1/9/2021 9:28 PM231Bikeways and lower speed limits1/9/2021 7:58 PM	224	Better traffic control	1/10/2021 1:29 PM
connect over the busiest streets. More streets lights, working street lights, art, green space, and activities.227Probably nothing.1/10/2021 1:13 PM228Safe defined bike paths1/10/2021 1:10 PM229More generous bike lane1/10/2021 1:03 PM230Less drag racing and speeding1/10/2021 1:2:49 PM231Honestly probably nothing. I don't trust the way people drive here.1/10/2021 12:20 PM232Bike lanes and a wider road.1/10/2021 12:01 PM233Bike lanes and a wider road.1/10/2021 12:01 PM234Bike lanes1/10/2021 12:01 PM235Not something I would consider. Traffic is very fast all the time1/10/2021 12:12 AM236Not something I would consider. Traffic is very fast all the time1/10/2021 12:12 AM237People obeying driving laws.1/10/2021 12:01 PM238Na1/10/2021 12:01 PM239Na1/10/2021 12:01 PM239More bike lanes. Bridges over Murfreesboro Pike at Bell Rd and Hamilton Church1/9/2021 9:28 PM240Nothing1/9/2021 9:28 PM241Bikeways and lower speed limits1/9/2021 9:258 PM	225	Better driving or at the very least bike lanes	1/10/2021 1:26 PM
228Safe defined bike paths1/10/2021 1:10 PM229More generous bike lane1/10/2021 1:03 PM230Less drag racing and speeding1/10/2021 12:49 PM231Honestly probably nothing. I don't trust the way people drive here.1/10/2021 12:20 PM232Bike lanes and a wider road.1/10/2021 12:01 PM233Bike path1/10/2021 12:01 PM234Bike lanes1/10/2021 12:01 PM235Not something I would consider. Traffic is very fast all the time1/10/2021 12:01 PM236Nothing1/10/2021 12:01 AM237People obeying driving laws.1/9/2021 12:01 AM238N/a1/9/2021 10:34 PM239More bike lanes. Bridges over Murfreesboro Pike at Bell Rd and Hamilton Church1/9/2021 9:28 PM240Nothing1/9/2021 9:28 PM241Bikeways and lower speed limits1/9/2021 7:58 PM	226	connect over the busiest streets. More streets lights, working street lights, art, green space,	1/10/2021 1:15 PM
229More generous bike lane1/10/2021 1:03 PM230Less drag racing and speeding1/10/2021 12:49 PM231Honestly probably nothing. I don't trust the way people drive here.1/10/2021 12:00 PM232Bike lanes and a wider road.1/10/2021 12:04 PM233Bike path1/10/2021 12:01 PM234Bike lanes1/10/2021 12:01 PM235Not something I would consider. Traffic is very fast all the time1/10/2021 2:12 AM236Not something I would consider. Traffic is very fast all the time1/10/2021 12:01 PM237People obeying driving laws.1/10/2021 12:01 AM238N/a1/9/2021 10:34 PM239More bike lanes. Bridges over Murfreesboro Pike at Bell Rd and Hamilton Church1/9/2021 9:28 PM240Nothing1/9/2021 9:28 PM241Bikeways and lower speed limits1/9/2021 7:58 PM	227	Probably nothing.	1/10/2021 1:13 PM
230Less drag racing and speeding1/10/2021 12:49 PM231Honestly probably nothing. I don't trust the way people drive here.1/10/2021 12:20 PM232Bike lanes and a wider road.1/10/2021 12:04 PM233Bike path1/10/2021 12:01 PM234Bike lanes1/10/2021 12:01 PM235Not something I would consider. Traffic is very fast all the time1/10/2021 12:12 AM236Nothing1/10/2021 2:12 AM237People obeying driving laws.1/10/2021 12:01 AM238N/a1/10/2021 11:45 PM239More bike lanes. Bridges over Murfreesboro Pike at Bell Rd and Hamilton Church1/9/2021 9:28 PM240Nothing1/9/2021 8:53 PM	228	Safe defined bike paths	1/10/2021 1:10 PM
231Honestly probably nothing. I don't trust the way people drive here.1/10/2021 12:20 PM232Bike lanes and a wider road.1/10/2021 12:04 PM233Bike path1/10/2021 12:01 PM234Bike lanes1/10/2021 12:01 PM235Not something I would consider. Traffic is very fast all the time1/10/2021 12:01 PM236Nothing1/10/2021 2:12 AM237People obeying driving laws.1/10/2021 12:01 AM238N/a1/9/2021 11:45 PM239More bike lanes. Bridges over Murfreesboro Pike at Bell Rd and Hamilton Church1/9/2021 9:28 PM240Nothing1/9/2021 8:53 PM241Bikeways and lower speed limits1/9/2021 7:58 PM	229	More generous bike lane	1/10/2021 1:03 PM
232Bike lanes and a wider road.1/10/2021 12:04 PM233Bike path1/10/2021 12:01 PM234Bike lanes1/10/2021 11:34 AM235Not something I would consider. Traffic is very fast all the time1/10/2021 2:12 AM236Nothing1/10/2021 12:01 AM237People obeying driving laws.1/10/2021 12:01 AM238N/a1/9/2021 11:45 PM239More bike lanes. Bridges over Murfreesboro Pike at Bell Rd and Hamilton Church1/9/2021 9:28 PM240Bikeways and lower speed limits1/9/2021 7:58 PM	230	Less drag racing and speeding	1/10/2021 12:49 PM
233Bike path1/10/2021 12:01 PM234Bike lanes1/10/2021 11:34 AM235Not something I would consider. Traffic is very fast all the time1/10/2021 2:12 AM236Nothing1/10/2021 12:01 AM237People obeying driving laws.1/10/2021 12:01 AM238N/a1/9/2021 11:45 PM239More bike lanes. Bridges over Murfreesboro Pike at Bell Rd and Hamilton Church1/9/2021 9:28 PM240Bikeways and lower speed limits1/9/2021 7:58 PM	231	Honestly probably nothing. I don't trust the way people drive here.	1/10/2021 12:20 PM
234Bike lanes1/10/2021 11:34 AM235Not something I would consider. Traffic is very fast all the time1/10/2021 2:12 AM236Nothing1/10/2021 12:01 AM237People obeying driving laws.1/9/2021 11:45 PM238N/a1/9/2021 10:34 PM239Nore bike lanes. Bridges over Murfreesboro Pike at Bell Rd and Hamilton Church1/9/2021 9:28 PM240Nothing1/9/2021 8:53 PM241Bikeways and lower speed limits1/9/2021 7:58 PM	232	Bike lanes and a wider road.	1/10/2021 12:04 PM
235Not something I would consider. Traffic is very fast all the time1/10/2021 2:12 AM236Nothing1/10/2021 12:01 AM237People obeying driving laws.1/9/2021 11:45 PM238N/a1/9/2021 10:34 PM239More bike lanes. Bridges over Murfreesboro Pike at Bell Rd and Hamilton Church1/9/2021 9:28 PM240Nothing1/9/2021 8:53 PM241Bikeways and lower speed limits1/9/2021 7:58 PM	233	Bike path	1/10/2021 12:01 PM
236Nothing1/10/2021 12:01 AM237People obeying driving laws.1/9/2021 11:45 PM238N/a1/9/2021 10:34 PM239More bike lanes. Bridges over Murfreesboro Pike at Bell Rd and Hamilton Church1/9/2021 9:28 PM240Nothing1/9/2021 8:53 PM241Bikeways and lower speed limits1/9/2021 7:58 PM	234	Bike lanes	1/10/2021 11:34 AM
237People obeying driving laws.1/9/2021 11:45 PM238N/a1/9/2021 10:34 PM239More bike lanes. Bridges over Murfreesboro Pike at Bell Rd and Hamilton Church1/9/2021 9:28 PM240Nothing1/9/2021 8:53 PM241Bikeways and lower speed limits1/9/2021 7:58 PM	235	Not something I would consider. Traffic is very fast all the time	1/10/2021 2:12 AM
238N/a1/9/2021 10:34 PM239More bike lanes. Bridges over Murfreesboro Pike at Bell Rd and Hamilton Church1/9/2021 9:28 PM240Nothing1/9/2021 8:53 PM241Bikeways and lower speed limits1/9/2021 7:58 PM	236	Nothing	1/10/2021 12:01 AM
239More bike lanes. Bridges over Murfreesboro Pike at Bell Rd and Hamilton Church1/9/2021 9:28 PM240Nothing1/9/2021 8:53 PM241Bikeways and lower speed limits1/9/2021 7:58 PM	237	People obeying driving laws.	1/9/2021 11:45 PM
240Nothing1/9/2021 8:53 PM241Bikeways and lower speed limits1/9/2021 7:58 PM	238	N/a	1/9/2021 10:34 PM
241 Bikeways and lower speed limits 1/9/2021 7:58 PM	239	More bike lanes. Bridges over Murfreesboro Pike at Bell Rd and Hamilton Church	1/9/2021 9:28 PM
	240	Nothing	1/9/2021 8:53 PM
242 Because me lanes 1/9/2021 7:56 PM	241	Bikeways and lower speed limits	1/9/2021 7:58 PM
	242	Because me lanes	1/9/2021 7:56 PM

243	Bike paths/greenways that connect between major areas, consistent street lighting	1/9/2021 7:48 PM
244	Safe bike storage at storefronts, better cared for sidewalks, more lighting and sidewalks, more green spaces.	1/9/2021 7:21 PM
245	Separate lane or side walk	1/9/2021 7:19 PM
246	I don't have a bike	1/9/2021 6:08 PM
247	Bikes lanes, reduced speed, traffic calming	1/9/2021 6:01 PM
248	Have bike rentals	1/9/2021 5:34 PM
249	Safer area	1/9/2021 5:30 PM
250	Bike paths	1/9/2021 4:23 PM
251	Bike lanes and safety	1/9/2021 3:34 PM
252	Safer places to bike	1/9/2021 1:50 PM
253	actual designated bike trails	1/9/2021 1:34 PM
254	Safer drivers	1/9/2021 1:09 PM
255	Safety	1/9/2021 12:47 PM
256	Nothing	1/9/2021 12:45 PM
257	better safety	1/9/2021 12:23 PM
258	Cleaner area. Trash is everywhere.	1/9/2021 12:15 PM
259	Nothing. Distracted drivers keep me from biking	1/9/2021 11:34 AM
260	Protected bike lines on the major streets are a must. It is incredibly dangerous to bike in Murfreesboro road and bell road. Regular bike lanes on side streets are needed too.	1/9/2021 11:04 AM
261	Better bike lane	1/9/2021 10:35 AM
262	I would not bike in this area. The drivers are too erratic and the streets are not wide enough. I might bike if there were dedicated bike lanes throughout this area, not just on selected streets for a short distance.	1/9/2021 9:31 AM
263	N/A	1/9/2021 8:32 AM
264	I used to bike ride. But too much traffic now.	1/9/2021 7:52 AM
265	Protected bike lanes.	1/9/2021 7:50 AM
266	It's just not safe enough for me to try anymore. Mostly to distracted and careless drivers.	1/9/2021 7:21 AM
267	Bike lanes	1/9/2021 6:47 AM
268	Wouldn't	1/9/2021 6:32 AM
269	Bike lanes	1/9/2021 6:24 AM
270	Nothing. Bad knees	1/9/2021 6:07 AM
271	Bike trails, beautiful scenery, trash not every where	1/9/2021 1:48 AM
272	Nothing. Have you seen how people drive? I don't have a death wish.	1/9/2021 12:18 AM
273	Slower traffic, less people running red lights	1/9/2021 12:15 AM
274	Safer streets and crossings	1/8/2021 11:16 PM
275	Bike paths, improved safety and traffic calming	1/8/2021 10:53 PM
276	I would not. Too much panhandling	1/8/2021 10:50 PM
277	Bike paths	1/8/2021 10:17 PM
278	Sidewalks	1/8/2021 10:15 PM

279	Safer bike lanes - a buffer from Murfreesboro Rd	1/8/2021 10:00 PM
280	More sidewalks, lighting	1/8/2021 9:57 PM
281	On my commute to work, and in my passing through that area in general, I find that it is all too common to see distracted driving. Mostly people on cell phones and inattentive. And if I'm not mistaken, there's a law stating that none of us should be holding or talking on our phones while driving. However, this must not be the law in SE Nashville/Antioch, because there's blatant disregard. And there's not enough enforcement of the law for it to really deter anyone. We also have a lot of hot rodding and street racing and other careless/reckless driving. I teach high school seniors in Metro, and sometimes I wish I didn't know some of the things that I know regarding students and driving. Most of my students who do drive, drive without a license (I'm not exaggerating). Many of my students joke about "no cop, no stop" (running a stop sign or red light if a cop isn't around). This terrifies me because I've come within feet of being hit at the stop-light intersection of Smith Springs and Old Murfreesboro Rd (which also is not in your study area) as well as at the Hamilton Church and Mt View four-way stop (which also is not in your study area). It is so dangerous that I avoid both of those locations, using another route, unless I have absolutely no other choice. Since these areas are bad enough as a driver, there would be no way that I would even think of biking there as it stands now.	1/8/2021 9:31 PM
282	Wider side walks	1/8/2021 9:25 PM
283	more police presence	1/8/2021 9:21 PM
284	Bike lanes and sidewalks, a park	1/8/2021 9:18 PM
285	Sidewalks, bike lanes, connection to trails / parks, greenery.	1/8/2021 9:10 PM
286	dedicated & barricated bike lanes	1/8/2021 8:50 PM
287	I only bike on greenways	1/8/2021 8:48 PM
288	Bike lanes and paths	1/8/2021 8:39 PM
289	Knowing where the bike path is	1/8/2021 8:01 PM
290	N/a	1/8/2021 7:40 PM
291	If I lived closer and had a bike	1/8/2021 7:15 PM
292	Sidewalks/ bike lane, more walkable neighborhood with restaurants and retail	1/8/2021 6:55 PM
293	Bike lanes and sidewalks.	1/8/2021 6:54 PM
294	Safer streets	1/8/2021 6:43 PM
295	bike paths	1/8/2021 6:32 PM
296	Bike trails, and traffic enforcement	1/8/2021 6:18 PM
297	Owning a bike.	1/8/2021 5:57 PM
298	Bike lanes	1/8/2021 5:46 PM
299	Bike lanes	1/8/2021 5:32 PM
300	We need more bike paths and trails in the area. It would be even better if those paths and trails ran parallel to the road but set back a safe distance.	1/8/2021 5:31 PM
301	Places to bike	1/8/2021 5:25 PM
302	More safety features like bike lanes or shoulders	1/8/2021 5:22 PM
303	Police presence. Retail. Green space. Trash picked up	1/8/2021 5:16 PM
304	Probably nothing since enforcing people not driving in the bike lane would be nearly impossible	1/8/2021 5:14 PM
305	Less crime, drag racing and gangs. Area is in desperate need of police presence or all and any monies spent in Antioch will be a complete and utter waste of taxpayer funds or the like.	1/8/2021 5:14 PM
306	Places to bike.	1/8/2021 5:11 PM
307	TN drivers do not respect bikers, so more bike lanes AND educating the public.	1/8/2021 5:11 PM

308	Ain't happening	1/8/2021 5:10 PM
309	Protected bike lane (not just a painted stripe), speed control, stop lights	1/8/2021 5:04 PM
310	Green space. No thru traffic on Hamilton church rd. I live at Hamilton crossings	1/8/2021 5:02 PM
311	Police presence	1/8/2021 4:58 PM



Q26 Do you think the area has enough bikeways?

ANSWER CHOICES	RESPONSES	
Yes	9.02%	45
No	59.72%	298
Not sure	31.26%	156
TOTAL		499

Q27 Where would you like to see additional bikeways?

Answered: 199 Skipped: 429

#	RESPONSES	DATE
1	Smith Springs Hamilton Church Rd Couchville pike near Stewart's ferry so can connect to the ones on Stewart's ferry. With the new business center there many would use it both business people and residents	3/30/2021 7:41 AM
2	Anderson and Smith Springs, and I want more separation between bike lanes and car traffic	3/28/2021 4:33 PM
3	We need safety first. Nobody is going to ride a bike the way it is right now. so ugly and unsafe. no police. awful situation we have here in Antioch.	3/25/2021 3:30 PM
4	We need SIDEWALKS!	3/25/2021 3:08 PM
5	Residential	3/24/2021 12:42 PM
6	no where most bikers tend not to pay attention to the rules of the road.	3/24/2021 10:04 AM
7	Know her actually I have never seen a bike on the ones we've got	3/24/2021 12:00 AM
8	Entire area but right now there is not anywhere to even bike to	3/21/2021 9:52 PM
9	everywhere and with connections to the greenways	3/2/2021 2:59 PM
10	More and safer greenways	2/15/2021 9:49 AM
11	N/A	2/13/2021 9:56 PM
12	Everywherethe more businesses homes in the area, the more people will bike, in fact, a bike shop be great to add to, more tennis courts and basketball courts	2/12/2021 1:07 PM
13	All over!	2/11/2021 8:49 AM
14	N/A	2/10/2021 10:16 PM
15	All over Antioch	2/10/2021 8:26 PM
16	For newer neighborhoods with younger families and children	2/9/2021 10:56 PM
17	Nowhere. It's too dangerous unless you eliminate cars on roads and move to public transport and bikes only which would be awesome. But, this isn't Europe so people would freak.	2/9/2021 10:07 PM
18	Along all roads	2/9/2021 9:30 PM
19	Not in the flow of heavy traffic. In park settings	2/9/2021 8:47 PM
20	No interest	2/9/2021 7:22 PM
21	Same areas as sidewalks. Need one or the other.	2/9/2021 7:19 PM
22	Bell road, Hamilton Church Road, Rural hill road, Murfreesboro road	2/9/2021 5:21 PM
23	n/a	2/9/2021 5:20 PM
24	All around	2/9/2021 4:30 PM
25	The entire study area	2/9/2021 3:31 PM
26	all along Murfreesboro Pike as long as they are away from traffic. The lanes that are currently there are totally unsafe	2/9/2021 3:03 PM
27	N/A	2/9/2021 2:38 PM
28	Dont need them unless a park is built	2/9/2021 2:32 PM
29	throughout study area	2/9/2021 1:53 PM

30	Na	2/9/2021 1:13 PM
31	down Hobson Pike, Hamilton Church Rd	2/3/2021 12:55 PM
32	Everywhere	1/31/2021 11:49 AM
33	Off the streets!	1/29/2021 4:19 PM
34	Murfreesboro Road and Bell Road	1/28/2021 4:20 PM
35	a large loop down by Hamilton Church Road would be wonderful	1/24/2021 9:10 AM
36	Extend from bell rd/smiths spring up to Murfreesboro pike	1/23/2021 8:44 AM
37	Hamilton church road	1/21/2021 3:42 PM
38	Read #25	1/21/2021 1:34 PM
39	nowhere not safe	1/21/2021 12:43 PM
40	Hamilton Church,,Anderson Dr area	1/20/2021 11:58 PM
41	More family outings	1/20/2021 3:37 PM
42	Not sure	1/19/2021 10:34 PM
43	Southeast side of Murfreesboro and Bell rd	1/19/2021 4:52 PM
44	I wish the bike lanes on M'Boro Pk could be more visible (maybe like they are around Lebanon Pk/Old Hickory Blvd area)	1/19/2021 9:43 AM
45	All along Murfreesboro pike	1/19/2021 1:33 AM
46	Where there are none	1/18/2021 9:28 PM
47	They would not be safe unless a separate sidewalk or trail is developed.	1/18/2021 9:02 PM
48	Old Starwood would be a great park/bike and family center	1/18/2021 9:38 AM
49	The whole stretch	1/17/2021 7:40 PM
50	Everywhere	1/17/2021 7:23 PM
51	Not sure	1/17/2021 5:40 PM
52	Mill Ridge Park area and around the former Hickory Hollow Mall area.	1/17/2021 4:44 PM
53	no where	1/16/2021 11:03 PM
54	Anderson Road connecting to the fitness trail.	1/16/2021 4:51 PM
55	Anywhere	1/16/2021 2:05 PM
56	I'll let the bikers answer that one	1/15/2021 8:20 PM
57	Along the major corridors as well as the arterial roads in the area.	1/15/2021 7:49 PM
58	Everywhere	1/15/2021 6:17 PM
59	The entire proposed area	1/15/2021 11:52 AM
60	We need Bike lanes for the whole area. Safer, much safer lanes on Murfreesboro Road and Bell.	1/14/2021 10:37 AM
61	Everywhere	1/14/2021 10:00 AM
62	Na	1/14/2021 4:40 AM
63	None too busy with a lot of traffic	1/13/2021 1:53 PM
64	Anywhere in the study area	1/13/2021 12:05 PM
65	Anywhere	1/12/2021 10:32 PM
66	Rural Hill to Mt view road	1/12/2021 9:45 PM

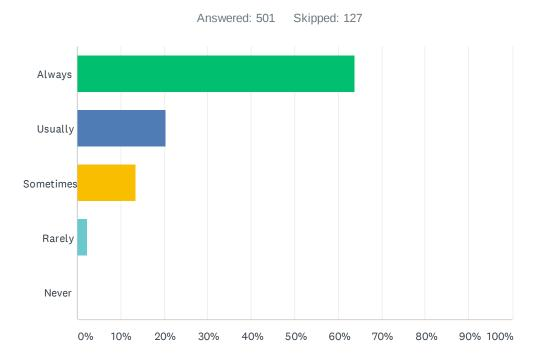
67	Along UNA Antioch towards M'boro pike, Billingsgate	1/12/2021 9:38 PM
68	On all the streets in the survey	1/12/2021 9:37 PM
69	Every where	1/12/2021 9:30 PM
70	Yes	1/12/2021 8:59 PM
71	Down Murfreesboro Road!	1/12/2021 7:13 PM
72	None	1/12/2021 4:13 PM
73	N/A	1/12/2021 2:14 PM
74	I have noticed that bikeways on Gallatin Road, Shelby Park and Lebanon Pike are at time confusing. They don't seem to flow in a way that provides the biker or the car driver fluidity. Also, the bike cones that stick out of the street get hit and it sometimes takes a while to repair leaving them visually unattractive.	1/12/2021 1:47 PM
75	Everywhere	1/12/2021 12:49 PM
76	Not sure	1/12/2021 11:27 AM
77	Around Lake, open spaces/parks. we don't have enough parks where people can bike/ play games like soccer/tag/touch football/ random open spaces.	1/12/2021 11:16 AM
78	Everywhere in Antioch	1/12/2021 10:56 AM
79	Greenways	1/12/2021 9:21 AM
80	N/a	1/12/2021 7:29 AM
81	Not as many bickers as walkers in the area	1/12/2021 6:50 AM
82	It would be hard to say now. Too much tariffs and not enough caring people.	1/12/2021 12:55 AM
83	No more needed.	1/11/2021 11:34 PM
84	No. Traffic is not safe	1/11/2021 11:04 PM
85	From Hobson rd to downtown	1/11/2021 10:49 PM
86	Side streets	1/11/2021 9:58 PM
87	Not sure there are any.	1/11/2021 8:38 PM
88	Everywhere. More options!	1/11/2021 8:34 PM
89	Murfreesboro Road	1/11/2021 8:28 PM
90	The best place for additional bikeways is extending the Bell Rd bike lane to the dam, albeit outside the study area	1/11/2021 6:26 PM
91	n/a	1/11/2021 5:15 PM
92	No where-I hate bikes and bikes where cars go	1/11/2021 4:54 PM
93	N/A	1/11/2021 4:47 PM
94	Most streets	1/11/2021 4:38 PM
95	Don't know; don't care	1/11/2021 3:52 PM
96	Main roads	1/11/2021 3:34 PM
97	Along major corridors.	1/11/2021 2:46 PM
98	Along major roads like Murfreesboro and along major side streets like Una-Antioch Pike.	1/11/2021 2:34 PM
99	I really don't like the mix of bikes in high traffic areas.	1/11/2021 1:38 PM
100	yes	1/11/2021 12:53 PM
101	We don't need additional bikeways - the use of funds demands we focus on needs with greater priorities - road maintenance, traffic law enforcement, signalization - be smart - people dont	1/11/2021 12:24 PM

ride bikes in Nashville like they do in foreign countries - it is a waste of money to build bike lanes, neglect our education system and on top of that raise taxes.

102	Along Murfreesboro Pike and Bell Road. Along Nashboro Blvd. And, it's outside the area, Anderson Rd. from Bell Rd.	1/11/2021 11:47 AM
103	Na	1/11/2021 11:33 AM
104	Too much public money wasted on bike lanes. I just don't see a lot of use on them. Scrap bikeways. Sidewalks are needed as I see people walking on the roadside daily. I DON'T see people biking.	1/11/2021 11:30 AM
105	Would be nice to see bike trail off of road going up bell road to connect with parks along lake. Biking along bell road in that area seems very unsafe	1/11/2021 11:12 AM
106	My View, Hamilton Church, Bell and Murfreesboro Rd.	1/11/2021 10:34 AM
107	along the side roads	1/11/2021 10:33 AM
108	Not sure	1/11/2021 10:24 AM
109	Bell Road, Hamilton Church Road	1/11/2021 9:48 AM
110	N/a	1/11/2021 9:13 AM
111	Whatever you do please don't put up those white bike safety poles like they did on Buchanan street on north Nashvile. They look awful.	1/11/2021 8:42 AM
112	I don't	1/11/2021 8:41 AM
113	I think bikeways should be somewhere AWAY from traffic/highly populated dense vehicle areas.	1/11/2021 8:37 AM
114	Between Mt. View and pin hook rd	1/11/2021 8:31 AM
115	On Mboro rd separated by grass to give distance from vehicles	1/11/2021 8:21 AM
116	N/a	1/11/2021 8:04 AM
117	No, waste of taxpayer dollars. Never see anyone utilizing the lanes already installed.	1/11/2021 7:34 AM
118	There really isn't a spot for a bikeways in the study area.	1/11/2021 7:16 AM
119	someplace away from traffic	1/11/2021 6:28 AM
120	Bell Road	1/11/2021 5:50 AM
121	Extend to lavergne	1/11/2021 5:15 AM
122	There are no bikeways in Antioch that I am aware of, so anywhere would be a start.	1/11/2021 4:45 AM
123	No where	1/11/2021 1:25 AM
124	i don't know	1/11/2021 1:12 AM
125	Where ever there is room. You can't put them on a two way road it's too dangerous.	1/10/2021 11:48 PM
126	On the side streets	1/10/2021 11:43 PM
127	Any place people will use them and Vehicles aren't able to PARK in them. That's unsafe and defeats the purpose to me.	1/10/2021 11:02 PM
128	N?A	1/10/2021 9:55 PM
129	Major roads leading to lake.	1/10/2021 9:32 PM
130	Same as sidewalks. Everywhere	1/10/2021 9:25 PM
131	Only if a greenway is constructed	1/10/2021 9:18 PM
132	Mt view, hamilton church	1/10/2021 8:45 PM
133	Everyone in the neighborhood	1/10/2021 8:44 PM
134	Along the Bell Road and Hamilton Church Road areas	1/10/2021 8:29 PM

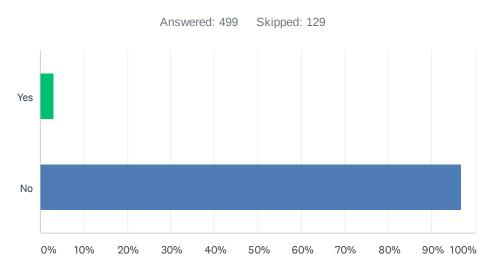
135	Anderson rd	1/10/2021 8:27 PM
136	Smith Springs Road.	1/10/2021 7:56 PM
137	No where	1/10/2021 7:52 PM
138	Anderson Road, Murfreesboro Pike, Nolensville Pike, Hamilton Church Rd	1/10/2021 7:27 PM
139	All the areas currently without one	1/10/2021 7:13 PM
140	Not familiar enough to answer.	1/10/2021 5:36 PM
141	Everywhere	1/10/2021 5:24 PM
142	Everywhere.	1/10/2021 5:11 PM
143	Nashboro Village area.	1/10/2021 5:07 PM
144	Everywhere	1/10/2021 4:15 PM
145	Hamilton Church	1/10/2021 3:04 PM
146	no	1/10/2021 2:39 PM
147	Not recently taken note of bikeways.	1/10/2021 1:36 PM
148	Anywhere to make it easier for people to get where they need to go.	1/10/2021 1:26 PM
149	Streets leading to the library, streets leading to green spaces, major streets leading to shopping plazas.	1/10/2021 1:15 PM
150	No opinion	1/10/2021 1:13 PM
151	In less traffic congested areas	1/10/2021 1:03 PM
152	On all the roads in the area.	1/10/2021 12:04 PM
153	The entire area	1/10/2021 11:34 AM
154	N/a	1/10/2021 2:12 AM
155	Not sure	1/10/2021 12:01 AM
156	Same as #20	1/9/2021 10:34 PM
157	All along Bell and Murfreesboro.	1/9/2021 9:28 PM
158	Along Murfreesboro Road	1/9/2021 7:58 PM
159	Bell road & hickory hollow pkwy	1/9/2021 7:56 PM
160	Side streets leading into the study area	1/9/2021 7:21 PM
161	Anderson and Smith Springs	1/9/2021 7:19 PM
162	Residential areas	1/9/2021 5:34 PM
163	Along all the main roads	1/9/2021 4:23 PM
164	Mufressboro, bell road, mountain view	1/9/2021 3:34 PM
165	Everywhere	1/9/2021 1:50 PM
166	All major roads in this area	1/9/2021 1:09 PM
167	I don't have a preference	1/9/2021 12:45 PM
168	Everywhere. Especially areas where there is almost no shoulder on the road.	1/9/2021 11:04 AM
169	Mossdale Drive, Rural Hill Road, Owensboro Road, Smith Springs Road	1/9/2021 9:31 AM
170	Wherever possible	1/9/2021 8:32 AM
171	Throughout	1/9/2021 7:50 AM

172	Heavily trafficked areas like Murfreesboro Road	1/9/2021 6:47 AM
173	Nowhere	1/9/2021 6:32 AM
174	Hamilton church	1/9/2021 6:24 AM
175	From Edgehill, through Hamilton all the way to Mt. View.	1/9/2021 1:56 AM
176	Everywhere!	1/9/2021 12:15 AM
177	Every block	1/8/2021 11:16 PM
178	Unsure	1/8/2021 10:53 PM
179	Near less busy areas	1/8/2021 10:15 PM
180	Hamilton Church Rd	1/8/2021 10:00 PM
181	Not sure. I don't think I would want to see any additional ones for now. Not until the safety issues mentioned in #25 are handled first.	1/8/2021 9:31 PM
182	I'm not sure.	1/8/2021 9:25 PM
183	bell rd area, Murfreesboro pike	1/8/2021 8:39 PM
184	Everywhere!	1/8/2021 8:01 PM
185	Not on the main road.	1/8/2021 7:15 PM
186	Hamilton church, mt. View	1/8/2021 6:55 PM
187	Murfreesboro Pike, Bell Road, Hamilton Church Road, and Anderson Road.	1/8/2021 6:54 PM
188	Throughout the entire corridor.	1/8/2021 5:32 PM
189	I would LOVE to see bikeways down Anderson all the way to the lake as well as along Smith Springs (not sure if that area will count in this survey).	1/8/2021 5:31 PM
190	Everywhere	1/8/2021 5:25 PM
191	Everywhere	1/8/2021 5:22 PM
192	We need to be worried about the core reason the roads were built in the first place AUTOMOBILES!!! Nobody wants to legitimately bike anywherecome on, who is Starting this crap. Honestly work on car traffic. In all the 20 years I have lived off Harding and Donelson and Murfreesboro pike I have NEVER EVER seen ANYONE on a bike in the existing bike lanesEevveeerrrr!!!	1/8/2021 5:14 PM
193	I don't see ANY.	1/8/2021 5:11 PM
194	Everywhere!	1/8/2021 5:11 PM
195	Not Until bike riders pay for it , we don't need anymore. We buy tags for our cars, bike riders should have to buy tags as well.	1/8/2021 5:10 PM
196	EVERYWHERE YOU CAN POSSIBLY PUT THEM!!!!	1/8/2021 5:04 PM
197	Waste of space and dangerous	1/8/2021 5:02 PM
198	Not sure	1/8/2021 5:02 PM
199	Police	1/8/2021 4:58 PM



ANSWER CHOICES	RESPONSES	
Always	63.87%	320
Usually	20.36%	102
Sometimes	13.37%	67
Rarely	2.40%	12
Never	0.00%	0
TOTAL		501

Q29 Do you have a disability that makes it difficult to move around in the study area?



ANSWER CHOICES	RESPONSES	
Yes	3.21%	16
No	96.79%	483
TOTAL		499

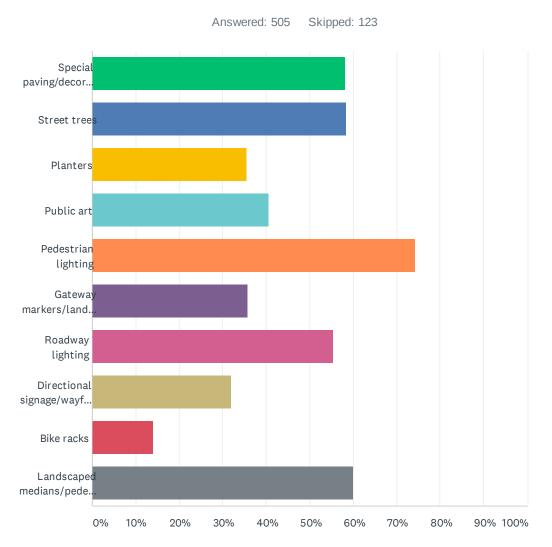
Q30 If you have mobility limitations, what would make it easier for you to move around within the area?

Answered: 67 Skipped: 561

#	RESPONSES	DATE
1	More sidewalks	3/26/2021 12:28 AM
2	N/A	3/25/2021 3:08 PM
3	Police to arrest the people that run four-way stops	3/24/2021 12:00 AM
4	Slower Traffic, more visible traffic signals at Murfreesboro Pk & Hamilton Church Rd	2/13/2021 9:56 PM
5	Na	2/12/2021 1:07 PM
6	N/A	2/10/2021 10:16 PM
7	We Go Bus, or Access Ride	2/9/2021 10:56 PM
8	It's always wise to provide accommodations for residents with disabilities. For example wheelchair accessible sidewalks.	2/9/2021 8:47 PM
9	N/A	2/9/2021 7:22 PM
10	n/a	2/9/2021 5:20 PM
11	No limitation	2/9/2021 2:38 PM
12	Na	2/9/2021 1:13 PM
13	NA	1/24/2021 9:10 AM
14	NA	1/20/2021 11:58 PM
15	No	1/20/2021 3:37 PM
16	Don't have mobility limitations	1/19/2021 10:34 PM
17	N/A	1/18/2021 9:28 PM
18	NA	1/18/2021 8:52 PM
19	Sidewalks and more lighting	1/18/2021 8:07 PM
20	N/a	1/17/2021 5:40 PM
21	Na	1/17/2021 4:44 PM
22	N/A	1/15/2021 8:20 PM
23	I guess charging stations for electric scooters/Segways/etc.	1/15/2021 6:17 PM
24	Sidewalks, crossing buttons for the lights at Hamilton Church and murfreesboro rd with sound due to the fact that me and other residents in the area are blind.	1/15/2021 11:52 AM
25	My husband is blind and we need side walks. He can't walk anywhere it's not safe	1/15/2021 11:08 AM
26	Na	1/14/2021 4:40 AM
27	no	1/13/2021 12:05 PM
28	Sidewalks	1/12/2021 9:45 PM
29	None	1/12/2021 4:13 PM
30	N/A	1/12/2021 2:14 PM

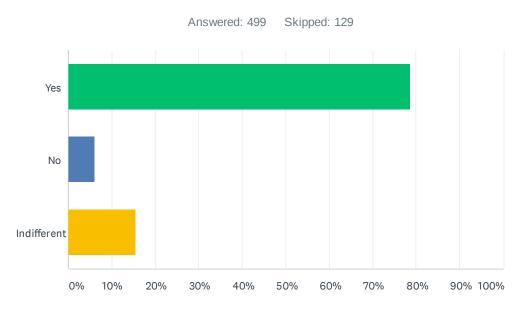
31	I don't have mobility limitations but sidewalks that are not deadends. Clear, safe crosswalks would be nice to have.	1/12/2021 1:47 PM
32	NA	1/12/2021 12:49 PM
33	Im technically disabled, but I have limitations.	1/12/2021 11:16 AM
34	No	1/12/2021 9:21 AM
35	Not sure	1/12/2021 6:50 AM
36	Sidewalks	1/12/2021 1:48 AM
37	no	1/12/2021 1:20 AM
38	N/A	1/11/2021 8:38 PM
39	Na	1/11/2021 6:26 PM
40	n/a	1/11/2021 4:38 PM
41	Nothing	1/11/2021 10:24 AM
42	N/a	1/11/2021 9:13 AM
43	I don't have limitations	1/11/2021 8:31 AM
44	Handicapped parking close to the doors. In some businesses, the handicapped parking is not by the door. It is at the end of the building where the ramp is located. If you are not in	1/11/2021 8:04 AM
45	No	1/11/2021 3:35 AM
46	n/a	1/11/2021 1:25 AM
47	na	1/11/2021 1:12 AM
48	Benches	1/10/2021 11:48 PM
49	Ramps	1/10/2021 8:27 PM
50	Lee's traffic	1/10/2021 7:52 PM
51	A bus service strictly for residents in the area	1/10/2021 7:13 PM
52	N/A	1/10/2021 5:36 PM
53	none	1/10/2021 5:19 PM
54	Na- but speaking for persons with disabilities, I don't see crosswalks in the area and red lights are too far apart.	1/10/2021 5:11 PM
55	N/A	1/10/2021 3:38 PM
56	No	1/10/2021 1:15 PM
57	Na	1/10/2021 12:01 AM
58	N/A	1/9/2021 9:28 PM
59	No mobility problems.	1/9/2021 7:19 PM
60	Better accommodations for people with disabilities.	1/9/2021 1:50 PM
61	This doesn't apply to me	1/9/2021 12:45 PM
62	Wider side walks where people with walkers can pass each other or other people safely.	1/9/2021 9:31 AM
63	N/A	1/9/2021 8:32 AM
64	More handicap accessible sidewalks, parking lots, entrances	1/9/2021 6:07 AM
65	No	1/8/2021 11:16 PM
66	N/a	1/8/2021 7:40 PM
67	Better sidewalk ramps and crossings	1/8/2021 5:22 PM

Q31 Which streetscape elements would benefit the community most if added or upgraded in the study area? Select three.



ANSWER CHOICES	RESPONSES	
Special paving/decorative crosswalks	58.22%	294
Street trees	58.42%	295
Planters	35.64%	180
Public art	40.59%	205
Pedestrian lighting	74.26%	375
Gateway markers/landscaping areas	35.84%	181
Roadway lighting	55.45%	280
Directional signage/wayfinding	32.08%	162
Bike racks	14.06%	71
Landscaped medians/pedestrian refuge islands	60.00%	303
Total Respondents: 505		

Q32 Would you like to see street trees?



ANSWER CHOICES	RESPONSES	
Yes	78.56%	392
No	6.01%	30
Indifferent	15.43%	77
TOTAL		499

Q33 Where would you like to see street trees?

Answered: 240 Skipped: 388

#	RESPONSES	DATE
1	closing to waiting public transportation areas to provide shade & beauty	4/30/2021 12:27 PM
2	All along Murfreesboro road and around the smith springs recreation center to the intersection of Anderson. Around the adjacent shopping areas as well.	3/30/2021 7:45 AM
3	In areas where they wouldn't block traffic sight lines	3/28/2021 4:41 PM
4	not sure	3/25/2021 3:30 PM
5	In the ground	3/24/2021 12:02 AM
6	Wherever they'd fit.	3/21/2021 5:22 PM
7	On the corners	3/19/2021 12:30 PM
8	throughout the study area	3/18/2021 7:01 AM
9	These are essential to our watershed health, human health and for home and shelter for birds and insects. PLEASE ONLY NATIVE hardy trees.	3/2/2021 3:01 PM
10	Along Murfreesboro Pike, Bell Road and the main thoroughfares	2/15/2021 9:51 AM
11	N/A	2/13/2021 9:58 PM
12	Wherever we can put them to increase greenery	2/12/2021 1:10 PM
13	Medians	2/11/2021 8:51 AM
14	All over, especially to replace the trees that were destroyed for new construction	2/10/2021 8:28 PM
15	In a median	2/9/2021 11:01 PM
16	Everywhere	2/9/2021 10:22 PM
17	Everywhere.	2/9/2021 10:10 PM
18	Along the main arteries	2/9/2021 9:32 PM
19	Wherever they are feasible. Trees add elegance and fresh air.	2/9/2021 8:54 PM
20	All over!	2/9/2021 7:27 PM
21	Right at the intersection of Murfreesboro and Bell where the old Krogers parking lot is.	2/9/2021 7:24 PM
22	murfreesboro rd.	2/9/2021 5:21 PM
23	all along that area. I would also like to see more greenspace and to stop all of the additional apartment complexes and housing communities. They've taken away what was once pretty country.	2/9/2021 3:05 PM
24	Anywhere that doesn't impact visibility	2/9/2021 2:46 PM
25	Along bell road and hamilton church etc	2/9/2021 2:33 PM
26	Everywhere	2/9/2021 2:31 PM
27	All along the identified corridor.	2/9/2021 2:06 PM
28	throughout study area	2/9/2021 1:54 PM
29	Spiced through out the area	2/9/2021 1:16 PM
30	Murfreesboro Road	2/9/2021 12:47 PM

31	Everywhere. Shade and oxygen are important	2/3/2021 6:25 PM
32	all along Bell, Murfreesboro Rd, Hamilton Church and Hobson Pike.	2/3/2021 12:58 PM
33	Hamilton, Murfreesboro	1/31/2021 11:50 AM
34	Intersection of Murfreesboro rd and bell. Once you approach this intersection it make you feel you are in the hood. It's the appearance that make you feel uncomfortable. Entering into Brentwood looks nice and clean with the trees, nice buildings, and cleanliness. That is what we need.	1/27/2021 12:31 AM
35	On the sides of Bell Road and Murfreesboro Road, not any medians, there's too much traffic as it is and medians will make the lanes smaller and cause more wrecks.	1/25/2021 9:29 PM
36	All along the street and median! This section is so filled with concrete and parking lots.	1/24/2021 9:26 AM
37	Medians	1/23/2021 8:54 PM
38	Along major intersections	1/23/2021 8:47 AM
39	Anywhere	1/22/2021 2:54 PM
40	Bell Road	1/21/2021 9:20 PM
41	Bell road	1/21/2021 3:45 PM
42	everywhere	1/21/2021 12:45 PM
43	Murfreesboro Rd and Bell Road	1/21/2021 12:03 AM
44	Anywhere and everywhere they can be places.	1/20/2021 8:40 PM
45	Bell Riad	1/20/2021 3:42 PM
46	up and down the street	1/20/2021 12:12 PM
47	Not on Bell Road & Edge O Lake Corner, (blind spot)	1/19/2021 10:40 PM
48	everywhere	1/19/2021 5:46 PM
49	North side of Murfreesboro and bell rd	1/19/2021 4:55 PM
50	Bell Rd	1/19/2021 9:50 AM
51	Anywhere that would not interfere with traffic.	1/19/2021 9:37 AM
52	All along Murfreesboro pike & bell rd	1/19/2021 1:35 AM
53	Everywhere	1/18/2021 9:29 PM
54	roadside	1/18/2021 9:28 PM
55	Murfreesboro rd and bell rd	1/18/2021 8:53 PM
56	Anywhere along murfreesboro pk . The main intersection is nothing but pavement and older ratty looking businesses. Doesn't seem safe currently	1/18/2021 7:47 PM
57	Between Rural Hill Road and Hamilton Crossing. Especially at intersection of M'boro Road and Bell Road!	1/18/2021 10:57 AM
58	On Murfreesboro road	1/18/2021 9:41 AM
59	Everywhere!	1/17/2021 8:32 PM
60	Main intersections along the entire study area	1/17/2021 7:29 PM
61	Everywhere	1/17/2021 5:41 PM
62	Bell Rd from Mt View to I-24, Crossings Blvd and Mt View Rd by the mall area	1/17/2021 4:48 PM
63	Murfreesboro pike north and south of bell	1/17/2021 3:00 AM
64	Everywhere	1/16/2021 2:07 PM
65	Sporadically placed along the street side	1/15/2021 8:25 PM

66	Definitely along Murfreesboro Pike.	1/15/2021 7:54 PM
67	Up/down Murfreesboro rd	1/15/2021 4:33 PM
68	Along the road of the entire proposed area	1/15/2021 11:57 AM
69	I would love to see as many as possible	1/15/2021 11:13 AM
70	Along Murfreesboro Road	1/14/2021 7:13 PM
71	Everywhere there's an available spot	1/14/2021 10:03 AM
72	Money is needed elsewhere	1/14/2021 8:29 AM
73	Along Murfreesboro Rd, along Bell Rd., along Hamilton Church.	1/14/2021 4:42 AM
74	Murfreesboro Pike, Hamilton church Rd, and bell Road	1/13/2021 5:29 PM
75	Everywhere, there are not enough trees as it is.	1/13/2021 2:11 PM
76	Anywhere you can put them. They are beneficial to people and wildlife. They make an area look nicer.	1/13/2021 2:01 PM
77	In front of retail space to block out eyesores of unkept buildings.	1/13/2021 1:55 PM
78	side streets and medians	1/13/2021 1:41 PM
79	Murfreesboro road and Morris Gentry Blvd. Bell road and Morris Gentry Blvd.	1/13/2021 12:07 PM
30	Along Murfreesboro road / Hamilton Church	1/13/2021 10:19 AM
31	Murfreesboro Pk	1/13/2021 7:20 AM
32	sids of road, if feasible median strips	1/12/2021 9:57 PM
33	Not in the middle of the median	1/12/2021 9:48 PM
34	Along M'boro pike	1/12/2021 9:42 PM
35	Along all the roads	1/12/2021 9:39 PM
36	On Cane Ridge Roade	1/12/2021 7:14 PM
37	They would be lovely everywhere	1/12/2021 6:51 PM
38	Literally everywhere	1/12/2021 5:39 PM
39	Up and down the road	1/12/2021 4:15 PM
90	We don't have any preferences. However, I would suggest planting SEVERAL trees and shrubbery to soften the hard scape of the businesses along Murfreesboro Pike. You have a great opportunity to drive the identity of the area and maintain that look going forward	1/12/2021 2:15 PM
91	Placed throughout Murfreesboro Road. The existing trees on Bell and Hamilton Church need to be cleaned up along with land areas.	1/12/2021 1:50 PM
)2	Areas need to be cleaned out, grass cut regularly	1/12/2021 12:52 PM
93	MBORO RD	1/12/2021 12:50 PM
94	On main roads	1/12/2021 11:28 AM
95	everywhere. They will create SHADE that is badly needed in this area. cool off surface temps of streets and roads. Trees that are allowed to grow large and old always improve the look and feel of a neighborhood. LARGE OLD TREES- priceless.	1/12/2021 11:22 AM
96	Bell Rd	1/12/2021 10:58 AM
97	Every street	1/12/2021 9:12 AM
98	Everywhere	1/12/2021 8:51 AM
99	Not sure	1/12/2021 7:30 AM
L00	Only if maintained. There is too much over growth in the area	1/12/2021 6:54 AM

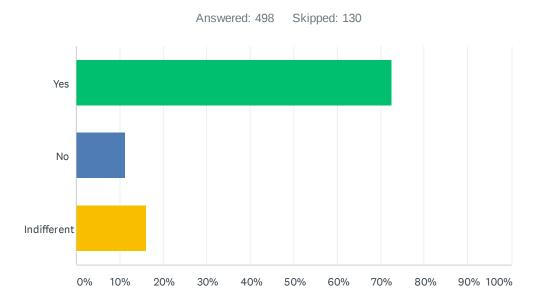
101	Every where	1/12/2021 6:27 AM
102	Bell rd	1/12/2021 2:39 AM
103	Entire area	1/12/2021 1:24 AM
104	Designated design areas.	1/11/2021 11:38 PM
105	Wherever possible	1/11/2021 10:51 PM
106	Just make it better and beautiful	1/11/2021 10:00 PM
107	Along the mom and pop shops street fronts.	1/11/2021 8:45 PM
108	The entire corridor	1/11/2021 8:43 PM
109	Not at intersection it make it hard to see.	1/11/2021 8:37 PM
110	Bell Road	1/11/2021 8:34 PM
111	Anywhere we can put them	1/11/2021 7:48 PM
112	spaced appropriately distanced so as not to obscure local businesses ability to display signage and advertising for services and goods.	1/11/2021 5:18 PM
113	Any place feasible.	1/11/2021 4:40 PM
114	Anywhere you can get them would be great.	1/11/2021 3:55 PM
115	Any where they can be placed. Would make Antioch look better and not so run down/dirty.	1/11/2021 3:51 PM
116	No where- blocks view for traffic	1/11/2021 3:35 PM
117	Wherever there is space to put them where they will grow and not impede sight lines for motorists.	1/11/2021 2:49 PM
118	Approaching major intersections	1/11/2021 1:57 PM
119	Along Hamilton Church and Murfreesboro Roads	1/11/2021 1:51 PM
120	Throughout the entire area.	1/11/2021 1:39 PM
121	everywhere possible	1/11/2021 12:54 PM
122	Honestly, anywhere it's feasible to place them to enhance curb appeal. Hamilton Road intersection could def use some cleaning, brush removal and just general care.	1/11/2021 12:38 PM
123	question #31 required an answer, but did not offer me an option that i would choose - you should disregard my answers to that question - invalid format on your part. We don't need trees on the street - no one takes care of the trees, they block visibility for drivers, they present obstacles for folks looking for a business such as a physician or lawyer, insurance company, etc. No trees in the street.	1/11/2021 12:32 PM
124	Around the more densely developed areas they would soften the visuals. In some places trees would not be practical, but hedges would be nice. Those would require more maintenance, but perhaps a merchant improvement tax or something similar could allow that.	1/11/2021 11:56 AM
125	Ok Murfreesboro road and bell rd also by Publix	1/11/2021 11:34 AM
L26	Once you have trees you have to maintain them. I vote no on trees.	1/11/2021 11:32 AM
127	Intersection of bell/Murfreesboro road	1/11/2021 11:29 AM
128	Although trees would look nice, for the speed people drive in the area I think it would decrease visibility of any pedestrians walking and would be more dangerous	1/11/2021 11:16 AM
129	All areas of the study	1/11/2021 10:37 AM
L30	along Murfreesboro Pike and Bell Road	1/11/2021 10:35 AM
131	Neighborhoods	1/11/2021 10:25 AM
132	Bell Road	1/11/2021 10:20 AM

133	Murfreesboro Road, Bell Road	1/11/2021 9:50 AM
134	Everywhere	1/11/2021 9:14 AM
135	Wherever they can mature/grow/thrive and would be suitable.	1/11/2021 8:38 AM
136	Along murfreesboro pike	1/11/2021 8:26 AM
137	As long as they don't take away any lanes, including the middle lane, I don't care.	1/11/2021 8:08 AM
138	medians	1/11/2021 7:51 AM
139	In as many areas as is possible. HOWEVER, THE SPACES OWNED BY THE CITY ARE RARELY GROOMED AND LOOK LIKE CRAP MOST OF THE GROWING SEASON. THEY ARE ALSO TRASHED BY THE LOCAL RESIDENTS.	1/11/2021 7:42 AM
140	roadside	1/11/2021 7:13 AM
141	anywhere	1/11/2021 6:30 AM
142	Murfreesboro Rd is particularly in need of some greenery.	1/11/2021 5:52 AM
143	Dividing the lanes. Similar to the Cool Springs area.	1/11/2021 3:37 AM
144	along murfreesboro and bell rd	1/11/2021 1:13 AM
145	Everywhere and trash receptricals.	1/10/2021 11:51 PM
146	Mainly at the intersection of Murfreesboro/Bell Road. It's so bland, commercial and very run down looking. Trees would liven it up.	1/10/2021 11:46 PM
147	As many places as possible	1/10/2021 10:31 PM
148	Where ever they could safely be placed.	1/10/2021 10:14 PM
149	Everywhere	1/10/2021 10:13 PM
150	Anywhere possible	1/10/2021 9:57 PM
151	On all major roads	1/10/2021 9:35 PM
152	In places where they are most convenient	1/10/2021 9:27 PM
153	Anywhere!	1/10/2021 9:16 PM
154	Everywhere	1/10/2021 8:57 PM
155	No where. The city can barely take proper care of what they have	1/10/2021 8:49 PM
156	Murfreesboro rd	1/10/2021 8:46 PM
157	Along Bell Road, murfreesboro road, and Hamilton Church Road	1/10/2021 8:33 PM
158	?	1/10/2021 8:28 PM
159	Don't do it like you did on Nolensville Rd between Thompson and 440. Trees are nice, but traffic flow and VISION of traffic is more important	1/10/2021 8:18 PM
160	All over!	1/10/2021 7:55 PM
161	Murfreesboro Pike, Bell Road, Nolensville Pike, Anderson Road, Hamilton Church Road, Stewarts Ferry Pike	1/10/2021 7:31 PM
162	Street trees could be a safety issue if not attended.	1/10/2021 7:15 PM
163	Down murfreesboro pike	1/10/2021 7:03 PM
164	All along Murfreesboro and Bell Rd	1/10/2021 6:41 PM
165	All over	1/10/2021 6:02 PM
166	Not sure - just make it look better	1/10/2021 5:40 PM
167	Don't know	1/10/2021 5:22 PM

168	Everywhere	1/10/2021 5:17 PM
169	Anywhere they'd fit!	1/10/2021 5:13 PM
170	Everywhere	1/10/2021 5:08 PM
171	wherever possible	1/10/2021 5:00 PM
172	Along side sidewalks	1/10/2021 4:50 PM
173	Along bell to murfreesboro and down murfreesboro to Pin Hook (still Davidson county)	1/10/2021 4:17 PM
174	All of Antioch	1/10/2021 3:38 PM
175	Wherever looks good	1/10/2021 3:09 PM
176	Everywhere	1/10/2021 2:40 PM
177	Spaced out all along Murfreesboro Pk.	1/10/2021 1:50 PM
178	Anywhere they can plant	1/10/2021 1:29 PM
179	Along the major streets, in parks, near schools and medical plazas	1/10/2021 1:22 PM
180	On any street. They help the environment.	1/10/2021 1:14 PM
181	Anywhere possible!	1/10/2021 12:58 PM
182	Not sure if it would be safe on Murfreesboro Rd although it would be pleasing to the eye	1/10/2021 12:51 PM
183	Short, well spaced trees in the median to prevent illegal u-turns in the middle of the road.	1/10/2021 12:23 PM
184	Entire area	1/10/2021 11:38 AM
185	Intersections	1/10/2021 2:14 AM
186	As many places as we can.	1/10/2021 12:03 AM
187	Medians	1/9/2021 10:00 PM
188	Everywhere! You can't have too many! Tired of them being torn down for more concrete.	1/9/2021 9:37 PM
189	Mboro Rd and Bell Rd	1/9/2021 8:55 PM
190	Along and through the business parking areas	1/9/2021 8:01 PM
191	Everywhere possible	1/9/2021 7:51 PM
192	Trees can reduce lighting and make it easier for those with criminal intent to hide.	1/9/2021 7:26 PM
193	Along Bell, Murfreesboro, Hamilton Church,	1/9/2021 6:02 PM
194	Everywhere	1/9/2021 5:36 PM
195	Murfreesboro and Bell	1/9/2021 4:24 PM
196	Survey area	1/9/2021 3:36 PM
197	Everywhere	1/9/2021 2:11 PM
198	All over	1/9/2021 12:48 PM
199	The are already trees. It needs trash pick up & a way to get the homeless employed so they don't stand on street corners impeding traffic and almost getting hurt.	1/9/2021 12:48 PM
200	Everywhere possible	1/9/2021 12:16 PM
201	Everywhere	1/9/2021 11:34 AM
202	Murfreesboro pike	1/9/2021 11:05 AM
203	All along the corridor	1/9/2021 10:37 AM
204	Owensboro Drive, Smith Springs Road if it were wider, Anderson Road	1/9/2021 9:34 AM
205	Wherever possible	1/9/2021 8:33 AM

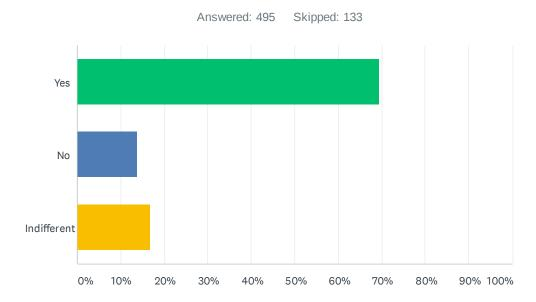
206	Throughout	1/9/2021 7:51 AM
207	The intersection of Bell and Murfreesboro Road. There's too much pavement. People trying to	1/9/2021 6:50 AM
201	cross could really use shade during the hottest times of the year	10/2022 0.00 / 10/
208	All through the study areas	1/9/2021 6:35 AM
209	Hamilton church	1/9/2021 6:25 AM
210	Beautification along Murfreesboro rd starting at the Airport down through to the county line is needed. Street trees through the residential parts of the corridor would be welcome.	1/9/2021 2:00 AM
211	In a place that doesn't block the view of oncoming traffic when you're trying to get out of a parking lot or turn right from a side street.	1/9/2021 12:22 AM
212	Everywhere!	1/9/2021 12:16 AM
213	Every street.	1/8/2021 11:17 PM
214	Anywhere	1/8/2021 10:50 PM
215	Natives	1/8/2021 10:18 PM
216	All around study area	1/8/2021 10:17 PM
217	Murfreesboro Rd andBell Rd	1/8/2021 10:03 PM
218	Along all of Bell Rd. Along all of Murfreesboro Rd.	1/8/2021 9:32 PM
219	Intersection of Bell and Murfreesboro and down Bell Rd	1/8/2021 9:30 PM
220	Up and down the streets. The more the better.	1/8/2021 9:15 PM
221	everywhere	1/8/2021 8:53 PM
222	Murfreesboro Rd and Bell Rds	1/8/2021 8:40 PM
223	All over, I think they are cool.	1/8/2021 8:27 PM
224	Along the road to block buildings from view. And in the median.	1/8/2021 7:16 PM
225	Wherever possible	1/8/2021 6:44 PM
226	Every where they are possible	1/8/2021 6:19 PM
227	Murfreesboro Pike definitely needs them. The more, the better.	1/8/2021 6:02 PM
228	Along Bell Road and Murfreesboro Road	1/8/2021 5:40 PM
229	Everywhere that they're able to be planted.	1/8/2021 5:33 PM
230	Everywhere we can help one	1/8/2021 5:26 PM
231	The whole area could.use some greening	1/8/2021 5:26 PM
232	Anywhere available.	1/8/2021 5:23 PM
233	They are a waste. They get plantednobody EVER cares for them and they die. Waste of money. OR they get to begbecome a problem then have to be removed at tax payer expense. Nobody needs more obstacles on the edge of the streets to kill themselves on then their car inadvertently runs off the roadway just a bad idea altogether	1/8/2021 5:21 PM
234	Anywhere! I'm a huge fan of more trees	1/8/2021 5:16 PM
235	Away from the street so they don't block the view.	1/8/2021 5:14 PM
236	Medians and on the sides of the road.	1/8/2021 5:13 PM
237	Everywhere	1/8/2021 5:13 PM
238	EVERYWHERE YOU CAN POSSIBLY PUT THEM!!!!	1/8/2021 5:07 PM
239	No preference	1/8/2021 5:03 PM
240	Corridors	1/8/2021 4:59 PM

Q34 Would you like to see landscaped medians along Murfreesboro Pike?



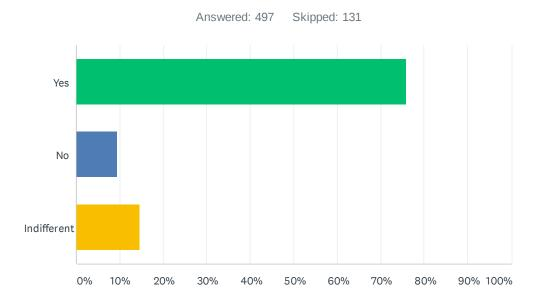
ANSWER CHOICES	RESPONSES	
Yes	72.69% 362	2
No	11.24% 56	3
Indifferent	16.06% 80)
TOTAL	498	3

Q35 Would you like to see landscaped medians along Bell Road?



ANSWER CHOICES	RESPONSES	
Yes	69.49% 34	4
No	13.74% 64	8
Indifferent	16.77% 83	3
TOTAL	49	5

Q36 Would you like to see a small park in the study area?



ANSWER CHOICES	RESPONSES	
Yes	75.86%	377
No	9.46%	47
Indifferent	14.69%	73
TOTAL		497

Q37 Where would you like to see a small park?

Answered: 222 Skipped: 406

#	RESPONSES	DATE
1	Close to the Southeast Library - with Tennis Courts & kid friendly playground/skateboarding -	4/30/2021 12:27 PM
2	Around Hamilton church rd area There are large swaths of land on each corner at that intersection. Having a small park across from the church that people can bike and walk to if all of the infrastructure upgrades are done for sidewalks and bike lanes.	3/30/2021 7:45 AM
3	Not sure	3/28/2021 4:41 PM
4	not sure	3/25/2021 3:30 PM
5	Corner of edge o lake dr. & Murfreesboro pike.	3/25/2021 2:52 PM
6	Would it be safe to be in in this area without getting mugged	3/24/2021 12:02 AM
7	I don't know where, but it would be nice to have an actual park nearby.	3/21/2021 5:22 PM
8	Near the corner of Murfreesboro Road and Bell	3/19/2021 12:30 PM
9	Bell & Murfreesboro	3/18/2021 7:01 AM
10	Safe location	2/15/2021 9:51 AM
11	no where, I think would encourage homeless activity	2/13/2021 9:58 PM
12	Doesn't matter on location	2/11/2021 8:51 AM
13	Anywhere	2/9/2021 11:19 PM
14	In the larger subdivisions	2/9/2021 11:01 PM
15	Ban Wal-mart and put one there. Otherwise, put a park at the Bell Rd intersection with elevated crosswalks.	2/9/2021 10:10 PM
16	Unsure	2/9/2021 9:32 PM
17	Someplace that sits back away from heavy traffic.	2/9/2021 8:54 PM
18	Not sure	2/9/2021 7:27 PM
19	Near Ezell Harding, and on Rice Road at the cemetery, and near one of the cemeteries such as on Hamilton Church.	2/9/2021 7:24 PM
20	Hamilton Church Road area	2/9/2021 5:22 PM
21	idk	2/9/2021 5:21 PM
22	Close to Hamilton church	2/9/2021 3:34 PM
23	At this point I don't feel safe enough in Antioch to go anywhere.	2/9/2021 2:46 PM
24	skate board park	2/9/2021 1:54 PM
25	Somewhere around Hamilton Church easily accessible by the road	2/9/2021 1:16 PM
26	some of the dead retail space along the corridor. Move all vendors to one retails space and use the empty space for park/green space.	2/3/2021 12:58 PM
27	Near Hamilton	1/31/2021 11:50 AM
28	In the Apartment complexes for the residents children	1/25/2021 9:29 PM
29	Murfreesboro and Forest View Drive, behind CVS	1/24/2021 9:26 AM
30	Where old Kmart is or near hickory hollow area. A dog park would be awesome.	1/23/2021 8:47 AM

31	Somewhere close to all the pats and the kipper achool	1/22/2021 2:54 PM
32	Mall Area	1/21/2021 9:20 PM
33	In the more residential areas so probably closer to Hamilton Church Rd	1/21/2021 7:25 PM
34	Somewhere near Bell Road and Murfressboro Road	1/21/2021 1:35 PM
35	starwood	1/21/2021 12:45 PM
36	Murfreesboro Rd ,Bell Rd area,,,,Hamilton Church, Murfreesboro Rd area	1/21/2021 12:03 AM
37	A dog park would be great with a nice walking trail.	1/20/2021 7:43 PM
38	Where one could be approved	1/20/2021 3:42 PM
39	on murfreesboro road	1/20/2021 12:12 PM
40	anywhere	1/19/2021 5:46 PM
41	Northwest side Murfreesboro and bell rd	1/19/2021 4:55 PM
42	Where the checkers was built but never opened.	1/19/2021 1:53 PM
43	somewhere near Hamilton Church?	1/19/2021 9:50 AM
44	Anywhere	1/19/2021 1:35 AM
45	I can't say for sure but they're needs to be one	1/18/2021 9:29 PM
46	Any vacant lot	1/18/2021 9:28 PM
47	Doesn't matter	1/18/2021 8:53 PM
48	In the parking lot behind Krystal	1/18/2021 7:47 PM
49	no idea	1/18/2021 4:50 PM
50	Maybe a dog park, playground, green space in the land in front of the Walmart and next to the Walgreens at Hamilton Crossing? Don't care where specifically as long as it is safe and well maintained.	1/18/2021 10:57 AM
51	Old Starwood	1/18/2021 9:41 AM
52	Closer to Hamilton church	1/17/2021 8:35 PM
53	If you make a park the homeless with stay in it and no one will use it.	1/17/2021 8:32 PM
54	I'm not sure where, but I would love to see a small park and more green space and less apartments buildings being thrown up. More single family homes, green spaces, and sidewalks would definitely bring my family outside more to enjoy the space.	1/17/2021 7:29 PM
55	Near Hamilton Church Rd intersection.	1/17/2021 7:28 PM
56	Anywhere	1/17/2021 5:41 PM
57	I am indifferent about the landscape median as the homeless and street beggers destroy them.	1/17/2021 4:48 PM
58	Near the study area, but not necessarily in the high vehicular traffic study area.	1/16/2021 4:53 PM
59	As many places as pissible	1/16/2021 2:07 PM
60	In one of the many mall areas	1/15/2021 8:25 PM
61	Near Hamilton Church Rd	1/15/2021 7:54 PM
62	Dunt know	1/15/2021 4:33 PM
63	Northeast side of Hamilton Church and murfreesboro rd	1/15/2021 11:57 AM
64	Anywhere one can be made	1/15/2021 11:13 AM
65	I'd like a dog park near Walmart	1/14/2021 7:13 PM
66	Close to Hamilton Crossing	1/14/2021 5:12 PM

67	?	1/14/2021 10:41 AM
68	Across the street from Walmart on Hamilton church or across Murfreesboro rd from Walmart.	1/14/2021 10:03 AM
69	Gentry Blvd.	1/14/2021 4:42 AM
70	Any space that is an open green space.	1/13/2021 2:11 PM
71	Anywhere. A park would be amazing to the citizens that live in the area and nearby.	1/13/2021 2:01 PM
72	anywhere in study area	1/13/2021 12:07 PM
73	Hamilton Church/Murfreesboro Rd area	1/13/2021 10:19 AM
74	In the Murfreesboro Hamilton Church area	1/13/2021 7:20 AM
75	Between Bell Road and Hamilton Church	1/12/2021 9:57 PM
76	Mall area	1/12/2021 9:48 PM
77	On M'bor Pike between UNA Antioch and Hamilton Rd	1/12/2021 9:42 PM
78	Murfreesboros rd	1/12/2021 9:39 PM
79	In these areas!	1/12/2021 7:14 PM
80	A park in the area will just bring more homeless, trash and trouble. We can't have nice things.	1/12/2021 6:51 PM
81	Anywhere, but must be policed	1/12/2021 5:39 PM
82	by the fire station	1/12/2021 3:20 PM
83	N/A	1/12/2021 2:15 PM
84	They are not safe	1/12/2021 12:52 PM
85	AT MBORO BELL INTERSECTION WHERE BIG PARKING LOT IS	1/12/2021 12:50 PM
86	Not sure	1/12/2021 11:28 AM
87	along Anderson Rd, along Bell Rd, between neighborhoods.	1/12/2021 11:22 AM
88	Both places	1/12/2021 10:58 AM
89	Murfreesboro and bell	1/12/2021 9:12 AM
90	Not sure where you can add one	1/12/2021 7:30 AM
91	Not sure	1/12/2021 6:54 AM
92	In lot behind Krystal	1/12/2021 2:39 AM
93	Hobson Pike/Murfreesboro Road Hamilton Church/Murfreesboro Edge 'O Lake/Murfreesboro	1/11/2021 11:38 PM
94	Bell rd	1/11/2021 10:51 PM
95	Where ever it would have the least impact on local businesses. Possibly at the intersection of bell and murfreesboro.	1/11/2021 8:45 PM
96	Any place that's safe.	1/11/2021 8:37 PM
97	Old Starwood Property. Murfreesboro Road and Hobson Pike	1/11/2021 8:34 PM
98	I'd love to see many small parks	1/11/2021 7:48 PM
99	Near Hamilton church/Mboro road	1/11/2021 7:11 PM
100	Any small park in this area needs to take into consideration the number of homeless and panhandlers in the area. I would like the city to do more to help them but a small park in this area would quickly be overrun with litter and not family friendly.	1/11/2021 6:28 PM
101	I defer to residents of the area.	1/11/2021 5:18 PM
102	Any place decrepit or abandoned structures exist.	1/11/2021 4:40 PM

103	Around the firehouse	1/11/2021 4:34 PM
104	Go back to landscaped medians issue; who cares about small park. You need to divide the roads from all the dang apartments you're building. So when people go into work, there's direct traffic flows. Now: you have to dodge cars left and right just to get to work. And don't even mention after work!!! People are crazy drivers here and don't give a DAMN about nobody but themselves.	1/11/2021 3:55 PM
105	Remove the buildings that never opened on Murfreesboro Pike (Checker's and Taco space). Looks horrible.	1/11/2021 3:51 PM
106	Anywhere in area	1/11/2021 3:18 PM
107	I don't know where there is room for a park, although I'd like to see one.	1/11/2021 2:49 PM
108	Make it part of the new police station at the old K-Mart site.	1/11/2021 2:37 PM
109	Maybe in sight of the power lines where nothing currently is built.	1/11/2021 1:51 PM
110	Rural Hill area perhaps?	1/11/2021 12:38 PM
111	Murf pk was once a blvd, with a grassed median, lined with trees - the county/city plowed it up and paved it because no one wanted to take care of it - the area has adequate public green space and can't take care of it - especially with the proximity of Percy Priest Lake. Save the money - spend it on the schools, existing roadways, signals - enforce the traffic laws. Save MONEY! lower taxes.	1/11/2021 12:32 PM
112	Anywhere safe and more quiet	1/11/2021 12:25 PM
113	Improving the area will require massive changes and dislocations of homes and businesses. Until I see what that would look like, it's difficult to say where it should be. Vehicle ingress and egress needs significant work to make it easier and less dangerous to drive.	1/11/2021 11:56 AM
114	We can't have on till the homeless situation is taken care of.	1/11/2021 11:34 AM
115	Nowhere. We can't maintain our road sides and medians now.	1/11/2021 11:32 AM
116	Where there are green spaces now labeled for development.	1/11/2021 10:37 AM
117	The old Starwood property	1/11/2021 10:35 AM
118	At the lake area	1/11/2021 10:25 AM
119	Not sure	1/11/2021 10:20 AM
120	Anywhere	1/11/2021 9:14 AM
121	I fear any greenways will attract trash and homeless takeover	1/11/2021 8:43 AM
122	Wherever it's safe and appropriate.	1/11/2021 8:38 AM
123	Where you can fit one	1/11/2021 8:32 AM
124	Closer to Hamilton church road	1/11/2021 8:26 AM
125	Some where that would be safe.	1/11/2021 8:08 AM
126	Let's clean up the area first. Put public areas on a scheduled maintenance schedule. Then we can talk about parks.	1/11/2021 7:42 AM
127	Don't want to see a "Drug" park	1/11/2021 7:17 AM
128	Wherever they're is available land.	1/11/2021 4:47 AM
129	Not sure.	1/11/2021 3:37 AM
130	either along murfreesboro rd or bell rd	1/11/2021 1:13 AM
131	Hamilton church and mp	1/10/2021 11:51 PM
132	Around the Rural Hill area	1/10/2021 11:46 PM
133	We have parks. They just need to be policed maintained and preserved. But we are told there's NO Budget for this.	1/10/2021 11:11 PM

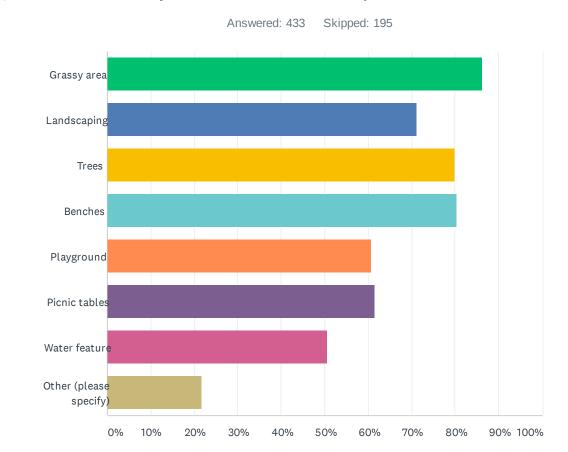
134	Anywhere it would fit	1/10/2021 10:31 PM
135	Near Rural Hill Rd.	1/10/2021 9:57 PM
136	Near Rural Hill Road	1/10/2021 9:35 PM
137	Unsure	1/10/2021 9:19 PM
138	Maybe where starwood amphitheatre used to be?	1/10/2021 9:16 PM
139	Murfreesboro Rd at Hamilton Church	1/10/2021 9:12 PM
140	The city can barely properly care for the parks they have.	1/10/2021 8:49 PM
141	Hamilton church	1/10/2021 8:46 PM
142	Murfreesboro Road and Bell Road	1/10/2021 8:33 PM
143	No	1/10/2021 8:28 PM
144	Bell road , Murfreesboro Rd	1/10/2021 7:55 PM
145	Near Starbucks on Murfreesboro Pike or off Anderson Road near the lake	1/10/2021 7:31 PM
146	I will go with the majority vote	1/10/2021 7:15 PM
147	Too dangerous would jus t.f give crime more opportunities	1/10/2021 7:03 PM
148	Anywhere with access to basketball, similar to cane ridge park	1/10/2021 6:02 PM
149	Don't really know the streets - haven't lived here too long & stay at home a lot during this pandemic.	1/10/2021 5:40 PM
150	Anywhere	1/10/2021 5:24 PM
151	Rural Hill Rd.	1/10/2021 5:22 PM
152	neighborhoods	1/10/2021 5:20 PM
153	Anywhere	1/10/2021 5:17 PM
154	Somewhere in the vacant space near the intersection of bell road and murfeeesboro pike where it's particularly congested with traffic. It doesn't feel pedestrian safe at all- it's a very driving-oriented place at this time.	1/10/2021 5:13 PM
155	Hamilton Church area	1/10/2021 5:08 PM
156	Unsure	1/10/2021 4:50 PM
157	They should open open up a recreation center with a dog park and nice picnic area. Hamilton Church Recreation Center.	1/10/2021 4:48 PM
158	Hamilton church	1/10/2021 4:26 PM
159	Near Hamilton church	1/10/2021 4:17 PM
160	Anywhere in the study are or this in general. There simply aren't enough trees, grass or parks.	1/10/2021 3:38 PM
161	Priest Lake Plaza	1/10/2021 3:09 PM
162	who knows, they will just find it destroy it and do drugs etc.	1/10/2021 2:40 PM
163	Actually not exactly in this area, but use the old Starwood property a park.	1/10/2021 1:50 PM
164	If business could be effectively relocated the v-shape space at Rural HIII and Murfreesboro Pk (current location of Mapco and Easy Pawn) may be good. Alternatively, corner of Murfreesboro and Forest View Dr (current location of CVS) or corner of Murfreesboro and Hamilton Church across from the church.	1/10/2021 1:47 PM
165	Anywhere we could have one!, we need beautification in our town. We have such a bad reputation and it makes the residents feel like who cares? I know we will need parks patrolled also but we need that everywhere DESPERATELY!!	1/10/2021 1:33 PM
166	Near schools and large apartment complexes	1/10/2021 1:22 PM

Around the waterways : Somewhere near the former K-mart area. : Unsure : Not sure : Hamilton church area : Bell road : Anyplace in the areas that are mentioned : Murfreesboro and Hamilton Church or at Rural Hill maybe. : Corner of Bell Rd and Murfreesboro Rd? : Unsure : Near the stretch of Murfreesboro Road and Hamilton Church : Hamilton Church at Murfreesboro rd, :	1/10/2021 1:14 PM 1/10/2021 1:05 PM 1/10/2021 12:58 PM 1/10/2021 12:23 PM 1/10/2021 12:05 PM 1/10/2021 11:38 AM 1/9/2021 10:37 PM 1/9/2021 9:37 PM 1/9/2021 8:55 PM 1/9/2021 8:55 PM 1/9/2021 8:54 PM 1/9/2021 8:01 PM
Somewhere near the former K-mart area. Unsure Not sure Hamilton church area Bell road Anyplace in the areas that are mentioned Murfreesboro and Hamilton Church or at Rural Hill maybe. Corner of Bell Rd and Murfreesboro Rd? Unsure Near the stretch of Murfreesboro Road and Hamilton Church Hamilton Church at Murfreesboro rd,	1/10/2021 12:58 PM 1/10/2021 12:23 PM 1/10/2021 12:05 PM 1/10/2021 11:38 AM 1/9/2021 10:37 PM 1/9/2021 0:00 PM 1/9/2021 9:37 PM 1/9/2021 8:55 PM 1/9/2021 8:55 PM 1/9/2021 8:54 PM
Unsure Image: State of the stretch of Murfreesboro rd, Not sure Image: State of the stretch of Murfreesboro rd,	1/10/2021 12:23 PM 1/10/2021 12:05 PM 1/10/2021 11:38 AM 1/9/2021 10:37 PM 1/9/2021 10:00 PM 1/9/2021 9:37 PM 1/9/2021 8:55 PM 1/9/2021 8:54 PM 1/9/2021 8:01 PM
Not sure Image: Selection of the area Hamilton church area Image: Selection of the areas that are mentioned Anyplace in the areas that are mentioned Image: Selection of the areas that are mentioned Murfreesboro and Hamilton Church or at Rural Hill maybe. Image: Selection of the areas that are mentioned Corner of Bell Rd and Murfreesboro Rd? Image: Selection of the areas the areas that are mentioned Unsure Image: Selection of the areas the ar	1/10/2021 12:05 PM 1/10/2021 11:38 AM 1/9/2021 10:37 PM 1/9/2021 10:00 PM 1/9/2021 9:37 PM 1/9/2021 8:55 PM 1/9/2021 8:55 PM 1/9/2021 8:54 PM 1/9/2021 8:01 PM
Hamilton church areaBell roadAnyplace in the areas that are mentionedMurfreesboro and Hamilton Church or at Rural Hill maybe.Corner of Bell Rd and Murfreesboro Rd?UnsureNear the stretch of Murfreesboro Road and Hamilton ChurchHamilton Church at Murfreesboro rd,	1/10/2021 11:38 AM 1/9/2021 10:37 PM 1/9/2021 10:00 PM 1/9/2021 9:37 PM 1/9/2021 8:55 PM 1/9/2021 8:54 PM 1/9/2021 8:01 PM
Bell roadAnyplace in the areas that are mentionedMurfreesboro and Hamilton Church or at Rural Hill maybe.Corner of Bell Rd and Murfreesboro Rd?UnsureNear the stretch of Murfreesboro Road and Hamilton ChurchHamilton Church at Murfreesboro rd,	1/9/2021 10:37 PM 1/9/2021 10:00 PM 1/9/2021 9:37 PM 1/9/2021 8:55 PM 1/9/2021 8:54 PM 1/9/2021 8:01 PM
Anyplace in the areas that are mentioned : Murfreesboro and Hamilton Church or at Rural Hill maybe. : Corner of Bell Rd and Murfreesboro Rd? : Unsure : Near the stretch of Murfreesboro Road and Hamilton Church : Hamilton Church at Murfreesboro rd, :	1/9/2021 10:00 PM 1/9/2021 9:37 PM 1/9/2021 8:55 PM 1/9/2021 8:54 PM 1/9/2021 8:01 PM
Murfreesboro and Hamilton Church or at Rural Hill maybe. Image: Corner of Bell Rd and Murfreesboro Rd? Unsure Image: Corner of Murfreesboro Road and Hamilton Church Near the stretch of Murfreesboro Road and Hamilton Church Image: Church at Murfreesboro rd,	1/9/2021 9:37 PM 1/9/2021 8:55 PM 1/9/2021 8:54 PM 1/9/2021 8:01 PM
Corner of Bell Rd and Murfreesboro Rd? Unsure Near the stretch of Murfreesboro Road and Hamilton Church Hamilton Church at Murfreesboro rd,	1/9/2021 8:55 PM 1/9/2021 8:54 PM 1/9/2021 8:01 PM
Unsure Image: Second and Hamilton Church Near the stretch of Murfreesboro Road and Hamilton Church Image: Second and Hamilton Church Hamilton Church at Murfreesboro rd, Image: Second and Hamilton Church	1/9/2021 8:54 PM 1/9/2021 8:01 PM
Near the stretch of Murfreesboro Road and Hamilton Church Image: Church at Murfreesboro rd, Hamilton Church at Murfreesboro rd, Image: Church at Murfreesboro rd,	1/9/2021 8:01 PM
Hamilton Church at Murfreesboro rd,	
	1/9/2021 7:26 PM
Behind Ezell-Harding	1/9/2021 6:28 PM
Near Hamilton Church and Bell Rd.	1/9/2021 6:02 PM
Edge O'Lake	1/9/2021 5:36 PM
Not sure	1/9/2021 4:24 PM
Property adjacent to Firestation 33	1/9/2021 3:39 PM
Murfreesboro or Mountaview	1/9/2021 3:36 PM
Not sure. Closer to the smith springs area	1/9/2021 2:11 PM
better to improve the Community Center - already own the land behind. Playground? dog park area? picnic shelters	1/9/2021 1:37 PM
The area on the Murfreesboro Pike & Hamilton Church side or the Starwood area	1/9/2021 12:48 PM
Near intersection of Bell/Murfreesboro	1/9/2021 12:16 PM
Anywhere in the area	1/9/2021 11:05 AM
Close to the intersection. Also a dog park and small track	1/9/2021 10:37 AM
at the intersection of Bell Road and Smith Springs	1/9/2021 9:34 AM
Wherever possible	1/9/2021 8:33 AM
Anywhere in the study areas	1/9/2021 6:35 AM
There are almost no public parks for kids to play in from in this entire section of the South precinct unless you go to the community center. So anywhere near Murfreesboro and Bell would be welcome.	1/9/2021 2:00 AM
Anywhere would be great	1/9/2021 12:16 AM
Near bell rd	1/8/2021 11:17 PM
Anywhere	1/8/2021 10:50 PM
Anywhere very visible, spacious and not in very busy, easily congested area	1/8/2021 10:17 PM
Across the street from DairyQueen	1/8/2021 10:03 PM
Not sure. Perhaps that area that has the shopping center (Along Murfreesboro Rd between Rural Hill and Bell) provided that entry and exits are safe for cars and pedestrians	1/8/2021 9:32 PM
behind dirty carwash	1/8/2021 9:24 PM

203 There is a lot of land between Walmart and Publix on Murfreesboro Road that would make a great location for a park. There is a piece of property for sale on the corner of Hamilton Church and Mt View across from the Church, near the school. That would be a great spot for a local small park.

1/8/2021 9:15 PM

	smail park.	
204	somewhere on Murfreesboro	1/8/2021 8:53 PM
205	not sure	1/8/2021 8:40 PM
206	Off Hamilton Church Rd	1/8/2021 8:27 PM
207	On the land next to the Karate center on Morris Gentry Blvd.	1/8/2021 7:36 PM
208	We already have parks at community centers and Longhunter state park is very close. We don't have funds to make more parks. Take care of what we have already and keep them safe.	1/8/2021 7:06 PM
209	Anywhere in the study area.	1/8/2021 6:56 PM
210	Near Hamilton Church	1/8/2021 6:44 PM
211	Hamilton Church area	1/8/2021 6:33 PM
212	Anywhere	1/8/2021 6:19 PM
213	Not sure.	1/8/2021 6:02 PM
214	Somewhere adjacent to the Hoover Farm	1/8/2021 5:40 PM
215	Not too close to the main road	1/8/2021 5:26 PM
216	Anywhere along the area that could be safe and accessible	1/8/2021 5:26 PM
217	Bulldoze down the entire old Kroger shopping center on the corner of bell and murfreesboroyou know the drag racing parkinglot.	1/8/2021 5:21 PM
218	It would become another area for people to damage and litter.	1/8/2021 5:14 PM
219	Maybe in front of the Walmart.	1/8/2021 5:13 PM
220	On the corner of Hamilton Church and Murfreesboro	1/8/2021 5:07 PM
221	Rural Hill Rd	1/8/2021 5:06 PM
222	Notvsure	1/8/2021 5:04 PM



Q38 What would you like to see in the park? Select all that apply.

ANSWER CHOICES	RESPONSES	
Grassy area	86.14%	373
Landscaping	71.13%	308
Trees	79.91%	346
Benches	80.37%	348
Playground	60.74%	263
Picnic tables	61.43%	266
Water feature	50.58%	219
Other (please specify)	21.71%	94
Total Respondents: 433		

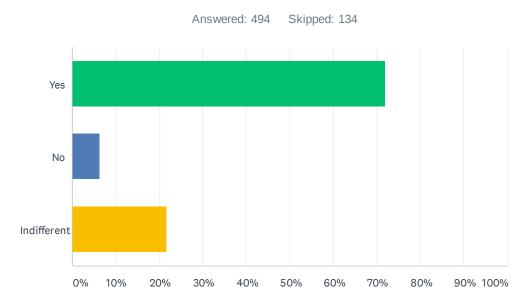
#	OTHER (PLEASE SPECIFY)	DATE
1	Tennis Courts	4/30/2021 12:27 PM
2	Would be nice to have a tennis court and basketball court in this area	3/28/2021 4:41 PM
3	Make sure all is native, also maybe rain gardens, make sure the gardens promote infiltration of rainwater into the ground to help control run off and non point source pollutants entering the local streams	3/2/2021 3:01 PM

Bog park 211/2021 8:51 AM Bathrooms and Exercise Equipment 2/9/2021 11:01 PM Wetlands and widthe habitat. Natural fields. 2/9/2021 10:10 PM Also an enclosed dog park. 2/9/2021 6:354 PM Dog park 2/9/2021 7:27 PM Just a nice space to pull over and eat if we could keep it from being trashed. Maybe next to 2/9/2021 7:24 PM Walking trails 2/9/2021 7:24 PM Just a nice space to pull over and eat if we could keep it from being trashed. Maybe next to 2/9/2021 7:24 PM Walking trail 2/9/2021 7:24 PM Just a nice space to pull over and eat if we could keep it from being trashed. Maybe next to 2/9/2021 7:24 PM Walking trail 2/9/2021 7:24 PM Just a nice space to pull over and eat if we could keep it from being trashed. Maybe next to 2/9/2021 7:24 PM Walking trail 2/9/2021 12:36 PM Just and nice space to pull over and eat if we could keep it from being trashed. Maybe next to 2/9/2021 12:36 PM Just and nice space to pull over and eat if we could keep it from being trashed. Maybe next to 2/9/2021 12:46 PM Just and nice space to pull over and eat if we could keep it from being trashed. Maybe next to public station for that reason. 2/9/2021 12:45 PM Just and to publice natify<			
Bathrooms and Exercise Equipment 29/2021 11.01 PM Wetlands and wildlife habitat. Natural fields. 29/2021 0.25 PM Dog park 29/2021 0.25 PM Dog park 29/2021 7.27 PM Dog park 29/2021 7.27 PM Dog park 29/2021 7.27 PM Dog park 29/2021 7.24 PM The firehal and police station for that reason. 29/2021 7.24 PM Dog park 29/2021 7.24 PM 2 Walking trail 29/2021 7.24 PM 3 Dog park 29/2021 7.24 PM 4 Bike racks drinking fourtain 29/2021 7.24 PM 5 Lighted parking. 29/2021 7.24 PM 6 Walking trail 29/2021 7.24 PM 7 Basketball Court 29/2021 7.24 PM 7 Basketball Court 1/2/2021 7.24 PM 9 Restroom 1/2/2021 7.24 PM 11/2/2021 8.24 PM 1/2/2/2021 7.24 PM 12/2/2/2/1/2/2/2/2/2/2/2/2/2/2/2/2/2/2/	4	Playground for big kids, Playground for little kids.	
Wetlands and wildlife habitat. Natural fields.2/9/2021 10:10 PMAlso an enclosed dog park.2/9/2021 7:27 PMDog park2/9/2021 7:27 PMJust a nice space to pull over and eat if we could keep it from being trashed. Maybe next to trienbal and policies station for that reason.2/9/2021 7:24 PMValking trails2/9/2021 7:24 PMJust a nice space to pull over and eat if we could keep it from being trashed. Maybe next to trienbal and policies station for that reason.2/9/2021 1:24 PMJust a nice space to pull over and eat if we could keep it from being trashed. Maybe next to trienbal and policies station for that reason.2/9/2021 1:24 PMJust a nice space to pull over and eat if we could keep it from being trashed. Maybe next to trians that the policies station for that reason.2/9/2021 1:24 PMJust a nice space to pull over and eat if we could keep it from being trashed. Maybe next to trians that the policies station for that reason.2/9/2021 1:25 PMJust and keep and from being trashed. Maybe next to trashed. Dorg park1/2/2021 1:25 PMJust and keep and from being trashed. Not policies station for policies and policies it for policies policies for policies properties and policies policies policies properties and policies policies properties people1/1/9/2021 1:0:3 PMJust and trash or homeless people1/1/1/2021 8:02 PM1/1/1/2021 8:02 PMJust and trash or homeless people1/1/1/2021 8:02 PMJust and trash or homeless people1/1/1/2021 8:03 PMJust and trash or homeless people1/1/1/2021 8:03 PMJust and trash or homeless people1/1/1/2021 8:03 PMJust and trash or homeless peopl	5		
Also an enclosed dog park.29/2021 6.54 PMDog park29/2021 7.27 PM0Just a nice space to pull over and eat if we could keep it from being trashed. Maybe next 1029/2021 7.24 PM1.1Walking trails29/2021 5.22 PM2.2Walking trails29/2021 1.24 PM3.4Dog park29/2021 1.24 PM3.4Bike racks diriking fountain29/2021 1.24 PM3.5Lighted parking.29/2021 1.24 PM3.6Walking trail29/2021 1.25 PM3.7Basketball Court1/23/2021 8.54 PM3.8Basketball Court1/23/2021 8.54 PM3.9Restroom1/23/2021 8.54 PM3.9Restroom1/23/2021 8.54 PM3.9Basketball Court1/23/2021 8.54 PM3.9Restroom1/23/2021 8.54 PM3.10Dog park1/19/2021 1.03 PM3.11Dog park1/19/2021 1.03 PM3.12Pole nearby1/19/2021 1.03 PM3.13Walking track1/19/2021 1.03 PM3.14Dog park1/19/2021 1.03 PM3.15No trash or homeless people1/19/201 1.03 PM3.16Police mentoring1/19/201 1.03 PM3.17Police mentoring1/19/201 1.03 PM3.18Walking trail1/19/201 1.03 PM3.19Valking trail, que on dan have fund1/19/201 1.25 PM3.19Walking trail, quer on data full1/19/201 1.25 PM3.19Walking trail, quer fourtains1/12/201 1.25 PM3.11Police and the family can go and have	6	· ·	2/9/2021 11:01 PM
bog park 2/9/2021 7:27 PM 0 Just a nice space to pull over and eat if we could keep if from being trashed. Maybe next to the freehal and police station for that reason. 2/9/2021 5:22 PM 1 Walking trail 2/9/2021 5:22 PM 2 Walking trail 2/9/2021 5:22 PM 3 Dog park 2/9/2021 5:25 PM 4 Bike racks dirinking fourtain 2/9/2021 5:25 PM 5 Lighted parking. 2/9/2021 1:26 PM 6 Walking trail 1/26/2021 9:16 PM 7 Basketball Court 1/22/2021 1:23 PM 9 Restroom 1/22/2021 9:12 PM 9 Restroom 1/22/2021 9:12 PM 9 Restroom 1/22/2021 9:26 PM 10 Dasketball Court 1/22/2021 9:26 PM 11 basketball Court 1/22/2021 9:26 PM 12 Art/sculptures 1/19/2021 9:30 AM 13 Walking track 1/19/2021 9:30 AM 14 Dog park 1/19/2021 9:30 AM 13 Walking trail 1/19/2021 9:30 AM 14 Dog park <td< td=""><td>7</td><td>Wetlands and wildlife habitat. Natural fields.</td><td>2/9/2021 10:10 PM</td></td<>	7	Wetlands and wildlife habitat. Natural fields.	2/9/2021 10:10 PM
Just a nice space to pull over and eat if we could keep it from being trashed. Maybe next to the firehall and police station for that reason. 2/9/2021 5:22 PM 1 Walking trail 2/9/2021 5:22 PM 2 Walking trail 2/9/2021 1:18 PM 3 Dog park 2/9/2021 1:24 PM 4 Bike racks drinking fourtain 2/9/2021 1:25 PM 5 Lighted parking. 2/9/2021 1:25 PM 6 Walking trail 1/26/2021 9:16 PM 7 Basketball Court 1/26/2021 9:16 PM 7.7 Basketball Court 1/21/2021 1:23 AM 9 Restroom 1/20/2021 3:42 PM 9 Restroom 1/19/2021 1:00 PM 10 Dog park 1/19/2021 1:02 PM 11 Malking track 1/19/2021 1:35 AM 11 1/19/2021 1:35 AM 1/19/2021 1:35 AM 12 Art/sculptures 1/19/2021 1:35 AM 13 Walking track 1/19/2021 1:35 AM 14 Dog park 1/19/2021 1:35 AM 15 No trash or homeless people 1/11/2021 8:32 PM 16 P	8	Also an enclosed dog park.	2/9/2021 8:54 PM
ihe firehall and police station for that reason. 2/9/2021 5:2 P MI 1 Walking trails 2/9/2021 5:2 P MI 2 Walking trail 2/9/2021 1:18 PMI 3 Dog park 2/9/2021 1:2:6 PMI 3 Upted parking fountain 2/9/2021 1:2:5 PMI 5 Lipted parking. 2/9/2021 1:2:5 PMI 6 Walking trail 2/9/2021 1:2:5 PMI 7 Basketball Court 1/2/2021 1:2:03 PMI 8 Basketball Court 1/2/2021 1:2:03 PMI 9 Restroom 1/2/2021 1:0:07 PMI 9 Restroom 1/1/2/2021 1:0:07 PMI 9 Restroom 1/1/2/2021 1:0:07 PMI 9 Making trail 1/1/2/2021 1:0:07 PMI 9 Natash or homeless people 1/1/2/2021 1:0:07 PMI 10 Palce meritoring 1/1/2/2021 1:0:07 PMI	9	Dog park	2/9/2021 7:27 PM
2 Walking trail 2/9/2021 1:18 PM 3 Dog park 2/9/2021 12:46 PM 4 Bike racks drinking fountain 2/3/2021 6:25 PM 5.5 Lighted parking. 2/3/2021 12:58 PM 6.6 Walking trail 1/26/2021 9:16 PM 7.7 Basketball Court 1/23/2021 6:25 PM 8.8 Basketball Court 1/23/2021 6:25 PM 9 Restroom 1/22/2021 9:26 PM 9.0 Dog park 1/19/2021 1:203 AM 9.0 Restroom 1/19/2021 1:203 PM 10.0 Dyark 1/19/2021 9:20 PM 11.0 basketball court 1/19/2021 9:20 PM 12.0 Art/sculptures 1/19/2021 1:25 AM 13.0 Dog park 1/19/2021 1:25 AM 14.0 Dog park 1/19/2021 1:25 AM 15.0 Not rash or homeless people 1/17/2021 8:32 PM 15.0 Malking trail 1/17/2021 8:19 PM 15.0 Walking trail 1/12/2021 1:0:3 AM 15.0 Molt montarin 1/11/2021 8:19 PM 15.	10		2/9/2021 7:24 PM
3 Dog park 2/9/2021 12:46 PM 4.4 Bike racks drinking fountain 2/3/2021 6:25 PM 5.5 Lighted parking. 2/3/2021 12:58 PM 6.6 Walking trail 1/26/2021 9:16 PM 7.7 Basketball Court 1/23/2021 6:25 PM 8.8 Basketball Court 1/23/2021 6:25 PM 8.9 Basketball Court 1/23/2021 6:25 PM 9.9 Restroom 1/21/2021 7:35 PM 9.0 Restroom 1/19/2021 0:07 PM 9.1 basketball court 1/19/2021 0:07 PM 9.1 basketball court 1/19/2021 0:07 PM 9.1 Art/sculptures 1/19/2021 9:24 PM 9.4 Dog park 1/19/2021 0:07 PM 9.4 No trash or homeless people 1/17/2021 8:32 PM 9.7 Police nearby 1/11/2021 8:19 PM 9.7 Police nonitoring 1/12/2021 9:24 PM	11	Walking trails	2/9/2021 5:22 PM
Add Bike racks drinking fountain 2/3/2021 6:25 PM 5.5 Lighted parking. 2/3/2021 12:58 PM 6.6 Walking trail 1/26/2021 9:16 PM 7.7 Basketball Court 1/23/2021 8:54 PM 8.8 Basketball Court 1/21/2021 12:03 AM 9.9 Restroom 1/20/2021 3:42 PM 10 basketball court 1/19/2021 10:07 PM 11 basketball court 1/19/2021 10:07 PM 12 Art/sculptures 1/19/2021 10:07 PM 12 Art/sculptures 1/19/2021 10:07 PM 12 Art/sculptures 1/19/2021 10:07 PM 13 Walking track 1/18/2021 10:07 PM 14 basketball court 1/19/2021 10:07 AM 15 No trash or homeless people 1/17/2021 8:29 PM 14 Dog park 1/13/2021 10:03 AM 15 Police nearby 1/11/2021 8:19 PM 17 Police nearby 1/12/2021 8:29 PM 14 A safe place where family can go and have fun! 1/12/2021 9:39 PM 15 Walking/biking Tails	12	Walking trail	2/9/2021 1:18 PM
1 Lighted parking. 2/3/2021 12:58 PM 66 Walking trail 1/26/2021 9:16 PM 7.7 Basketball Court 1/23/2021 8:54 PM 8.8 Basketball Court 1/21/2021 12:03 AM 9.9 Restroom 1/20/2021 3:42 PM 10 basketball Court 1/19/2021 10:07 PM 11 basketball court 1/19/2021 9:50 AM 12 Art/sculptures 1/19/2021 9:50 AM 12 Art/sculptures 1/19/2021 9:50 AM 13 Walking track 1/18/2021 9:29 PM 14 basketball court 1/19/2021 9:29 PM 14 Dog park 1/13/2021 9:29 PM 15 No trash or homeless people 1/17/2021 8:32 PM 16 Police nearby 1/17/2021 8:32 PM 17 Police nearby 1/11/2021 9:32 PM 17 Police nearby 1/11/2021 9:32 PM 17 Police monitoring 1/11/2021 9:32 PM 18 Walking trail 1/12/2021 9:32 PM 19 Walking trail 1/12/2021 9:32 PM	13	Dog park	2/9/2021 12:46 PM
No No 6.6 Walking trail 1/26/2021 9:16 PM 7.7 Basketball Court 1/21/2021 12:03 AM 9.9 Restroom 1/20/2021 3:42 PM 10.0 Dog park 1/19/2021 10:07 PM 10.1 basketball court 1/19/2021 9:50 AM 11.2 basketball court 1/19/2021 9:50 AM 12.2 Art/sculptures 1/19/2021 9:50 AM 12.3 Malking track 1/19/2021 9:50 AM 13.3 Walking track 1/19/2021 9:50 AM 14.4 Dog park 1/19/2021 9:50 AM 15.4 No trash or homeless people 1/19/2021 9:29 PM 14.4 Dog park 1/19/2021 9:29 PM 15.6 Police nearby 1/11/2021 8:32 PM 16.6 Police nearby 1/11/2021 8:32 PM 17.4 Police monitoring 1/11/2021 9:13 SAM 17.4 Police monitoring 1/11/2021 9:29 PM 17.4 Malking trail 1/12/2021 9:21 9:21 PM 17.4 Valking trail 1/12/2021 9:22 PM 17.4 <td< td=""><td>14</td><td>Bike racks drinking fountain</td><td>2/3/2021 6:25 PM</td></td<>	14	Bike racks drinking fountain	2/3/2021 6:25 PM
r.7 Basketball Court 1/23/2021 8:54 PM 8.8 Basketball Court 1/21/2021 12:03 AM 9.9 Restroom 1/20/2021 3:42 PM 9.0 Dog park 1/19/2021 10:07 PM 9.1 basketball court 1/19/2021 1:03 AM 9.1 basketball court 1/19/2021 1:35 AM 9.1 Art/sculptures 1/19/2021 1:35 AM 9.2 Art/sculptures 1/19/2021 1:35 AM 9.3 Walking track 1/19/2021 1:03 AM 9.4 Dog park 1/19/2021 1:057 AM 9.4 Police nearby 1/17/2021 8:32 PM 9.4 Police nearby 1/17/2021 8:32 PM 9.7 Police monitoring 1/14/2021 1:0:3 AM 9.8 Walking trail 1/12/2021 8:32 PM 9.9 Walking trail 1/12/2021 9:32 PM 9.9 Walking trail 1/12/2021 9:32 PM 9.9 Making trail ga og and have fun! 1/12/2021 9:32 PM 9.9 Not important in light of safety issues 1/12/2021 1:2:42 PM 9.1 Making trail, water fountains	15	Lighted parking.	2/3/2021 12:58 PM
As a basketball Court1/21/2021 12:03 AM9.9Restroom1/20/2021 3:42 PM9.0Dog park1/19/2021 10:07 PM9.1basketball court1/19/2021 9:50 AM12.2Art/sculptures1/19/2021 1:35 AM12.3Walking track1/19/2021 9:29 PM13.3Walking track1/18/2021 9:29 PM14.4Dog park1/18/2021 0:57 AM15.5No trash or homeless people1/17/2021 8:32 PM16.6Police nearby1/17/2021 8:32 PM17.7Police nearby1/17/2021 8:32 PM17.7Police nearby1/17/2021 8:32 PM17.7Police nearby1/17/2021 8:32 PM17.7Valking trail1/13/2021 7:50 PM17.7Police nearby1/12/2021 9:39 PM17.8Valking trail1/12/2021 9:39 PM17.9Valking/biking Tails1/12/2021 9:30 PM17.9Valking/biking Tails1/12/2021 9:24 PM17.9Police monitoring1/12/2021 9:24 PM17.9Pathways to walk and pathways to ride bikes1/12/2021 11:25 PM17.9Valking trail1/12/2021 11:25 PM17.9Valking trail, water fourtains1/12/2021 11:22 AM17.9Valking trail, water fourtains1/12/2021 11:22 AM17.9Valking trail, water fourtains1/12/2021 9:23 PM17.9Valking trail, water fourtains1/11/2021 9:33 PM17.9Valking trail, water fourtains1/11/2021 8:34 PM17.9Valking trail, water fourtains1/11/2021 8:34 PM </td <td>16</td> <td>Walking trail</td> <td>1/26/2021 9:16 PM</td>	16	Walking trail	1/26/2021 9:16 PM
Part RestroomJ/20/2021 3:42 PM9.9RestroomJ/19/2021 10:07 PM100Dog parkJ/19/2021 10:07 PM111basketball courtJ/19/2021 9:50 AM122Art/sculpturesJ/19/2021 1:35 AM123Walking trackJ/19/2021 1:35 AM124Dog parkJ/18/2021 9:29 PM125No trash or homeless peopleJ/18/2021 10:57 AM126Police nearbyJ/17/2021 8:32 PM127Police nearbyJ/17/2021 8:32 PM128Walking trailJ/12/2021 9:49 PM129Walking trailJ/12/2021 9:39 PM129Walking trailJ/12/2021 9:49 PM120Dog parkJ/12/2021 9:49 PM121Sage parkJ/12/2021 9:49 PM123Walking trailJ/12/2021 9:49 PM124No timportant in light of safety issuesJ/12/2021 9:49 PM126Not important in light of safety issuesJ/12/2021 12:52 PM126Wark out spaces. Adult jungle gymJ/12/2021 12:22 11:22 AM126Wark out spaces. Adult jungle gymJ/12/2021 12:22 PM127Walking trail, water fountainsJ/11/2021 9:33 PM127Walking trail, water fountainsJ/11/2021 8:34 PM128Pavilion for music and exercise equipment for the disabledJ/11/2021 8:34 PM129Walking pathWalking trailJ/11/2021 6:58 PM120Walking trailWalking trailJ/11/2021 6:58 PM	17	Basketball Court	1/23/2021 8:54 PM
Dog park J/19/2021 10:07 PM 11 basketball court 1/19/2021 9:50 AM 12 Art/sculptures 1/19/2021 9:50 AM 12 Art/sculptures 1/19/2021 9:29 PM 13 Walking track 1/18/2021 9:29 PM 14 Dog park 1/18/2021 9:29 PM 15 No trash or homeless people 1/17/2021 8:32 PM 16 Police nearby 1/17/2021 8:32 PM 17 Police nearby 1/17/2021 8:19 PM 17 Police monitoring 1/13/2021 7:50 PM 17 Police monitoring 1/12/2021 9:29 PM 19 Walking trail 1/13/2021 8:30 PM 19 Police monitoring 1/14/2021 10:03 AM 19 Walking trail 1/12/2021 10:03 AM 19 Walking trails 1/12/2021 9:30 PM 112/2021 9:39 PM 1/12/2021 9:39 PM 12 A safe place where family can go and have fun! 1/12/2021 10:24 PM 12 Not important in light of safety issues 1/12/2021 12:25 PM 13 pathways to walk and pathways to ride bikes 1/1	18	Basketball Court	1/21/2021 12:03 AM
11basketball court1/19/2021 9:50 AM12Art/sculptures1/19/2021 1:35 AM13Walking track1/18/2021 9:29 PM13Dog park1/18/2021 10:57 AM14Dog park1/18/2021 10:57 AM15No trash or homeless people1/17/201 8:32 PM16Police nearby1/17/2021 8:32 PM17Police monitoring1/11/2021 8:19 PM17Police monitoring1/13/2021 7:50 PM18Walking trail1/13/2021 7:50 PM19Walking trail1/12/2021 9:48 PM10Dog park1/12/2021 9:49 PM11A safe place where family can go and have fun!1/12/2021 9:39 PM11A safe place where family can go and have fun!1/12/2021 9:22 PM13pathways to walk and pathways to ride bikes1/12/2021 11:22 AM14Trails1/12/2021 12:22 PM15Work out spaces. Adult, jungle gym1/12/2021 9:33 PM16Public art1/11/2021 9:33 PM17Walking trail, water fountains1/11/2021 9:33 PM17Walking trail, water fountains1/11/2021 9:33 PM17Walking trail, water fountains1/11/2021 8:45 PM18Pavilion for music and exercise equipment for the disabled1/11/2021 8:43 PM19Walking pathWalking trail1/11/2021 8:45 PM19Walking trailWalking trail1/11/2021 8:45 PM19Walking trailWalking trail1/11/2021 8:45 PM19Walking trailWalking trail </td <td>19</td> <td>Restroom</td> <td>1/20/2021 3:42 PM</td>	19	Restroom	1/20/2021 3:42 PM
22Art/sculptures1/19/2021 1:35 AM33Walking track1/18/2021 9:29 PM34Dog park1/18/2021 10:57 AM35No trash or homeless people1/17/2021 8:32 PM36Police nearby1/17/2021 8:19 PM37Police monitoring1/14/2021 10:03 AM38Walking trail1/13/2021 7:50 PM39Walking/biking Tails1/12/2021 9:48 PM30Dog park1/12/2021 9:39 PM31A safe place where family can go and have fun!1/12/2021 9:39 PM32Not important in light of safety issues1/12/2021 12:52 PM33pathways to walk and pathways to ride bikes1/12/2021 12:52 PM34Trails1/12/2021 12:52 PM35Work out spaces. Adult.jungle gym1/12/2021 12:22 10:04 AM36Public art1/11/2021 9:33 PM37Walking trail, water fountains1/11/2021 9:33 PM38Pavilion for music and exercise equipment for the disabled1/11/2021 8:34 PM39Walking trail, water fountains1/11/2021 8:34 PM39Walking path1/11/2021 8:34 PM30Walking trail, water fountains1/11/2021 8:34 PM31Pavilion for music and exercise equipment for the disabled1/11/2021 8:34 PM30Walking trail1/11/2021 8:34 PM31Walking trail1/11/2021 8:34 PM32Walking trail1/11/2021 8:34 PM33Walking trail1/11/2021 8:34 PM34Walking trail1/11/2021 8:34 PM <tr< td=""><td>20</td><td>Dog park</td><td>1/19/2021 10:07 PM</td></tr<>	20	Dog park	1/19/2021 10:07 PM
Naking track 1/18/2021 9:29 PM 23 Walking track 1/18/2021 9:29 PM 24 Dog park 1/18/2021 10:57 AM 25 No trash or homeless people 1/17/2021 8:32 PM 26 Police nearby 1/17/2021 8:19 PM 26 Police monitoring 1/14/2021 10:03 AM 27 Police monitoring 1/12/2021 9:48 PM 28 Walking trail 1/12/2021 9:48 PM 29 Valking/biking Tails 1/12/2021 9:39 PM 20 Dog park 1/12/2021 9:48 PM 20 Dog park 1/12/2021 9:29 PM 21 A safe place where family can go and have fun! 1/12/2021 9:39 PM 23 pathways to walk and pathways to ride bikes 1/12/2021 12:52 PM 24 Trails 1/12/2021 12:52 PM 25 Work out spaces. Adult jungle gym 1/12/2021 12:52 PM 26 Public art 1/12/2021 9:12 AM 27 Valking trail, water fountains 1/12/2021 9:39 PM 26 Work out spaces. Adult jungle gym 1/11/2021 9:32 PM 27 Walki	21	basketball court	1/19/2021 9:50 AM
Add Police nearby1/18/2021 10:57 AM25No trash or homeless people1/17/2021 8:32 PM26Police nearby1/17/2021 8:19 PM27Police monitoring1/14/2021 10:03 AM28Walking trail1/13/2021 7:50 PM29Walking/biking Tails1/12/2021 9:48 PM30Dog park1/12/2021 9:39 PM31A safe place where family can go and have fun!1/12/2021 7:14 PM32Not important in light of safety issues1/12/2021 12:52 PM33pathways to walk and pathways to ride bikes1/12/2021 12:22 AM34Trails1/12/2021 12:22 AM35Work out spaces. Adult.jungle gym1/12/2021 9:33 PM36Public art1/11/2021 9:33 PM37Walking trail, water fountains1/11/2021 9:33 PM38Pavilion for music and exercise equipment for the disabled1/11/2021 8:34 PM39Walking path1/11/2021 8:34 PM30Walking path1/11/2021 8:34 PM	22	Art/sculptures	1/19/2021 1:35 AM
Poince nearby1/17/2021 8:32 PM26Police nearby1/17/2021 8:32 PM27Police monitoring1/14/2021 10:03 AM28Walking trail1/13/2021 7:50 PM29Walking/biking Tails1/12/2021 9:48 PM20Dog park1/12/2021 9:39 PM21A safe place where family can go and have fun!1/12/2021 9:39 PM22Not important in light of safety issues1/12/2021 12:52 PM23pathways to walk and pathways to ride bikes1/12/2021 12:52 PM24Trails1/12/2021 12:52 PM25Work out spaces. Adult.jungle gym1/12/2021 10:04 AM26Public art1/12/2021 10:04 AM27Walking trail, water fountains1/11/2021 9:33 PM28Pavilion for music and exercise equipment for the disabled1/11/2021 8:34 PM29Walking path1/11/2021 7:11 PM20Walking trail1/11/2021 7:11 PM	23	Walking track	1/18/2021 9:29 PM
Police nearby1/17/2021 8:19 PMPolice monitoring1/14/2021 10:03 AMPolice monitoring1/14/2021 10:03 AMWalking trail1/13/2021 7:50 PMValking/biking Tails1/12/2021 9:48 PMVolDog park1/12/2021 9:39 PMNoDog park1/12/2021 9:39 PMNot important in light of safety issues1/12/2021 7:14 PMValking trail1/12/2021 12:52 PMValking1/12/2021 12:52 PMValking1/12/2021 12:52 PMValking pathways to valk and pathways to ride bikes1/12/2021 11:22 AMValking trail1/12/2021 10:04 AMValking trail, water fountains1/11/2021 9:33 PMValking trail, water fountains1/11/2021 9:33 PMValking trail, water fountains1/11/2021 9:33 PMValking pathValking pathValking pathValking trailValking trailValking trail	24	Dog park	1/18/2021 10:57 AM
Police monitoring1/14/2021 10:03 AM27Police monitoring1/13/2021 10:03 AM28Walking trail1/13/2021 7:50 PM29Walking/biking Tails1/12/2021 9:48 PM20Dog park1/12/2021 9:39 PM21A safe place where family can go and have fun!1/12/2021 7:14 PM22Not important in light of safety issues1/12/2021 12:52 PM23pathways to walk and pathways to ride bikes1/12/2021 11:22 AM24Trails1/12/2021 11:22 AM25Work out spaces. Adult.jungle gym1/12/2021 9:32 PM26Public art1/11/2021 9:33 PM27Walking trail, water fountains1/11/2021 9:33 PM28Pavilion for music and exercise equipment for the disabled1/11/2021 8:34 PM29Walking path1/11/2021 7:11 PM20Walking trailWalking trail	25	No trash or homeless people	1/17/2021 8:32 PM
88Walking trail1/13/2021 7:50 PM19Walking/biking Tails1/12/2021 9:48 PM30Dog park1/12/2021 9:39 PM31A safe place where family can go and have fun!1/12/2021 7:14 PM32Not important in light of safety issues1/12/2021 12:52 PM33pathways to walk and pathways to ride bikes1/12/2021 11:22 AM34Trails1/12/2021 10:04 AM35Work out spaces. Adult.jungle gym1/12/2021 9:33 PM36Public art1/11/2021 9:33 PM37Walking trail, water fountains1/11/2021 9:33 PM38Pavilion for music and exercise equipment for the disabled1/11/2021 8:34 PM39Walking path1/11/2021 7:11 PM30Walking trail1/11/2021 6:58 PM	26	Police nearby	1/17/2021 8:19 PM
Participant1/12/2021 9:48 PM29Walking/biking Tails1/12/2021 9:48 PM30Dog park1/12/2021 9:39 PM31A safe place where family can go and have fun!1/12/2021 7:14 PM32Not important in light of safety issues1/12/2021 12:52 PM33pathways to walk and pathways to ride bikes1/12/2021 11:22 AM34Trails1/12/2021 10:04 AM35Work out spaces. Adult jungle gym1/12/2021 9:12 AM36Public art1/11/2021 9:33 PM37Walking trail, water fountains1/11/2021 8:45 PM38Pavilion for music and exercise equipment for the disabled1/11/2021 8:34 PM39Walking path1/11/2021 7:11 PM30Walking trail1/11/2021 6:58 PM	27	Police monitoring	1/14/2021 10:03 AM
B0Dog park1/12/2021 9:39 PMB1A safe place where family can go and have fun!1/12/2021 7:14 PMB2Not important in light of safety issues1/12/2021 12:52 PMB3pathways to walk and pathways to ride bikes1/12/2021 11:22 AMB4Trails1/12/2021 11:22 AMB5Work out spaces. Adult.jungle gym1/12/2021 9:12 AMB6Public art1/11/2021 9:33 PMB7Walking trail, water fountains1/11/2021 8:45 PMB8Pavilion for music and exercise equipment for the disabled1/11/2021 8:34 PMB9Walking path1/11/2021 7:11 PMB0Walking trail1/11/2021 6:58 PM	28	Walking trail	1/13/2021 7:50 PM
A safe place where family can go and have fun!1/12/2021 7:14 PM32Not important in light of safety issues1/12/2021 12:52 PM33pathways to walk and pathways to ride bikes1/12/2021 11:22 AM34Trails1/12/2021 10:04 AM35Work out spaces. Adult.jungle gym1/12/2021 9:12 AM36Public art1/11/2021 9:33 PM37Walking trail, water fountains1/11/2021 8:45 PM38Pavilion for music and exercise equipment for the disabled1/11/2021 8:34 PM39Walking path1/11/2021 7:11 PM30Walking trail1/11/2021 6:58 PM	29	Walking/biking Tails	1/12/2021 9:48 PM
B2Not important in light of safety issues1/12/2021 12:52 PMB3pathways to walk and pathways to ride bikes1/12/2021 11:22 AMB4Trails1/12/2021 10:04 AMB5Work out spaces. Adult.jungle gym1/12/2021 9:12 AMB6Public art1/11/2021 9:33 PMB7Walking trail, water fountains1/11/2021 8:45 PMB8Pavilion for music and exercise equipment for the disabled1/11/2021 8:34 PMB9Walking path1/11/2021 7:11 PMB0Walking trail1/11/2021 6:58 PM	30	Dog park	1/12/2021 9:39 PM
B3pathways to walk and pathways to ride bikes1/12/2021 11:22 AMB4Trails1/12/2021 10:04 AMB5Work out spaces. Adult.jungle gym1/12/2021 9:12 AMB6Public art1/11/2021 9:33 PMB7Walking trail, water fountains1/11/2021 8:45 PMB8Pavilion for music and exercise equipment for the disabled1/11/2021 8:34 PMB9Walking path1/11/2021 7:11 PMB0Walking trail1/11/2021 6:58 PM	31	A safe place where family can go and have fun!	1/12/2021 7:14 PM
34Trails1/12/2021 10:04 AM35Work out spaces. Adult.jungle gym1/12/2021 9:12 AM36Public art1/11/2021 9:33 PM37Walking trail, water fountains1/11/2021 8:45 PM38Pavilion for music and exercise equipment for the disabled1/11/2021 8:34 PM39Walking path1/11/2021 7:11 PM40Walking trail1/11/2021 6:58 PM	32	Not important in light of safety issues	1/12/2021 12:52 PM
35Work out spaces. Adult.jungle gym1/12/2021 9:12 AM36Public art1/11/2021 9:33 PM37Walking trail, water fountains1/11/2021 8:45 PM38Pavilion for music and exercise equipment for the disabled1/11/2021 8:34 PM39Walking path1/11/2021 7:11 PM40Walking trail1/11/2021 6:58 PM	33	pathways to walk and pathways to ride bikes	1/12/2021 11:22 AM
36Public art1/11/2021 9:33 PM37Walking trail, water fountains1/11/2021 8:45 PM38Pavilion for music and exercise equipment for the disabled1/11/2021 8:34 PM39Walking path1/11/2021 7:11 PM40Walking trail1/11/2021 6:58 PM	34	Trails	1/12/2021 10:04 AM
Walking trail, water fountains1/11/2021 8:45 PMB8Pavilion for music and exercise equipment for the disabled1/11/2021 8:34 PMB9Walking path1/11/2021 7:11 PMWalking trail1/11/2021 6:58 PM	35	Work out spaces. Adult.jungle gym	1/12/2021 9:12 AM
Pavilion for music and exercise equipment for the disabled1/11/2021 8:34 PMWalking path1/11/2021 7:11 PMWalking trail1/11/2021 6:58 PM	36	Public art	1/11/2021 9:33 PM
Walking path 1/11/2021 7:11 PM Walking trail 1/11/2021 6:58 PM	37	Walking trail, water fountains	1/11/2021 8:45 PM
1/11/2021 6:58 PM	38	Pavilion for music and exercise equipment for the disabled	1/11/2021 8:34 PM
	39	Walking path	1/11/2021 7:11 PM
1/11/2021 6:28 PM	40	Walking trail	1/11/2021 6:58 PM
	41	Trashcans	1/11/2021 6:28 PM

42	dog park	1/11/2021 12:54 PM
43	no need for additional public green space.	1/11/2021 12:32 PM
44	Dog park	1/11/2021 11:56 AM
45	No park.	1/11/2021 11:32 AM
46	walkways	1/11/2021 10:35 AM
47	Walking trail	1/11/2021 10:20 AM
48	I highly suggest only doing native low maintenance plants/trees.	1/11/2021 8:38 AM
49	Dog park	1/11/2021 8:32 AM
50	Dog friendly space.	1/11/2021 5:52 AM
51	Walking trail. Lighted	1/11/2021 5:16 AM
52	Walking trail	1/11/2021 4:47 AM
53	security	1/11/2021 1:26 AM
54	Walking/biking paths, skateboard park	1/10/2021 9:35 PM
55	No new parks. Clean up the current ones	1/10/2021 8:49 PM
56	Dog park	1/10/2021 8:18 PM
57	Walk / Job path	1/10/2021 7:58 PM
58	Dog park	1/10/2021 6:41 PM
59	Walking path	1/10/2021 5:00 PM
60	Dog park	1/10/2021 5:00 PM
61	Trails	1/10/2021 4:17 PM
62	Pretty place to ride bikes and walk	1/10/2021 3:09 PM
63	Dog area	1/10/2021 2:25 PM
64	Splash park	1/10/2021 1:58 PM
65	Walking, biking trail, something similar to Kids Castle in Murfreesboro	1/10/2021 1:22 PM
66	Exercise area	1/10/2021 1:05 PM
67	Dog walk park	1/10/2021 11:23 AM
68	Park would benefit from these features	1/9/2021 10:00 PM
69	Easy maintenance, ADA access, small splash pad, minimal surfaces that could be tagged / graffiti on.	1/9/2021 9:37 PM
70	Public art, similar to the park in front of the downtown courthouse	1/9/2021 8:55 PM
71	Walking path	1/9/2021 8:01 PM
72	Public art	1/9/2021 7:51 PM
73	Bike rack, concrete sculpture, good lighting, like Dragon Park. The more seating, the more it will get taken over by homeless, panhandlers, etc. We need safe places for those disenfranchised to get help.	1/9/2021 7:26 PM
74	Ducks	1/9/2021 7:00 PM
75	Walking Trail	1/9/2021 6:02 PM
76	Hiking trail!	1/9/2021 2:11 PM
77	Walking trail	1/9/2021 12:48 PM

78	Dog park	1/9/2021 10:37 AM
79	Walking track	1/9/2021 8:32 AM
80	No drug addicts. You would be inviting them.	1/9/2021 7:53 AM
81	Sidewalks	1/9/2021 7:22 AM
82	People not begging for money	1/9/2021 12:22 AM
83	pickle ball court	1/8/2021 9:24 PM
84	Public art and a walking trail.	1/8/2021 9:15 PM
85	Walking loop	1/8/2021 8:49 PM
86	Shelters if possible	1/8/2021 8:40 PM
87	bark park	1/8/2021 8:27 PM
88	Dog park	1/8/2021 7:16 PM
89	Dog park	1/8/2021 5:26 PM
90	Public pool	1/8/2021 5:23 PM
91	Ample parking and NO SOCCER FIELDS OF ANY KIND. And dont put a park there unless your gonna patrol it and also keep it clean and graffiti free.	1/8/2021 5:21 PM
92	Don't want a park.	1/8/2021 5:14 PM
93	Trails	1/8/2021 5:13 PM
94	Pavillions	1/8/2021 5:07 PM

Q39 Would you like to see a greenway in the area?



ANSWER CHOICES	RESPONSES	
Yes	72.06%	356
No	6.28%	31
Indifferent	21.66%	107
TOTAL		494

Q40 Where would you like to see a greenway and what would it connect to?

Answered: 163 Skipped: 465

#	RESPONSES	DATE
1	the Lake or the Library	4/30/2021 12:27 PM
2	Not sure. Would prefer greenways come to the community and engage us to look at all the options.	3/30/2021 7:45 AM
3	not sure	3/25/2021 3:30 PM
4	Connect to the walkways tht links to percy priest walkway	3/24/2021 12:43 PM
5	Hamilton Church and connect to the lake	3/24/2021 10:05 AM
6	You already have a place to walk down off Anderson road if there was a place to park your car	3/24/2021 12:02 AM
7	I don't know where it would fit. I realize this is unhelpful. I just like the idea of having a green space nearby to get out into.	3/21/2021 5:22 PM
8	Hickory Hollow area	3/19/2021 12:30 PM
9	I am not sure what property is available	2/15/2021 9:51 AM
10	N/A	2/13/2021 9:58 PM
11	Not sure	2/12/2021 1:10 PM
12	Connect to current Mill Creek	2/11/2021 8:51 AM
13	ldk	2/9/2021 11:19 PM
14	Around the parameters of the study	2/9/2021 11:01 PM
15	I'd prefer the whole area be a greenway.	2/9/2021 10:10 PM
16	I'm really not sure but it sounds like a lovely idea that would encourage pedestrians.	2/9/2021 8:54 PM
17	Not sure	2/9/2021 7:27 PM
18	from beside the Hoover farm out to the lake. It could run in the TVA easement, which would make it a steep walk, but that seems like a great place. There are some nice streams in there that aren't really seen.	2/9/2021 7:24 PM
19	Maybe a park near Bell Road that connects to the Orchard Bend Park Greenway	2/9/2021 5:22 PM
20	n/a	2/9/2021 5:21 PM
21	Percy priest	2/9/2021 4:31 PM
22	Anywhere	2/9/2021 1:16 PM
23	All along major corridors Greenways instead of narrow sidewalks	1/29/2021 4:23 PM
24	To and from Percy Priest Lake	1/25/2021 9:29 PM
25	connect Bell road and Hamilton Church	1/24/2021 9:26 AM
26	Hamilton church area to the Donelson pike greenway	1/23/2021 8:47 AM
27	around Bell Road area	1/21/2021 9:20 PM
28	Bell road, Anderson road, Hamilton Church area,,	1/21/2021 12:03 AM
29	Where parks are created, the greenway could connect them.	1/20/2021 8:40 PM

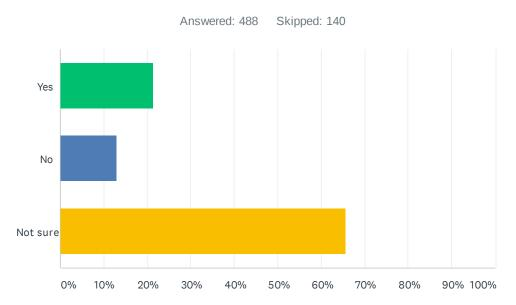
20	Connect to Drivet Lake	1/20/2021 0:40 014
30	Connect to Priest Lake	1/20/2021 3:42 PM
31	On Northwest side	1/19/2021 4:55 PM
32	Mill Creek? Can't think of anything else that's close. I love the Greenways but I'm not sure how this area would tie in.	1/19/2021 9:50 AM
33	Connect Percy priest lake to Murfreesboro pike	1/19/2021 1:35 AM
34	N/A	1/18/2021 9:29 PM
35	Bell Rd to Murfreesboro Rd to Hamilton Church to Anderson Rd	1/18/2021 9:05 PM
36	Doesn't matter	1/18/2021 8:53 PM
37	Starwood area	1/18/2021 9:41 AM
38	Near the Publix at Murfreesboro and pinhook	1/17/2021 8:35 PM
39	Anywhere along the route in study.	1/17/2021 8:19 PM
40	Mill ridge Park being built on old hickory	1/17/2021 8:05 PM
41	Not sure	1/17/2021 5:41 PM
42	Hamilton Church and Mboro Pike across from Walgreens	1/17/2021 4:48 PM
43	Greenway along bell road connecting to stones creek.	1/16/2021 4:53 PM
44	Forest view and Hamilton	1/16/2021 2:07 PM
45	Unsure There's enough greenways	1/15/2021 8:25 PM
46	Find a way to extend it to the new Mill Ridge Park if possible.	1/15/2021 7:54 PM
47	Wherever it can be seen fun the street	1/15/2021 4:33 PM
48	From Hamilton Church to the rural hill area, maybe to a shopping center	1/15/2021 11:57 AM
49	I'm not sure but would love one	1/15/2021 11:13 AM
50	A greenway would be fantastic and give bikers a safer place to ride!!	1/14/2021 10:41 AM
51	Everywhere possible	1/14/2021 10:03 AM
52	Along Murfreesboro Rd, connect to Murfreesboro Greenway	1/14/2021 4:42 AM
53	connect to existing greenways/parks	1/13/2021 8:50 PM
54	A greenway connecting Murfreesboro Pike to Bell road would be amazing.	1/13/2021 5:29 PM
55	Connect the Percy priest neighborhoods with a greenway all the way to Long hunter state park.	1/13/2021 2:11 PM
56	Anywhere you can fit it.	1/13/2021 2:01 PM
57	bell road/murfreesboro rd	1/13/2021 12:07 PM
58	I am having a hard time visualizing because there is so much retail along Murfreesboro. Maybe a greenway from our area to the Southeast Library?	1/13/2021 7:20 AM
59	Mall area to rural hill and Mt view	1/12/2021 9:48 PM
60	Literally anywhere, but must be policed	1/12/2021 5:39 PM
61	N/A	1/12/2021 2:15 PM
62	Not priority for me	1/12/2021 12:52 PM
63	Im not sure about where would be best	1/12/2021 11:22 AM
64	Both places	1/12/2021 10:58 AM
65	Lolyou got the maps and engineersfit them in every place you can.	1/12/2021 9:12 AM
66	Not sure	1/12/2021 7:30 AM

67	Not sure	1/12/2021 6:54 AM
68	????	1/12/2021 1:24 AM
69	Hobson/Murfreesboro	1/11/2021 11:38 PM
70	From Hobson to downtown	1/11/2021 10:51 PM
71	Down to the stream on bell	1/11/2021 8:45 PM
72	Old Starwood Property. Greenway that connects to tennis course and water feature.	1/11/2021 8:34 PM
73	I use the existing greenway system a lot, I'm not sure where it could go, but I would use it. I'm fairly new to the area	1/11/2021 7:48 PM
74	Connecting bike lanes in the area	1/11/2021 6:28 PM
75	I defer to residents of the area.	1/11/2021 5:18 PM
76	Perhaps on Anderson or Bell connecting to the existing greenway.	1/11/2021 4:40 PM
77	Figure it out; that's why ya'll are in government positions. You got voted in - figure it out if you're so intelligent.	1/11/2021 3:55 PM
78	Connecting to Southeast Park and the upcoming park by Cane Ridge High School.	1/11/2021 2:49 PM
79	Along Bell Road maybe accessed from Anderson Road end, too.	1/11/2021 1:51 PM
80	my family has traveled to and will continue to visit greenways in other locales - but truthfully, they are expensive to install, maintain and secure - money should be spent in other public responsibilities before ANY discussion of creating another liability like a greenway is initiated.	1/11/2021 12:32 PM
81	Again, it's difficult to know at this point. The entire Bell/Murfreesboro intersection needs to be redone to eliminate the plethora of overhead wires and infrastructure. Cleaning that up with with landscaping would be pleasant and in a place lots of people could enjoy.	1/11/2021 11:56 AM
82	More public space to maintain. No greenway.	1/11/2021 11:32 AM
83	Would be nice if greenway could run along bell road up to parks in that area, eventually connecting with greenway by percent priest dam	1/11/2021 11:16 AM
84	Between Murfreesboro and Hamilton Church	1/11/2021 10:37 AM
85	The old Starwood property	1/11/2021 10:35 AM
86	I dont	1/11/2021 10:25 AM
87	Near Comptons	1/11/2021 10:20 AM
88	Anywhere	1/11/2021 9:14 AM
89	along Bell Road near Smith Springs that would connect with Percy Priest Lake	1/11/2021 8:42 AM
90	Wherever appropriate.	1/11/2021 8:38 AM
91	percy priest dam greenway	1/11/2021 8:06 AM
92	The lake would be the choice area since it is the only park like draw for most people in the area that is taken care of.	1/11/2021 7:42 AM
93	Where would it possibly go??	1/11/2021 7:17 AM
94	anywhere	1/11/2021 6:30 AM
95	Something connecting to the Anderson Rd Lake Trail possibly?	1/11/2021 5:52 AM
96	Wherever there is available space.	1/11/2021 4:47 AM
97	Not sure.	1/11/2021 3:37 AM
98	idk	1/11/2021 1:13 AM
99	Can't say	1/10/2021 11:51 PM
100	I'm unsure about where but I would like to see one in the area. It would make coming to this	1/10/2021 11:46 PM

	area more appealing.	
101	It would be nice to connect to the Nearest Area greenway; so we can get Community notoriety and listed as a Visitors designation as other areas of Davidson County.	1/10/2021 11:11 PM
102	Anywhere it can be	1/10/2021 10:31 PM
103	Not sure this is a good area for a greenway, but I love them anywhere I can get them!	1/10/2021 9:57 PM
104	I would like to see a greenway connecting to the Mill Creek greenway (Blue Hole near Tusculum)	1/10/2021 9:35 PM
105	From the lake to the hickory hollow area.	1/10/2021 9:19 PM
106	Mill creek Greenway system is sufficient for my needs.	1/10/2021 9:16 PM
107	Not sure	1/10/2021 9:12 PM
108	No more greenway. The parks grounds crew has 20 plus vacant positions that the director refuses to ask downtown to fill. We keep adding expenditures with out proper planning for maintenance	1/10/2021 8:49 PM
109	Hamilton church	1/10/2021 8:46 PM
110	If a greenway is possible, I would love to see one. I am so very disappointed in the number of trees that have been cut down, especially on Hamilton Church Road and My View Road	1/10/2021 8:33 PM
111	Flowers	1/10/2021 8:28 PM
112	Anywhere Murfreesboro Rd , moles vile by the fair grounds	1/10/2021 7:55 PM
113	If off Anderson Lake a greenway could connect to the walking trail at the lake	1/10/2021 7:31 PM
114	I will vote with the majority	1/10/2021 7:15 PM
115	?	1/10/2021 5:40 PM
116	Anywhere!	1/10/2021 5:24 PM
117	Don't know	1/10/2021 5:22 PM
118	Not sure	1/10/2021 5:00 PM
119	Connection to Mill Ridge Park	1/10/2021 4:50 PM
120	Not aure	1/10/2021 4:17 PM
121	Anywhere in that area that a bus can get to	1/10/2021 3:09 PM
122	Connect to the library or Walmart?	1/10/2021 1:58 PM
123	Near Antioch High School and it should connect to the library.	1/10/2021 1:22 PM
124	I'd like it to connect to all the Greenaways and go around the lake.	1/10/2021 1:05 PM
125	Doesn't matter.	1/10/2021 12:05 PM
126	Not sure	1/10/2021 11:38 AM
127	Connect Murfreesboro Rd with Hickory Hollow Rd area	1/9/2021 10:00 PM
128	Four Corners Marina by the lake / along the lake to Stones River Hunter Education Center, then Hamilton Church to Mt View Rd (to Bell Rd ?)	1/9/2021 9:37 PM
129	Around the hills, maybe a hiking trail on the hill.	1/9/2021 8:55 PM
130	Murfreesboro rd to Nolensville rd	1/9/2021 8:54 PM
131	Connect smith springs, through hamilton church, to bell (and beyond to Nolensville).	1/9/2021 7:51 PM
132	Other greenways, the lake, the library	1/9/2021 6:28 PM
133	Unsure. Could it connect to the Anderson Rd. Walking Trail?	1/9/2021 6:02 PM
134	I'm not sure	1/9/2021 4:24 PM

135	The next closest greenway	1/9/2021 3:36 PM
136	Not sure.	1/9/2021 2:11 PM
137	The former Starwood area.	1/9/2021 12:48 PM
138	Anywhere	1/9/2021 11:05 AM
139	Unsure	1/9/2021 10:37 AM
140	Along Bell Road as it moves towards I 40. I think this is necessary in addition to the Corps of Engineer properties in this area.	1/9/2021 9:34 AM
141	Wherever possible	1/9/2021 8:33 AM
142	Bell Road from rural hill to murfreesboro rd	1/9/2021 6:35 AM
143	A greenway that assisted in connecting the greenways in other parts of the city. Connecting to the lake or back to Donelson although that would be quite difficult.	1/9/2021 2:00 AM
144	Maybe finish the one at MACC and extend it up to the survey area.	1/9/2021 12:22 AM
145	Near bell rd. Yes I	1/8/2021 11:17 PM
146	Anywhere	1/8/2021 10:50 PM
147	By the suggested park area	1/8/2021 10:03 PM
148	Somewhere on the lake.	1/8/2021 9:15 PM
149	all along murfreesboro & connect to mill creek greenway	1/8/2021 8:53 PM
150	not sure	1/8/2021 8:40 PM
151	Lakewalk Dr to the Lake	1/8/2021 8:27 PM
152	Anywhere in the area and connect to the lake.	1/8/2021 7:36 PM
153	There is a greenway a few miles away from this area. Not sure where you think you are going to add one.	1/8/2021 7:06 PM
154	Anywhere	1/8/2021 6:19 PM
155	I think it would be great to connect some of our most popular areas in the community- southeast community center, Smith springs community center, and the Anderson road recreation area.	1/8/2021 5:33 PM
156	I'm not sure but it would be wonderful to have one	1/8/2021 5:26 PM
157	Perhaps along the the shopping areas between Rural Hill and Hamilton Church. Perhaps it could be a future connection to the lake and some some of the Nashboro village green areas	1/8/2021 5:26 PM
158	Connect to the greenway near south percent police station and firehouse greenway on Harding place	1/8/2021 5:21 PM
159	Don't have any idea.	1/8/2021 5:14 PM
160	Mill Ridge Park or Blue Hole Green Way.	1/8/2021 5:13 PM
161	Connect to Nashboro Village	1/8/2021 5:13 PM
162	EVERYWHERE YOU CAN POSSIBLY PUT THEM!!!! I love the ability to walk and be in the midst of trees whenever possible.	1/8/2021 5:07 PM
163	I have to go to smyrna for a Greenway to run with my running group. Not sure where we will put a Greenway but we have alot of undeveloped land	1/8/2021 5:04 PM

Q41 Are there stormwater/flooding issues in the study area?



ANSWER CHOICES	RESPONSES	
Yes	21.31%	104
No	12.91%	63
Not sure	65.78%	321
TOTAL		488

Q42 Where are stormwater/flooding issues located?

Answered: 110 Skipped: 518

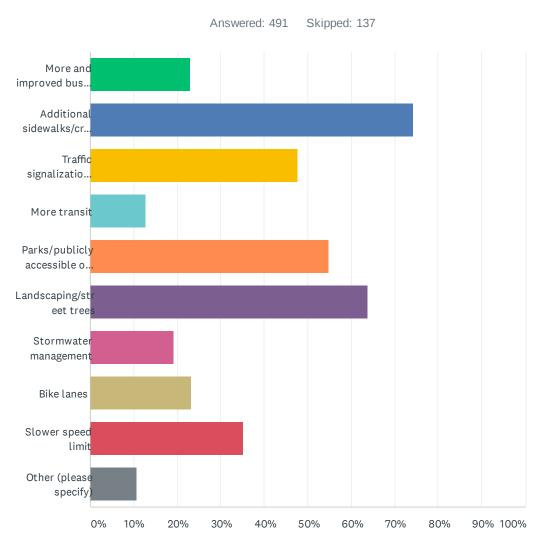
#	RESPONSES	DATE
<i>"</i> 1	Everywhere	3/30/2021 7:46 AM
2	Residential areas	3/24/2021 12:43 PM
3	At my house, storm water washes down behind the houses on Willow Branch Dr and people through their lawn debris in the travel area for the water which all washes down to my house	3/18/2021 7:02 AM
4	None that I'am aware	2/13/2021 9:59 PM
5	Dont know	2/12/2021 1:12 PM
6	The intersection under I24 ponds and visibility is difficult	2/10/2021 10:20 PM
7	Bell Road Blue Hole Road area and near the I-24 at Bell Road	2/9/2021 11:05 PM
8	Zelida/Hamilton Church near Wal-Mart, closer to Bell Road	2/9/2021 10:23 PM
9	Murfreesboro Rd & Hamilton Church	2/9/2021 9:33 PM
10	???	2/9/2021 7:47 PM
11	n/a	2/9/2021 5:21 PM
12	End of mountain view	2/9/2021 4:31 PM
13	On bell road	2/9/2021 2:32 PM
14	At the intersection of Murfreesboro Pike and Hamilton Church	2/9/2021 2:08 PM
15	Hamilton Church/Murfreesboro Rd	2/9/2021 1:19 PM
16	Ns	2/9/2021 1:18 PM
17	Corner of Murfreesboro Rd. and Mt. View Parkway across from the new Thorntons	2/3/2021 2:37 PM
18	Along the creeks behind homes on and near Rural Hill Rd and all homes within 2 miles of the lake.	1/25/2021 9:32 PM
19	not sure	1/24/2021 9:28 AM
20	Percy priest meadows/Harbor landing So much eroding happening from creek water. I've informed Metro Water several times.	1/23/2021 8:51 AM
21	Butler blue water smithspings	1/23/2021 7:26 AM
22	Intersection of Hamilton Church and Murfreesboro Rd	1/22/2021 2:55 PM
23	In my back yard,,3044 Owendale Dr,,Iol	1/21/2021 12:06 AM
24	Na	1/20/2021 3:42 PM
25	rural hill road	1/20/2021 12:13 PM
26	Stormwater flowing off of Sailboat and street behind on to Bell road property	1/19/2021 10:45 PM
27	Willowbranch Dr. The sewer lines added were put on wrong side of street. The water flows on the opposite side. Waste of my tax dollars. Rural Hill Rd between Smith Springs and Mossdale	1/19/2021 10:12 PM
28	N/A	1/18/2021 9:30 PM
29	Intersection of Murfreesboro Rd and Bell Rd	1/18/2021 9:06 PM
30	Road floods during bad rain.	1/17/2021 8:36 PM

31	Murfreesboro rd and Mt. View Rd	1/17/2021 8:07 PM
32	Intersection of Murfreesboro and Hamilton Church floods sometimes.	1/17/2021 7:18 PM
33	Not sure	1/17/2021 5:42 PM
34	The entire area has water issues. It's floods. Hamilton Church floods.	1/17/2021 4:49 PM
35	Cedarcliff rd	1/16/2021 2:07 PM
36	Murfreesboro Rd near Edge of Lake. Water runs off Murfreesboro Rd into yards located on Scott Valley Dr., flooding Duplex buildings crawlspaces	1/15/2021 8:31 PM
37	Hamilton church and Murfreesboro road	1/15/2021 11:16 AM
38	Possibly Bell Rd and Murfreesboro Rd intersection. It is in a lower-lying area	1/14/2021 5:13 PM
39	East fork Hamilton creek	1/13/2021 2:12 PM
40	not sure	1/13/2021 12:07 PM
41	Under the under pass of I24 and bell road	1/12/2021 9:49 PM
42	Too many to name	1/12/2021 9:01 PM
43	We have the Mill Creek running behind my house in Cane Ridge Farms	1/12/2021 7:15 PM
44	Under the train tracks before I24 W ramp	1/12/2021 5:56 PM
45	Near krystals	1/12/2021 5:40 PM
46	Corner of Murfreesboro Pike and Hamilton Church	1/12/2021 2:48 PM
47	Not aware	1/12/2021 2:02 PM
48	On owendale	1/12/2021 11:29 AM
49	Antioch Pike	1/12/2021 10:05 AM
50	Mt View/Murfreesboro Rd. Hamilton Church/Murfreesboro Rd	1/11/2021 11:06 PM
51	Hamilton church at Murfreesboro rd	1/11/2021 10:52 PM
52	Anderson rd	1/11/2021 10:01 PM
53	Not sure. Near by Nashboro blvd floods all the time.	1/11/2021 8:48 PM
54	In front of Publix on Murfreesboro Road.	1/11/2021 8:36 PM
55	Near Mt. View rd and Murfreesboro rd.	1/11/2021 8:11 PM
56	I know there are areas of Anderson Rd in the subdivisions that due to landscaping with added shallow crawl spaces that get flooded during a good downpour.	1/11/2021 5:22 PM
57	Old stormwater ditches created decades ago have filled in or otherwise leveled off over the years. Many are in residential backyards and have not been kept up. As a result, water flows through yards and around foundations instead of via the ditches (or where the ditches were). PLUS some of the stormwater drains and grates have so much trash in, around and on them that they can not function properly.	1/11/2021 4:46 PM
58	Mill creek	1/11/2021 3:35 PM
59	In the highlighted area on the map at the beginning of this survey I have not ever seen a storm water drainage problem.	1/11/2021 12:34 PM
60	Where drainage areas are not maintained, low lying area	1/11/2021 10:37 AM
61	Hamilton Church	1/11/2021 10:37 AM
62	In front of my house	1/11/2021 10:28 AM
63	Millcreek	1/11/2021 9:51 AM
64	My back yard. Owendale. I've been flooded twice in 10 years.	1/11/2021 9:15 AM

65	Murfreesboro road doesn't manage heavy rains very well. Near Hamilton church and past it	1/11/2021 8:46 AM
66	bearded towards Mt View/Summerfield.	1/11/2021 0.27 444
66	Hamilton church road and murfreesboro pike intersection	1/11/2021 8:27 AM
67	Traveling east on Murfreesboro Road right before Hamilton Church.	1/11/2021 8:11 AM
68	hamilton church and murfreesboro road	1/11/2021 8:08 AM
69	At the intersection	1/11/2021 7:36 AM
70	In Edge O Lake behind the houses on the south side of Willowbranch Dr.	1/11/2021 7:14 AM
71	idk	1/11/2021 1:16 AM
72	Corners of intersections	1/10/2021 11:53 PM
73	Hamilton Church, when it pours buckets of rain, the intersection on the side near Walmart gets flooded	1/10/2021 11:47 PM
74	Anderson Rd / Mossdale / Brantley Dr / Rural Hill Rd areas due to increased use, years of maintenance neglect and vegetation over growth.	1/10/2021 11:23 PM
75	Murfreesboro Pike and Hamilton Church	1/10/2021 9:36 PM
76	Blue hole and bell road, Murfreesboro pike and Hamilton church	1/10/2021 9:28 PM
77	Rural hill road	1/10/2021 8:28 PM
78	All along Mill creek	1/10/2021 8:19 PM
79	Bell road, blue hole, Murfreesboro rd around Thompson In	1/10/2021 7:56 PM
80	Bell Rd. Why would funding be limited?	1/10/2021 7:20 PM
81	?	1/10/2021 5:41 PM
82	Smith Springs road	1/10/2021 5:09 PM
83	Murfreesboro and Hamilton Church	1/10/2021 5:01 PM
84	Unsure	1/10/2021 4:52 PM
85	The highway ramps flood frequently.	1/10/2021 4:26 PM
86	Murfreesboro and Mt. View (near new Thorton's)	1/10/2021 4:20 PM
87	Bell Road	1/10/2021 3:33 PM
88	Murfreesboro rd and Hamilton Church	1/10/2021 3:10 PM
89	Nashboro Blvd	1/10/2021 2:26 PM
90	Murfreesboro Pike near the I-24 underpass.	1/10/2021 1:00 PM
91	Anderson rd	1/10/2021 12:52 PM
92	Ezell Harding, front lawn	1/10/2021 8:53 AM
93	None I'm aware of in the study area. Most are aware of blue hole rd & una-Antioch intersection flooding	1/10/2021 2:16 AM
94	All over	1/9/2021 11:46 PM
95	None	1/9/2021 10:02 PM
96	Bell Road between Morris Gentry and Murfreesboro Rd don't drain well enough during heavy rains	1/9/2021 7:29 PM
97	Anderson Rd. Smith Springs	1/9/2021 7:21 PM
98	Hamilton	1/9/2021 3:37 PM
99	Residential streets. Since repaying, they no longer direct water to the grates and even the number of grates seems to be reduced. This leaves a ton of standing water on the roads	1/9/2021 2:12 PM

100	Water pools quite heavily in front of my house on Mossdale Drive. The street is almost always wet.	1/9/2021 9:35 AM
101	Murfreesboro and Hamilton. Murfreesboro and Mt. View still.	1/9/2021 2:02 AM
102	Hamilton Church Rd	1/8/2021 10:39 PM
103	Intersection of Murfreesboro and Hamilton Church	1/8/2021 9:31 PM
104	Forest Pointe Place	1/8/2021 8:41 PM
105	Hamilton Church and Murfreesboro intersection	1/8/2021 6:20 PM
106	I don't drive in the area enough to know of flooding issues. My neighborhood is fairly decent with storm water.	1/8/2021 5:35 PM
107	All up and down murfreesboro pike because existing storm drains ar not maintenanced regularly nor are there enough	1/8/2021 5:22 PM
108	Hamilton Church and Murf Pike	1/8/2021 5:16 PM
109	Down from walmart on murfressboro rd /hamilton church rd. It floods at that corner when it rains.	1/8/2021 5:07 PM
110	Every time it rains	1/8/2021 5:00 PM

Q43 Which three infrastructure improvements do you most want to see in the area? Select three.



ANSWER CHOICES	RESPONSES	
More and improved bus shelters	23.01%	113
Additional sidewalks/crosswalks	74.34%	365
Traffic signalization/coordination	47.66%	234
More transit	12.83%	63
Parks/publicly accessible open space	54.79%	269
Landscaping/street trees	63.75%	313
Stormwater management	19.14%	94
Bike lanes	23.22%	114
Slower speed limit	35.23%	173
Other (please specify)	10.59%	52
Total Respondents: 491		

#	OTHER (PLEASE SPECIFY)	DATE
1	Cleanup of litter/debris	4/4/2021 10:06 AM
2	Quit putting your favorite subjects up there that you cannot go forward unless you mark them	3/24/2021 12:05 AM
3	More police presence	3/18/2021 2:03 PM
4	stop building, especially all of the strip malls.	2/9/2021 3:07 PM
5	Less crime	2/9/2021 2:47 PM
6	A traffic light by the mi famila entrance	1/29/2021 10:52 AM
7	more green space and set back sidewalks	1/24/2021 9:28 AM
8	Wider Streets on the I24 on ramp and better timing on the Traffic lights	1/21/2021 1:37 PM
9	Fix the potholes in the road. It is unacceptable this hasn't been done	1/19/2021 5:46 PM
10	TRAFFIC CALMING	1/19/2021 8:20 AM
11	Light rail transit	1/19/2021 1:36 AM
12	Less trash	1/18/2021 5:17 PM
13	More working street lights, it always feel extra dark in this area	1/17/2021 7:43 PM
14	This picture is perfect	1/14/2021 10:43 AM
15	Higher police presence to stop drivers from speeding down the turn lanes	1/14/2021 8:30 AM
16	More cosmetic upgrades to make the area look better	1/13/2021 1:56 PM
17	A POLICE PRECINCT	1/13/2021 9:34 AM
18	No	1/12/2021 10:34 PM
19	Regular maintainence tear down abandoned fast food restaurants, plant and maintain grass, concerned about homeless on the street corners	1/12/2021 2:02 PM
20	THERE ARE TOO MANY HILLS IN PARKING LOTS AND BUILDINGS NOT STREET FACING. UNAPPEALING VISUALLY	1/12/2021 12:56 PM
21	need adequate parking. some of these new mixed used spaces lack proper parking. not everyone is in a position to park acres away from entryways. some people dont want to walk mile with bags in arms and babies in strollers. this is still the suburbs, where car culture exists.	1/12/2021 11:27 AM

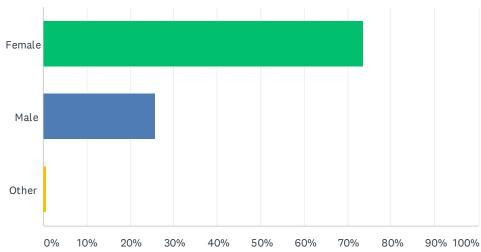
I dont think we should try to be NY. I grew up in one of the BEST planned cities in Amercia, Columbia MD. we experimented alot with different layouts for shopping etc.

	Columbia MD. We experimented alor with american layouts for shopping etc.	
22	No litter.	1/12/2021 10:22 AM
23	Make the neighborhood safer. Get rid of the crime.	1/12/2021 1:50 AM
24	Cleaner streets!!!!	1/11/2021 8:39 PM
25	Police Precinct	1/11/2021 6:53 PM
26	Do not reduce speed limit, reduce stop lights so traffic flows better	1/11/2021 4:56 PM
27	Traffic calming and enforcement. Murfreesboro Pike is drag city. The police crack down once in a while, but the races continue unabated on every other day which is most days. This brings us to a MAJOR issue in this area. WE DO NOT HAVE OUR OWN POLICE DEPARTMENT FOR THIS PART OF TOWN.	1/11/2021 4:46 PM
28	More police presence, slow traffic down instead of the fast speeds everyone is doing	1/11/2021 3:56 PM
29	dont spend any more money - just maintain what we have. save money.	1/11/2021 12:34 PM
30	The Bell/Murfreesboro intersection is a mess for pedestrians, but necessary to access transit stops and sidewalks. This might be a good place for an "X" crosswalk with traffic stopped in all directions. It needs to be timed to allow elderly and disabled folks to move across, but faster and safer than a rectangle which exposes pedestrians to more risk. Obviously this is a problem during rush hours, but I have confidence that the smart people at Metro with experience in this sort of thing will have ideas.	1/11/2021 12:02 PM
31	Smart traffic lights that respond to traffic flow. Not just coordinating the lights we have.	1/11/2021 11:34 AM
32	Police precinct	1/11/2021 11:30 AM
33	Speed bumps in residential neighborhoods with high cut through traffic. Example. HUNTINGBORO TRAIL.	1/11/2021 3:39 AM
34	Speed and Noise control devices or measures implemented.	1/10/2021 11:23 PM
35	Safer area Clean up the area and improve it	1/10/2021 8:57 PM
36	Street lights	1/10/2021 8:51 PM
37	Reengineering of Mboro Rd/Bell Rd Intersection	1/10/2021 8:19 PM
38	More police	1/10/2021 7:59 PM
39	More of a Police presence	1/10/2021 7:32 PM
40	Police cracking down on aggressive and wreckless drivers	1/10/2021 5:51 PM
41	Enough safe parking	1/10/2021 2:40 PM
42	Again, better traffic control. People passing in the center lane etc	1/10/2021 1:31 PM
43	All of these features are desperately needed in the area	1/10/2021 1:24 PM
44	Traffic cameras	1/9/2021 2:12 PM
45	more policing. our substation as promised	1/9/2021 1:38 PM
46	Underground utilities, signage restrictions (see Irvine, CA), manicured landscaping throughout, get rid of beggars on every street corner.	1/9/2021 11:37 AM
47	No drug addicts on our corners	1/9/2021 7:55 AM
48	ART! Public art, murals A spot for food trucks.	1/8/2021 9:18 PM
49	Somewhat of a limited access to main roadways. Medians should be built to prevent left turns close to major intersections and interstates.	1/8/2021 8:29 PM
50	Police presence and lower crime	1/8/2021 5:22 PM
51	People being more responsible for the area	1/8/2021 5:16 PM

132 / 174

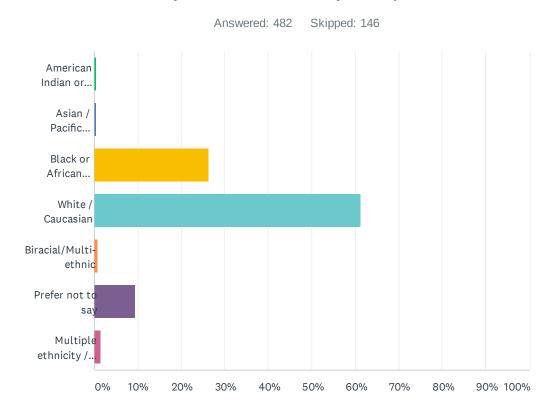
Q44 What is your gender?

Answered: 485 Skipped: 143



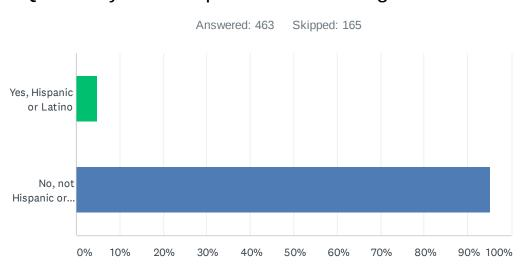
ANSWER CHOICES	RESPONSES	
Female	73.61%	357
Male	25.77%	125
Other	0.62%	3
TOTAL		485

Q45 Which race/ethnicity best describes you? (Please choose only one.)



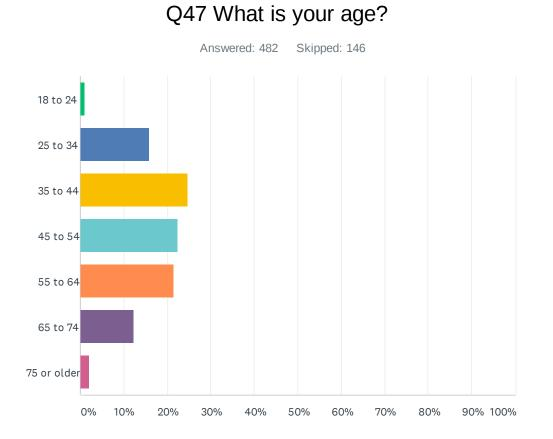
ANSWER CHOICES	RESPONSES	
American Indian or Alaskan Native	0.41%	2
Asian / Pacific Islander	0.41%	2
Black or African American	26.35%	127
White / Caucasian	61.20%	295
Biracial/Multi-ethnic	0.83%	4
Prefer not to say	9.34%	45
Multiple ethnicity / Other (please specify)	1.45%	7
TOTAL		482

#	MULTIPLE ETHNICITY / OTHER (PLEASE SPECIFY)	DATE
1	Blk,native American	3/24/2021 12:44 PM
2	Korean and black	1/18/2021 8:55 PM
3	my whole family is biracial	1/12/2021 11:30 AM
4	I am a meat popsicle	1/11/2021 5:24 PM
5	I prefer not to answer - it should not make ANY difference.	1/11/2021 12:36 PM
6	African - American, White	1/9/2021 6:05 PM
7	Native, white, Spanish, hispanic	1/8/2021 5:28 PM



ANSWER CHOICES	RESPONSES	
Yes, Hispanic or Latino	4.75%	22
No, not Hispanic or Latino	95.25%	441
TOTAL		463

Q46 Are you of Hispanic or Latino origin or descent?



ANSWER CHOICES	RESPONSES
18 to 24	1.04% 5
25 to 34	15.98% 77
35 to 44	24.69% 119
45 to 54	22.41% 108
55 to 64	21.58% 104
65 to 74	12.24% 59
75 or older	2.07% 10
TOTAL	482

Q48 What is the closest intersection to your address in the study area (place of residence, business or property)?

Answered: 424 Skipped: 204

#	RESPONSES	DATE
1	Murfreesboro Rd & Bell Rd	4/30/2021 12:29 PM
2	Bell/Murfreesboro	4/4/2021 10:07 AM
3	Smith Springs Murfreesboro rd and Anderson Bell rd	3/30/2021 7:47 AM
4	Anderson and Smith Springs	3/28/2021 4:42 PM
5	Rural Hill & M'boro Rd	3/26/2021 12:31 AM
6	Hobson Pike	3/25/2021 3:33 PM
7	MBoro/Edge o Lake Dr	3/25/2021 3:12 PM
8	Edge o lake dr. & Murfreesboro pike	3/25/2021 2:54 PM
9	Murfreesboro rd and bell road	3/24/2021 12:44 PM
10	Seasons Drive	3/24/2021 10:06 AM
11	Bell road Smith springs	3/24/2021 12:06 AM
12	Bell / Anderson	3/22/2021 11:18 AM
13	Bell and Murfreesboro rd	3/21/2021 9:54 PM
14	Hamilton Church Rd/Murfreesboro Pike	3/21/2021 5:24 PM
15	Hamilton Church	3/19/2021 12:31 PM
16	Murfreesboro Pike and Pin Hook Rd	3/18/2021 3:36 PM
17	Bell & Smith Springs Road	3/18/2021 2:04 PM
18	Bell & Rural Hill	3/18/2021 7:03 AM
19	Hamilton church	3/17/2021 11:43 PM
20	Bell Road and Nolensville Road	3/2/2021 3:03 PM
21	Bell Road / Murfreesboro Pike	2/15/2021 9:53 AM
22	Bell Road & Murfreesboro Pike	2/13/2021 10:01 PM
23	Hamilton/ mboro	2/12/2021 1:17 PM
24	Cane Ridge Bell Road	2/11/2021 8:54 AM
25	Zelida and Bell	2/10/2021 10:20 PM
26	I live close to both study areas	2/10/2021 8:30 PM
27	Murfreesboro rd and summercrest	2/9/2021 11:21 PM
28	Hamilton Church Murfreesboro Rd	2/9/2021 11:07 PM
29	Hamilton Church/Murfreesboro Rd	2/9/2021 10:25 PM
30	Bell Rd / Murfreesboro Pike	2/9/2021 10:12 PM
31	Murfreesboro Rd & Bell Rd	2/9/2021 9:34 PM

32	Murfreesboro/Hamilton Church	2/9/2021 9:34 PM
33	Murfreesboro RD & Hamilton Church RD	2/9/2021 8:58 PM
34	Murfreesboro Pk./Hamilton Church	2/9/2021 7:49 PM
35	Hamilton Church at Murfreesboro	2/9/2021 7:28 PM
36	Murfreesboro RD/Hamilton Church Road	2/9/2021 5:23 PM
37	hamilton church and murfreesboro	2/9/2021 5:22 PM
38	Hamilton church	2/9/2021 4:32 PM
39	Bell rd Murfreesboro rd	2/9/2021 3:38 PM
40	Bell/Murfreesboro roads	2/9/2021 3:37 PM
41	Murfreesboro Pike and Hamilton Chuch Road	2/9/2021 3:08 PM
42	Murfreesboro rd and rural hill rd	2/9/2021 2:49 PM
43	Murfreesboro Rd/Old Hickory Blvd	2/9/2021 2:40 PM
44	Hamilton church murfreesboro rd	2/9/2021 2:37 PM
45	Bell rd Murfreesboro rd	2/9/2021 2:33 PM
46	Murfreesboro Pike and Hamilton Church	2/9/2021 2:09 PM
47	Mt. View / Murfreesboro Rd	2/9/2021 1:56 PM
48	Hamilton Church/Murfreesboro Rd	2/9/2021 1:20 PM
49	Murfreesboro road in Hamilton Church	2/9/2021 1:18 PM
50	Murfreesboro and Hamilton Church	2/9/2021 12:48 PM
51	Murfreesboro Rd and Hamilton Church	2/3/2021 2:38 PM
52	Hamilton and Murfreesboro	1/31/2021 11:51 AM
53	M'boro pike and Rural Hill Rd.	1/29/2021 4:26 PM
54	Bell rd and Murfeesboro rd	1/29/2021 10:53 AM
55	Murfreesboro Road and Bell Road	1/28/2021 4:22 PM
56	M'boro rd and Hamilton church	1/27/2021 12:35 AM
57	Bell and Rice Rd	1/26/2021 9:17 PM
58	Bell Road/Rural Hill Rd	1/25/2021 9:33 PM
59	Murfreesboro and Forest View Drive	1/24/2021 9:28 AM
60	Murfreesboro Pike	1/23/2021 8:56 PM
61	Murfreesboro/Bell intersection	1/23/2021 8:52 AM
62	Hamilton Church and Murfreesboro rd	1/22/2021 2:56 PM
63	Bell Road and Rice Road	1/21/2021 9:22 PM
64	Murfreesboro/Bell Rd	1/21/2021 7:27 PM
65	hamilton church and murfreesboro road	1/21/2021 3:51 PM
66	Hamilton church and Murfreesboro Road	1/21/2021 1:46 PM
67	bell road murfreesboro road	1/21/2021 12:47 PM
68	Rural hill RD ,Murfreesboro pike and bell rd	1/21/2021 10:36 AM
69	Hamilton church ,,Murfreesboro Rd	1/21/2021 12:07 AM

70	Anderson/Bell Rd.	1/20/2021 8:47 PM
71	Rural Hill Road	1/20/2021 7:46 PM
72	Bell Road	1/20/2021 3:44 PM
73	rural hill road	1/20/2021 12:14 PM
74	Bell Road & Edge O Lake	1/19/2021 10:47 PM
75	Rural Hill & Murfreesboro Rd	1/19/2021 10:13 PM
76	Murfreesboro rd and Dover Glen	1/19/2021 9:31 PM
77	Mt View/HICKORY Hollow	1/19/2021 7:48 PM
78	Murfreesboro Pike + Fairfield	1/19/2021 5:47 PM
79	Murfreesboro and Hamilton Church	1/19/2021 4:59 PM
80	Bell road at Murfreesboro road	1/19/2021 3:44 PM
81	M'Boro at Bell (I live in Edge-O-Lake)	1/19/2021 9:57 AM
82	Bell & murfreesboro rd	1/19/2021 9:39 AM
83	Bell/Murfreesboro	1/19/2021 8:20 AM
84	Bell rd/Murfreesboro pike	1/19/2021 1:37 AM
85	Hamilton Church and Murfreesboro Rd/Pike	1/18/2021 9:31 PM
86	Rural Hill Rd.	1/18/2021 9:29 PM
87	Anderson Rd and Bell Rd	1/18/2021 9:08 PM
88	Bell road and Smith springs	1/18/2021 8:55 PM
89	Hamilton church	1/18/2021 7:49 PM
90	Priest lake drive	1/18/2021 5:18 PM
91	rural hill	1/18/2021 4:52 PM
92	morris gentry, bell road	1/18/2021 2:18 PM
93	Murfreesboro Road/Bell Road	1/18/2021 11:00 AM
94	Murfreesboro rd And my view rd	1/18/2021 10:05 AM
95	Hamilton / Murfreesboro road	1/18/2021 9:44 AM
96	Bell/Murfressboro Road	1/17/2021 9:18 PM
97	Bell and M'boro Rd.	1/17/2021 8:40 PM
98	Hamilton church	1/17/2021 8:38 PM
99	Bell rd	1/17/2021 8:22 PM
100	Hamilton church and Murfreesboro rd	1/17/2021 8:09 PM
101	Murfreesboro Rd and Summercrest Blvd	1/17/2021 8:08 PM
102	Rural hill	1/17/2021 7:44 PM
103	Murfreesboro Pike/Rural Hill Road	1/17/2021 7:31 PM
104	Hamilton Church Rd	1/17/2021 7:30 PM
105	Hamilton Church and Murfreesboro	1/17/2021 7:19 PM
106	Murfreesboro and Hamilton church	1/17/2021 5:43 PM
107	Rural Hill and Mboro Pike	1/17/2021 4:50 PM

108	Bell rd	1/17/2021 8:24 AM
109	Rural Hill/Murfreesboro pk	1/17/2021 3:03 AM
110	Murfreesboro rd	1/16/2021 11:06 PM
111	Murfreesboro	1/16/2021 9:33 PM
112	Anderson and Bell Road	1/16/2021 4:57 PM
113	Bell and Anderson Hamilton mboro rd	1/16/2021 2:09 PM
114	Murfreesboro Rd Edge of Lake	1/15/2021 8:32 PM
115	Murfreesboro Pike & Rural Hill Rd	1/15/2021 7:58 PM
116	Bell/Murfreesboro	1/15/2021 4:35 PM
117	Murfreesboro rd and hamilton church	1/15/2021 12:00 PM
118	Hamilton church and Murfreesboro road	1/15/2021 11:17 AM
119	Murfreesboro Road and Bell	1/14/2021 7:15 PM
120	Murfreesboro Rd & Nashboro Village	1/14/2021 5:14 PM
121	Bell road	1/14/2021 2:35 PM
122	Bell/ Anderson	1/14/2021 10:44 AM
123	Murfreesboro/rural hill	1/14/2021 10:05 AM
124	Hamilton Church at Murfreesboro Rd.	1/14/2021 4:45 AM
125	Bell road and Anderson road	1/13/2021 11:00 PM
126	Smith springs	1/13/2021 10:05 PM
127	Bell Forge Ln	1/13/2021 7:51 PM
128	bell Rd & Bellcrest	1/13/2021 6:52 PM
129	Hamilton Church Rd and Murfreesboro Pike	1/13/2021 5:30 PM
130	Bell Rd/Murfreesboro Rd	1/13/2021 4:35 PM
131	Bell rd Murfreesboro rd	1/13/2021 2:12 PM
132	Bell road/Murfreesboro Road	1/13/2021 2:02 PM
133	Forest view/Murfreesboro road	1/13/2021 1:57 PM
134	Bell Rd and Murfreesboro Rd	1/13/2021 1:44 PM
135	Murfreesboro and Morris Gentry Blvd	1/13/2021 12:08 PM
136	Hamilton Church / Murfreesboro Rd	1/13/2021 10:25 AM
137	Murfreesboro and Bell Road	1/13/2021 9:35 AM
138	Murfreesboro Pike/Hamilton Church	1/13/2021 9:10 AM
139	Bell/Murfreesboro	1/13/2021 7:24 AM
140	Murfreesboro Pike/Hamilton Rd. Bell Rd/Anderson Rd	1/12/2021 10:34 PM
141	Hamilton Church and Murfreesboro Road	1/12/2021 10:31 PM
142	Murfreesboro Road and Rural Hill	1/12/2021 10:00 PM
143	Bell and Mt. View, bell and I-2, bell and Murfreesboro rd, Hamilton church and Murfreesboro rd.4	1/12/2021 9:52 PM
144	Kroger/Nashboro. UNA Antioch and M'boro pike	1/12/2021 9:45 PM
145	Rice rd and Murfreesboros rd	1/12/2021 9:41 PM

146	Bell road / Murfreesboro rd	1/12/2021 9:33 PM
147	Bell rual hill	1/12/2021 9:02 PM
148	Cane Ridge Road	1/12/2021 7:16 PM
149	Hamilton church and Murfreesboro rd	1/12/2021 6:54 PM
150	Murfreesboro Rd	1/12/2021 5:57 PM
151	Bell/ murfreesboro pike	1/12/2021 5:41 PM
152	M'boro Rd/Mt View Rd	1/12/2021 5:41 PM
153	Murfreesboro and Bell	1/12/2021 4:50 PM
154	Murfreesboro and antioch pk	1/12/2021 4:17 PM
155	forest view dr and murfreesboro pike	1/12/2021 3:22 PM
156	Apollo Dr and Antioch Pike	1/12/2021 3:07 PM
157	Zeilda Drive and Murfreesboro Pike	1/12/2021 2:49 PM
158	Bell Road/Murfreesboro Roak	1/12/2021 2:17 PM
159	Bell Road & Morris Gentry Blvd	1/12/2021 2:11 PM
160	Murfreesboro Rd and Forest View	1/12/2021 2:04 PM
161	Bell Road to Murfreesboro Road	1/12/2021 1:56 PM
162	Anderson Rd.	1/12/2021 1:51 PM
163	MBORO/RURAL HILL RD	1/12/2021 12:57 PM
164	bell rd and murfreesboro rd	1/12/2021 12:05 PM
165	Hamilton and murfreesboro rd	1/12/2021 11:30 AM
166	Hamilton Chruch-Murfreesboro / and/ Murfreesboro- Bell rd - equal distance from my house	1/12/2021 11:30 AM
167	Bell road/Murfreesboro	1/12/2021 11:12 AM
168	Bell rd	1/12/2021 11:01 AM
169	Bell Road	1/12/2021 10:23 AM
170	Murfreesboro RoAd/Antioch Pike	1/12/2021 10:06 AM
171	Hamilton church crossing and Murfreesboro pike	1/12/2021 9:48 AM
172	Bell Road/Murfreesboro Road	1/12/2021 9:41 AM
173	Bell Rd and Smith Springs Rd	1/12/2021 9:24 AM
174	Hamilton Church and Owendale Drive	1/12/2021 9:12 AM
175	Una Antioch Pike	1/12/2021 8:13 AM
176	Hobson pike and mount view	1/12/2021 7:33 AM
177	Bell and Murfreesboro Rd	1/12/2021 6:57 AM
178	Rural hill @ murfreesboro or Hamilton church	1/12/2021 2:40 AM
179	Murfreesboro and Hamilton church	1/12/2021 1:51 AM
180	Bell RD @ Murfreesboro	1/12/2021 1:29 AM
181	LaVergne Couchville & Murfreesboro	1/11/2021 11:42 PM
182	OHB/Murfreesboro Rd	1/11/2021 11:07 PM
183	Pinhook rd	1/11/2021 10:53 PM

184	Hamilton Church/Murfreesboro Rd	1/11/2021 10:16 PM
185	Hamilton church Murfreesboro rd	1/11/2021 10:10 PM
186	Anderson Rd and Bell Rd	1/11/2021 9:54 PM
187	Anderson rd and bell rd	1/11/2021 8:50 PM
188	Mufferboro Rd	1/11/2021 8:42 PM
189	Hamilton Road and Murfreesboro Road	1/11/2021 8:37 PM
190	Murfreesboro & una antioch pike	1/11/2021 7:50 PM
191	Mufreesboro Pike and Rural Hill Road	1/11/2021 7:34 PM
192	Hamilton church/Murfreesboro pike	1/11/2021 7:13 PM
192	Hamilton crossing and Murfreesboro	1/11/2021 7:13 P.M 1/11/2021 6:59 PM
193	Murfreesboro and Hobson Pike	1/11/2021 0:53 PM
194	Hamilton church and bell Road	1/11/2021 6:30 PM
196	Bell Road and Anderson Road	1/11/2021 5:24 PM 1/11/2021 4:57 PM
197		
198		1/11/2021 4:49 PM
199	Bell Rd @ Anderson Rd	1/11/2021 4:48 PM
200	Murf Pike/Bell Rd	1/11/2021 4:40 PM
201	Anderson/ Smith springs	1/11/2021 4:36 PM
202	Hamilton Church	1/11/2021 3:57 PM
203	Hamilton Church Rd and Murfreesboro Pike	1/11/2021 3:52 PM
204	Mt view road and Hobson pike	1/11/2021 3:36 PM
205	Bell at murfreeaboro	1/11/2021 3:20 PM
206	Murfreesboro Rd and Hamilton Church	1/11/2021 2:51 PM
207	Anderson and Bell Road	1/11/2021 2:50 PM
208	Edge O'Lake	1/11/2021 2:39 PM
209	Murfreesboro/bell	1/11/2021 1:58 PM
210	Hamilton Church and Murfreesboro Roads	1/11/2021 1:53 PM
211	Bell Road / Murfreesboro Road	1/11/2021 1:50 PM
212	Mboro Road - Bell Road	1/11/2021 1:43 PM
213	murfreesboro road and hamilton crossings	1/11/2021 1:35 PM
214	Murfessboro Rd and Mt. View	1/11/2021 12:55 PM
215	Hamilton Church and Murfreesboro Road	1/11/2021 12:41 PM
216	Bell Rd at Murfreesboro Pk	1/11/2021 12:36 PM
217	Hamilton church and mboro	1/11/2021 12:34 PM
218	Bell/Anderson Road	1/11/2021 12:02 PM
219	Bell and Murfreesboro	1/11/2021 11:37 AM
220	Hamilton Church	1/11/2021 11:36 AM
221	Anderson/Smith Springs	1/11/2021 11:30 AM

222	Anderson and bell	1/11/2021 11:17 AM
223	Bell Rd/Smith Springs Rd	1/11/2021 10:41 AM
224	Hamilton Church and Murfreesboro Pike	1/11/2021 10:38 AM
225	Mt View and Hamilton Church Rd	1/11/2021 10:38 AM
226	Maxwell road and murfreesboro road	1/11/2021 10:29 AM
227	Anderson and Bell Road	1/11/2021 10:22 AM
228	Forestview and Murfreesboro Road	1/11/2021 9:52 AM
229	Anderson/Owendale Drive	1/11/2021 9:16 AM
230	Murfreesboro rd and old hickory Blvd near Starwood	1/11/2021 8:47 AM
231	murfreesboro/bell rd	1/11/2021 8:45 AM
232	Mt View and Murfeesboro Road	1/11/2021 8:44 AM
233	Not sure exactly.	1/11/2021 8:39 AM
234	Murfreesboro rd	1/11/2021 8:33 AM
235	Bell road murfreesboro pike	1/11/2021 8:28 AM
236	Mboro/bell	1/11/2021 8:23 AM
237	Bell & Murfreesboro	1/11/2021 8:21 AM
238	Rural Hill Rd/Bell Rd	1/11/2021 8:18 AM
239	Rural hill and Murfreesboro	1/11/2021 8:13 AM
240	murfreesboro bell road	1/11/2021 8:09 AM
241	piccadilly row/una antioch	1/11/2021 7:53 AM
242	Smith Springs and Murfreesboro Road	1/11/2021 7:44 AM
243	3 miles	1/11/2021 7:37 AM
244	Waldron Rd	1/11/2021 7:28 AM
245	Bell road & Anderson	1/11/2021 7:19 AM
246	Bell Rd & Murfreesboro Rd	1/11/2021 7:14 AM
247	Rural Hill & Murfreesboro Rd	1/11/2021 6:34 AM
248	Murfreesboro pike & bell road	1/11/2021 6:33 AM
249	Bell Rd at Murfreesboro	1/11/2021 5:53 AM
250	Murfreesboro and Hamilton Church	1/11/2021 5:18 AM
251	Rural hill/Murfreesboro Rd	1/11/2021 4:49 AM
252	Hamilton church & murfreesboro rd.	1/11/2021 3:41 AM
253	Hamilton Chirch/Murfreesboro Road	1/11/2021 2:02 AM
254	Murfreesboro Rd/Bell Rd	1/11/2021 1:28 AM
255	murfreesboro rd and rural hill	1/11/2021 1:22 AM
256	Bell road and Murfreesboro pike	1/10/2021 11:55 PM
257	Murfreesboro and Nashboro	1/10/2021 11:48 PM
258	Anderson Road / Mossdale Drive	1/10/2021 11:26 PM
259	Hamilton and Murfreesboro	1/10/2021 10:32 PM

281Bell and MurfreesboroJ1/0/2021 10.15 PM282Bell and woodand pointeJ1/0/2021 10.03 PM283Rural Hill and Murfreesboro Rd.J1/0/2021 9.49 PM284Murfreesboro/bell rdJ1/0/2021 9.49 PM286Rural Hill and Murfreesboro PikeJ1/0/2021 9.49 PM286Murfreesboro/bell rdJ1/0/2021 9.31 PM287Hamilton church and Murfreesboro roadJ1/0/2021 9.12 PM288Murfreesboro/bell rdJ1/0/2021 9.12 PM289Bell and MurfreesboroJ1/0/2021 9.12 PM280Bank of AmericaJ1/0/2021 9.12 PM271Anderson RdJ1/0/2021 8.58 PM272Bell and MurfreesboroJ1/0/2021 8.58 PM273Murfreesboro/bell rdJ1/0/2021 8.58 PM274Anderson RdJ1/0/2021 8.58 PM275Murfreesboro and BellJ1/0/2021 8.59 PM276Hobos n Pike and Hamilton Church RoadJ1/0/2021 8.37 PM277Murfreesboro and Bell rdJ1/0/2021 8.37 PM278Murfreesboro And Bell rdJ1/0/2021 8.37 PM279Murfreesboro Rd Lavergne couchville pkJ1/0/2021 8.37 PM279Murfreesboro Pke and Bell RoadJ1/0/2021 7.57 PM280Bell Road/Mboro RdJ1/0/2021 7.57 PM281Murfreesboro Pke and Hamilton Church RoadJ1/0/2021 7.57 PM282Ruad Murfreesboro PikeJ1/0/2021 7.55 PM284Bell Road/Mboro RdJ1/0/2021 7.55 PM285Murfreesboro Rd A Hamilton Church RoadJ1/0/2021 7.55 PM286Ha	260	Hamilton Church Rd. & Murfreeboro Pike.	1/10/2021 10:17 PM
262Bell and woordland pointeJ1/0/2021 10:39 PM263Rural Hill and Murfreesboro Rd.J1/0/2021 9:59 PM264Murfreesboro/bell rdJ1/0/2021 9:39 PM265Rural Hill and Murfreesboro PikeJ1/0/2021 9:31 PM266Murfreesboro pikeJ1/0/2021 9:31 PM267Hamilton church and Murfreesboro roadJ1/0/2021 9:31 PM268Murfreesboro/bell rdJ1/0/2021 9:31 PM269Bell and MurfreesboroJ1/0/2021 9:31 PM270Bark of AmeicaJ1/0/2021 9:31 PM271Anderson RdJ1/0/2021 9:32 PM272Bell and hurifreesboroJ1/0/2021 9:31 PM273Hamilton churchJ1/0/2021 9:32 PM274Hobson Pike and Hamilton Church RoadJ1/0/2021 8:53 PM275Murfreesboro and bell rdJ1/0/2021 8:52 PM276Murfreesboro and BellJ1/0/2021 8:32 PM277Murfreesboro and Bell RoadJ1/0/2021 8:32 PM278Murfreesboro Rd, Lavergne couchville pkJ1/0/2021 8:32 PM279Murfreesboro Rd, Lavergne couchville pkJ1/0/2021 8:32 PM279Murfreesboro Rd, Lavergne couchville pkJ1/0/2021 8:32 PM280Bell Road/Mboro RdJ1/0/2021 7:33 PM281Hamilton Church RdJ1/0/2021 7:32 PM282Ruad Hulferesboro RdJ1/0/2021 7:63 PM284Hamilton Church RdJ1/0/2021 7:63 PM285Murfreesboro RdJ1/0/2021 7:63 PM286Murfreesboro rd/bell rdJ1/0/2021 7:63 PM287Hamilton Church	261	Bell and Murfreesboro	1/10/2021 10:15 PM
263Rural Hill and Murfreesboro Rd.J10/2021 9:39 PM264Murfreesboro/bell rdJ10/2021 9:39 PM265Rural Hill and Murfreesboro PikeJ10/2021 9:31 PM266Murfreesboro pikeJ10/2021 9:31 PM267Hamilton church and Murfreesboro roadJ10/2021 9:31 PM268Murfreesboro/bell rdJ10/2021 9:12 PM269Bell and Murtreesboro roadJ10/2021 9:12 PM269Bell and MurtreesboroJ10/2021 9:14 PM270Bank of AmericaJ10/2021 9:13 PM271Anderson RdJ10/2021 8:58 PM272Bell and hamilton churchJ10/2021 8:35 PM273Hamilton churchJ10/2021 8:35 PM274Hobson Pike and Hamilton Church RoadJ10/2021 8:32 PM275Murfreesboro Rd Levergne couchville pkJ10/2021 8:32 PM276Mboro and BellJ10/2021 8:32 PM277Murfreesboro Rd Levergne couchville pkJ10/2021 8:32 PM278Murfreesboro Rd Levergne couchville pkJ10/2021 8:32 PM279Murfreesboro Rd Levergne couchville pkJ10/2021 7:32 PM279Murfreesboro Rd Levergne couchville pkJ10/2021 7:32 PM280Bell Road/Mboro RdJ10/2021 7:33 PM281Murfreesboro Rd And Bell RoadJ10/2021 7:32 PM282Rural Hillin Church, murfreesboro pikeJ10/2021 7:32 PM283Murfreesboro Rd And Bell RoadJ10/2021 7:32 PM284Bell Road Murfreesboro PikeJ10/2021 7:32 PM285Murfreesboro Rd A Lavergne CouchvilleJ1			
265Rural Hill and Murfreesboro Pike1/10/2021 9:39 PM266Murfreesboro pike1/10/2021 9:31 PM267Hamilton church and Murfreesboro road1/10/2021 9:12 PM268Murfreesboro/bell rd1/10/2021 9:12 PM269Bell and Murfreesboro1/10/2021 9:14 PM270Bank of America1/10/2021 8:58 PM271Anderson Rd1/10/2021 8:58 PM272Bell and hamilton church1/10/2021 8:58 PM273Hamilton church1/10/2021 8:59 PM274Hobson Pike and Hamilton Church Road1/10/2021 8:59 PM275Murfreesboro and bell rd1/10/2021 8:39 PM276Mboro and Bell1/10/2021 8:39 PM277Murfreesboro and bell rd1/10/2021 8:39 PM278Murfreesboro and Hamilton Church Road1/10/2021 8:29 PM279Murfreesboro Rd, Lavergne couchville pk1/10/2021 7:37 PM279Murfreesboro Pike and Bell Road1/10/2021 7:33 PM280Bell Road/Mboro Rd1/10/2021 7:33 PM281Murfreesboro Rd1/10/2021 7:39 PM284Bell Road Murfreesboro Rd1/10/2021 7:05 PM285Murfreesboro Rd1/10/2021 6:49 PM286Murfreesboro Rd1/10/2021 6:49 PM287Murfreesboro Rd1/10/2021 6:52 PM288Hamilton Church rd1/10/2021 5:52 PM289Murfreesboro Rde1/10/2021 5:52 PM280Murfreesboro Rde1/10/2021 5:52 PM281Hamilton Church and Murfreesboro Pike1/10/2021 5:52 PM	263		1/10/2021 9:59 PM
266Murfreesboro pike1/10/2021 9:31 PM267Hamilton church and Murfreesboro road1/10/2021 9:12 PM268Murfreesboro/bell rd1/10/2021 9:14 PM269Bell and Murfreesboro1/10/2021 9:14 PM270Bank of America1/10/2021 8:58 PM271Anderson Rd1/10/2021 8:58 PM272Bell and hamilton church1/10/2021 8:59 PM273Hamilton church1/10/2021 8:59 PM274Hobson Pike and Hamilton Church Road1/10/2021 8:59 PM275Murfreesboro and bell rd1/10/2021 8:59 PM276Murfreesboro and bell rd1/10/2021 8:32 PM277Murfreesboro and bell rd1/10/2021 8:20 PM278Murfreesboro Rd, Lavergne couchville pk1/10/2021 8:20 PM279Murfreesboro Rd, Lavergne couchville pk1/10/2021 7:37 PM278Murfreesboro Rd1/10/2021 7:37 PM280Bell Road/Mboro Rd1/10/2021 7:30 PM281Hamilton church, murfreesboro pike1/10/2021 7:30 PM283Hamilton church, murfreesboro pike1/10/2021 7:05 PM284Bell Rd and Murfreesboro Rike1/10/2021 5:27 PM285Murfreesboro R & al Lavergne Couchville1/10/2021 7:05 PM286Murfreesboro R & Lavergne Couchville1/10/2021 5:27 PM287Murfreesboro R & Lavergne Couchville1/10/2021 5:27 PM288Hamilton Church and Murfreesboro Pike1/10/2021 5:27 PM289murfreesboro R & Lavergne Couchville1/10/2021 5:27 PM280Murfreesboro R	264	Murfreesboro/bell rd	1/10/2021 9:49 PM
267Hamilton church and Murfreesboro road1/10/2021 9:21 PM268Murfreesboro/bell rd1/10/2021 9:14 PM269Bell and Murfreesboro1/10/2021 9:14 PM270Bank of America1/10/2021 8:58 PM271Anderson Rd1/10/2021 8:58 PM272Bell and hamilton church1/10/2021 8:59 PM273Hamilton church1/10/2021 8:59 PM274Hobson Pike and Hamilton Church Road1/10/2021 8:35 PM275Murfreesboro and bell rd1/10/2021 8:35 PM276Mboro and Bell1/10/2021 8:29 PM277Murfreesboro Rd, Lavergne couchville pk1/10/2021 8:20 PM278Murfreesboro Rd, Lavergne couchville pk1/10/2021 7:37 PM279Murfreesboro Pike and Hamilton Church Rd1/10/2021 7:37 PM279Murfreesboro Pike and Hamilton Church Rd1/10/2021 7:37 PM279Murfreesboro Pike and Hamilton Church Rd1/10/2021 7:37 PM280Bell Road//Mbora Rd1/10/2021 7:05 PM281Murfreesboro Rd Hamilton Church Rd1/10/2021 7:05 PM283Hamilton church , murfreesboro pike1/10/2021 7:05 PM284Bell Road Murfreesboro Rd1/10/2021 7:05 PM285Murfreesboro Rd & Lavergne Couchville1/10/2021 5:24 PM286Murfreesboro Rd & Lavergne Couchville1/10/2021 5:25 PM287Murfreesboro Rd & Lavergne Couchville1/10/2021 5:24 PM288Hamilton Church rd1/10/2021 5:25 PM289murfreesboro Rd & Lavergne Couchville1/10/2021 5:25 PM	265	Rural Hill and Murfreesboro Pike	1/10/2021 9:39 PM
288Murtreesboro/bell rdJ/J0/2021 9:17 PM299Bell and MurfreesboroJ/J0/2021 9:14 PM270Bank of AmericaJ/J0/2021 8:58 PM271Anderson RdJ/J0/2021 8:58 PM272Bell and hamilton churchJ/J0/2021 8:51 PM273Hamilton churchJ/J0/2021 8:75 PM274Hobson Pike and Hamilton Church RoadJ/J0/2021 8:75 PM275Murfreesboro and bell rdJ/J0/2021 8:29 PM276Mooro and BellJ/J0/2021 8:20 PM277Murfreesboro and hell RoadJ/J0/2021 8:20 PM278Murfreesboro Rd, Lavergne couchville pkJ/J0/2021 8:20 PM279Murfreesboro Rd, Lavergne couchville pkJ/J0/2021 7:37 PM279Murfreesboro Rd, Lavergne couchville pkJ/J0/2021 7:33 PM280Bell Road/Mboro RdJ/J0/2021 7:33 PM281Murfreesboro Rd Hamilton Church RdJ/J0/2021 7:35 PM283Hamilton church, murfreesboro pikeJ/J0/2021 7:35 PM284Bell Road/Mboro RdJ/J0/2021 7:05 PM285Murfreesboro Rd ellJ/J0/2021 6:44 PM286Murfreesboro rd/Bell rdJ/J0/2021 6:42 PM287Murfreesboro rd/Bell rdJ/J0/2021 6:42 PM288Hamilton Church and Murfreesboro PikeJ/J0/2021 5:22 PM289Murfreesboro rd/Bell rdJ/J0/2021 5:22 PM280Murfreesboro rd/Bell rdJ/J0/2021 5:22 PM281Hamilton Church and Murfreesboro PikeJ/J0/2021 5:15 PM282Hamilton Church and Murfreesboro PikeJ/J0/2021 5:15 P	266	Murfreesboro pike	1/10/2021 9:31 PM
269Bell and MurfreesboroJ/J0/2021 9:14 PM270Bank of AmericaJ/J0/2021 8:58 PM271Anderson RdJ/J0/2021 8:58 PM272Bell and hamilton churchJ/J0/2021 8:51 PM273Hamilton churchJ/J0/2021 8:35 PM274Hobson Pike and Hamilton Church RoadJ/J0/2021 8:35 PM275Murfreesboro and bell rdJ/J0/2021 8:29 PM276Morroan dBellJ/J0/2021 8:29 PM277Murfreesboro and Hamilton ChurchJ/J0/2021 8:20 PM278Murfreesboro and Hamilton ChurchJ/J0/2021 8:20 PM279Murfreesboro Rd, Lavergne couchville pkJ/J0/2021 7:37 PM279Murfreesboro Pike and Bell RoadJ/J0/2021 7:37 PM280Bell Road/Mooro RdJ/J0/2021 7:33 PM281Murfreesboro Pk and Hamilton Church RdJ/J0/2021 7:33 PM283Hamilton church, murfreesboro pikeJ/J0/2021 7:05 PM284Bell Rd and Murfreesboro RdJ/J0/2021 7:05 PM285Murfreesboro RdJ/J0/2021 7:05 PM286Murfreesboro RdJ/J0/2021 5:52 PM287Murfreesboro RdJ/J0/2021 5:52 PM288Hamilton Church and Murfreesboro PikeJ/J0/2021 5:52 PM289Murfreesboro Rd & Laverge CouchvilleJ/J0/2021 5:25 PM280Murfreesboro Rd & Laverge CouchvilleJ/J0/2021 5:25 PM281Hamilton Church and Murfreesboro PikeJ/J0/2021 5:25 PM282Hamilton Church and Murfreesboro PikeJ/J0/2021 5:15 PM283Hamilton Church and Murfreesboro Pik	267	Hamilton church and Murfreesboro road	1/10/2021 9:21 PM
270Bank of AmericaJ/J0/2021 8:58 PM271Anderson RdJ/J0/2021 8:58 PM272Bell and hamilton churchJ/J0/2021 8:51 PM273Hamilton churchJ/J0/2021 8:37 PM274Hobson Pike and Hamilton Church RoadJ/J0/2021 8:32 PM275Murfreesboro and bell rdJ/J0/2021 8:29 PM276Moor and BellJ/J0/2021 8:29 PM277Murfreesboro and Hamilton ChurchJ/J0/2021 8:29 PM278Murfreesboro and Hamilton ChurchJ/J0/2021 8:29 PM279Murfreesboro Rd, Lavergne couchville pkJ/J0/2021 8:29 PM278Murfreesboro Rd, Lavergne couchville pkJ/J0/2021 7:37 PM279Murfreesboro Rd, Lavergne couchville pkJ/J0/2021 7:37 PM279Murfreesboro RdJ/J0/2021 7:37 PM281Bell Road/Mboro RdJ/J0/2021 7:37 PM282Rrat hillJ/J0/2021 7:35 PM283Hamilton church, murfreesboro pikeJ/J0/2021 7:05 PM284Bell Rd and Murfreesboro PikeJ/J0/2021 7:05 PM285Murfreesboro Rd & Lavergne CouchvilleJ/J0/2021 7:05 PM286Murfreesboro Rd & Lavergne CouchvilleJ/J0/2021 5:25 PM287Murfreesboro Rd & Lavergne CouchvilleJ/J0/2021 5:25 PM288Hamilton Church and Murfreesboro PikeJ/J0/2021 5:21 PM289Murfreesboro Rd & Lavergne CouchvilleJ/J0/2021 5:21 PM280Murfreesboro Rd and hamilton church RdJ/J0/2021 5:12 PM281Hamilton Church and Murfreesboro PikeJ/J0/2021 5:13 PM28	268	Murfreesboro/bell rd	1/10/2021 9:17 PM
271 Anderson Rd 1/10/2021 8:58 PM 272 Bell and hamilton church 1/10/2021 8:51 PM 273 Hamilton church 1/10/2021 8:35 PM 274 Hobson Pike and Hamilton Church Road 1/10/2021 8:35 PM 275 Murfreesboro and bell rd 1/10/2021 8:20 PM 276 Mboro and Bell 1/10/2021 8:20 PM 277 Murfreesboro and Hamilton Church 1/10/2021 8:20 PM 278 Murfreesboro Rd, Lavergne couchville pk 1/10/2021 7:37 PM 279 Murfreesboro Rd, Lavergne couchville pk 1/10/2021 7:33 PM 280 Bell Road/Mboro Rd 1/10/2021 7:33 PM 281 Murfreesboro Pk and Bell Road 1/10/2021 7:33 PM 282 Rural hill 1/10/2021 7:35 PM 283 Hamilton church, murfreesboro pike 1/10/2021 7:05 PM 284 Bell Road Murfreesboro Rd 1/10/2021 7:05 PM 285 Murfreesboro Rd/bell rd 1/10/2021 6:26 PM 286 Murfreesboro Rd/bell rd 1/10/2021 5:26 PM 287 Murfreesboro Rd & Lavergne Couchville 1/10/2021 5:26 PM 288 Hamilton Church and Murfreesboro Pike 1/10/2021 5:26 PM <td>269</td> <td>Bell and Murfreesboro</td> <td>1/10/2021 9:14 PM</td>	269	Bell and Murfreesboro	1/10/2021 9:14 PM
272Bell and hamilton church110/2021 8:31 PM273Hamilton church110/2021 8:35 PM274Hobson Pike and Hamilton Church Road110/2021 8:35 PM275Mufreesboro and bell rd110/2021 8:20 PM276Mboro and Bell110/2021 8:20 PM277Mufreesboro and Hamilton Church110/2021 8:20 PM278Mufreesboro and Hamilton Church110/2021 8:20 PM279Mufreesboro Rd, Lavergne couchville pk110/2021 7:37 PM279Mufreesboro Rd, Lavergne couchville pk110/2021 7:33 PM280Bell Road/Mboro Rd110/2021 7:33 PM281Mufreesboro Pike and Bell Road110/2021 7:37 PM282Rural hill110/2021 7:37 PM283Hamilton church, mufreesboro pike110/2021 7:05 PM284Bell Road/Mboro Rd110/2021 7:05 PM285Mufreesboro Rd & Lavergne Couchville110/2021 7:05 PM286Mufreesboro Rd & Lavergne Couchville110/2021 5:25 PM287Murfreesboro Rd & Lavergne Couchville110/2021 5:25 PM288Hamilton Church and Mufreesboro Pike110/2021 5:21 PM289murpheesboro rd and hamilton church rd110/2021 5:21 PM290Mufreesboro and bell110/2021 5:21 PM291Hamilton church and Mufreesboro Pike110/2021 5:21 PM292Hamilton church and Mufreesboro Pike110/2021 5:21 PM293murpheesboro and bell110/2021 5:21 PM294Mufreesboro Rd & Hobson Pike110/2021 5:02 PM295Mufreesboro Rd	270	Bank of America	1/10/2021 8:58 PM
273Hamilton church1/10/2021 8:47 PM274Hobson Pike and Hamilton Church Road1/10/2021 8:35 PM275Murfreesboro and bell rd1/10/2021 8:29 PM276Mboro and Bell1/10/2021 8:20 PM277Murfreesboro Rd Hamilton Church1/10/2021 8:02 PM278Murfreesboro Rd, Lavergne couchville pk1/10/2021 7:57 PM279Murfreesboro Pike and Bell Road1/10/2021 7:33 PM280Bell Road/Mboro Rd1/10/2021 7:33 PM281Murfreesboro Pike and Hamilton Church Rd1/10/2021 7:05 PM282Rural hill1/10/2021 7:05 PM283Hamilton church , murfreesboro pike1/10/2021 7:05 PM284Bell Road Murfreesboro Rd1/10/2021 7:05 PM285Murfreesboro Rd1/10/2021 7:05 PM286Murfreesboro Rd1/10/2021 7:05 PM287Murfreesboro Rd1/10/2021 7:05 PM288Hamilton church , murfreesboro Pike1/10/2021 5:25 PM289Murfreesboro Rd & Lavernge Couchville1/10/2021 5:25 PM289Murfreesboro Rd & Lavernge Couchville1/10/2021 5:21 PM280Murfreesboro and bell1/10/2021 5:21 PM281Hamilton church and Murfreesboro Pike1/10/2021 5:21 PM282Hamilton church and Murfreesboro Pike1/10/2021 5:15 PM283Inarien church and Murfreesboro Pike1/10/2021 5:15 PM294Hamilton church nd1/10/2021 5:02 PM295Murfreesboro Rd & Hobson Pk1/10/2021 5:01 PM295Murfreesboro Rd & Hobson P	271	Anderson Rd	1/10/2021 8:58 PM
274 Hobson Pike and Hamilton Church Road 1/10/2021 8:35 PM 275 Mufreesboro and bell rd 1/10/2021 8:29 PM 276 Mboro and Bell 1/10/2021 8:29 PM 277 Mufreesboro and Hamilton Church 1/10/2021 8:20 PM 278 Mufreesboro and Hamilton Church 1/10/2021 8:20 PM 279 Mufreesboro Rd, Lavergne couchville pk 1/10/2021 7:37 PM 280 Bell Road/Mboro Rd 1/10/2021 7:33 PM 281 Mufreesboro Pike and Bell Road 1/10/2021 7:31 PM 282 Rural hill 1/10/2021 7:05 PM 283 Hamilton church nurfreesboro pike 1/10/2021 7:05 PM 284 Bell R dand Mufreesboro Rd 1/10/2021 7:05 PM 285 Mufreesboro Rd & Lavergne Couchville 1/10/2021 5:52 PM 286 Mufreesboro Rd & Lavergne Couchville 1/10/2021 5:52 PM 287 Murfreesboro and bell 1/10/2021 5:52 PM 288 Hamilton church and Mufreesboro Pike 1/10/2021 5:52 PM 290 Murfreesboro and bell 1/10/2021 5:15 PM 291 Hamilton church and Mufreesboro Pike 1/10/2021 5:15 PM <td>272</td> <td>Bell and hamilton church</td> <td>1/10/2021 8:51 PM</td>	272	Bell and hamilton church	1/10/2021 8:51 PM
275Mufreesboro and bell rdJ10/2021 8:29 PM276Mboro and BellJ10/2021 8:20 PM277Mufreesboro and Hamilton ChurchJ10/2021 8:02 PM278Mufreesboro Rd, Lavergne couchville pkJ10/2021 7:57 PM279Mufreesboro Rd, Lavergne couchville pkJ10/2021 7:33 PM279Bell Road/Mboro RdJ10/2021 7:33 PM280Bell Road/Mboro RdJ10/2021 7:33 PM281Mufreesboro Pk and Hamilton Church RdJ10/2021 7:05 PM282Rural hillJ10/2021 7:05 PM283Hamilton church , mufreesboro pikeJ10/2021 7:05 PM284Bell Rd and Mufreesboro RdJ10/2021 6:44 PM285Mufreesboro Rd, Lavergne CouchvilleJ10/2021 6:44 PM286Mufreesboro Rd & Lavergne CouchvilleJ10/2021 5:52 PM287Murfreesboro Rd & Lavergne CouchvilleJ10/2021 5:52 PM288Hamilton Church and Mufreesboro PikeJ10/2021 5:52 PM289murpheesboro Rd & Lavergne CouchvilleJ10/2021 5:52 PM289Mufreesboro Rd and hamilton church rdJ10/2021 5:52 PM289Mufreesboro and bellJ10/2021 5:51 PM290Mufreesboro and bellJ10/2021 5:51 PM291Hamilton church and Mufreesboro pikeJ10/2021 5:50 PM292Hamilton churchJ10/2021 5:50 PM293 <td>273</td> <td>Hamilton church</td> <td>1/10/2021 8:47 PM</td>	273	Hamilton church	1/10/2021 8:47 PM
276Mboro and Bell1/10/201 8:20 PM277Murfreesboro and Hamilton Church1/10/2021 8:02 PM278Murfreesboro Rd, Lavergne couchville pk1/10/2021 7:57 PM279Murfreesboro Pike and Bell Road1/10/2021 7:33 PM280Bell Road/Mboro Rd1/10/2021 7:33 PM281Murfreesboro Pike and Hamilton Church Rd1/10/2021 7:21 PM282Rural hill1/10/2021 7:25 PM283Hamilton church, murfreesboro pike1/10/2021 7:05 PM284Bell Ro and Murfreesboro Rd1/10/2021 6:44 PM285Murfreesboro rd/bell rd1/10/201 6:44 PM286Murfreesboro Rd & Lavernge Couchville1/10/201 5:2 PM287Murfreesboro Rd & Lavernge Couchville1/10/201 5:2 PM288Hamilton Church and Murfreesboro Pike1/10/201 5:2 PM289murpheesboro rd and hamilton church rd1/10/201 5:2 PM289Murfreesboro Rd & Lavernge Couchville1/10/201 5:2 PM289Murfreesboro Rd & Lavernge Couchville1/10/201 5:2 PM289Murfreesboro Rd and Hamilton church rd1/10/201 5:2 PM289Murfreesboro Rd and Hamilton church rd1/10/201 5:2 PM291Hamilton church and Murfreesboro pike1/10/201 5:18 PM292Hamilton church and Murfreesboro pike1/10/201 5:0 PM293rural hill and murfreesboro rd.1/10/201 5:0 PM294Murfreesboro Rd & Hobson Pk1/10/201 5:0 PM295Murfreesboro Rd & Hobson Pk1/10/201 4:5 PM296Murfreesboro Rd & Hobson Pk <td>274</td> <td>Hobson Pike and Hamilton Church Road</td> <td>1/10/2021 8:35 PM</td>	274	Hobson Pike and Hamilton Church Road	1/10/2021 8:35 PM
277Murfreesboro and Hamilton Church1/10/201 8:02 PM278Murfreesboro Rd, Lavergne couchville pk1/10/2021 7:57 PM279Murfreesboro Pike and Bell Road1/10/2021 7:33 PM280Bell Road/Mboro Rd1/10/2021 7:33 PM281Murfreesboro Pk and Hamilton Church Rd1/10/2021 7:21 PM282Rural hill1/10/2021 7:05 PM283Hamilton church , murfreesboro pike1/10/2021 7:05 PM284Bell Rd and Murfreesboro Rd1/10/2021 6:44 PM285Murfreesboro rd/bell rd1/10/2021 6:42 PM286Murfreesboro Rd & Lavernge Couchville1/10/2021 5:52 PM287Murfreesboro Rd & Lavernge Couchville1/10/2021 5:25 PM288Hamilton Church and Murfreesboro Pike1/10/2021 5:26 PM289murpheesboro rd and hamilton church rd1/10/2021 5:21 PM290Murfreesboro rd and hamilton church rd1/10/2021 5:25 PM291Hamilton Church and Murfreesboro Pike1/10/2021 5:15 PM292Hamilton Church and Murfreesboro pike1/10/2021 5:15 PM293rural hill and murfreesboro pike1/10/2021 5:15 PM294Mt View at Murfreesboro Pike1/10/2021 5:02 PM295Murfreesboro Rd & Hobson Pk1/10/2021 4:56 PM296Murfreesboro Road1/10/2021 5:01 PM296Murfreesboro Road1/10/2021 4:56 PM297Murfreesboro Rd & Hobson Pk1/10/2021 4:56 PM298Murfreesboro Rd & Hobson Pk1/10/2021 5:01 PM299Murfreesboro Rd & Hobson Pk1/10/2	275	Murfreesboro and bell rd	1/10/2021 8:29 PM
278Murfreesboro Rd, Lavergne couchville pk1/10/2021 7:57 PM279Murfreesboro Pike and Bell Road1/10/2021 7:33 PM280Bell Road/Mboro Rd1/10/2021 7:33 PM281Murfreesboro Pk and Hamilton Church Rd1/10/2021 7:21 PM282Rural hill1/10/2021 7:05 PM283Hamilton church , murfreesboro pike1/10/2021 6:44 PM284Bell Rd and Murfreesboro Rd1/10/2021 6:44 PM285Murfreesboro rd/bell rd1/10/2021 6:42 PM286Murfreesboro Rd & Lavernge Couchville1/10/2021 6:42 PM287Murpheesboro Rd & Lavernge Couchville1/10/2021 5:25 PM288Hamilton Church and Murfreesboro Pike1/10/2021 5:26 PM289murpheesboro Rd & Lavernge Couchville1/10/2021 5:26 PM289Murfreesboro Rd and hamilton church rd1/10/2021 5:21 PM290Murfreesboro Rd and hamilton church rd1/10/2021 5:13 PM291Hamilton Church and Murfreesboro pike1/10/2021 5:13 PM292Hamilton Church1/10/2021 5:15 PM293Irarl hill and murfreesboro pike1/10/2021 5:05 PM294Murfreesboro Rd.1/10/2021 5:02 PM295Murfreesboro Rd. & Hobson Pk1/10/2021 6:01 PM296Murfreesboro Rd. & Hobson Pk1/10/2021 4:9 PM297Murfreesboro Rd. & Hobson Pk1/10/2021 4:05 PM298Murfreesboro Rd. & Hobson Pk1/10/2021 5:02 PM299Murfreesboro Rd. & Hobson Pk1/10/2021 5:02 PM294Murfreesboro Rd. & Hobson Pk1/10/2021	276	Mboro and Bell	1/10/2021 8:20 PM
279Mufreesboro Pike and Bell Road1/10/2021 7:33 PM280Bell Road/Mboro Rd1/10/2021 7:33 PM281Mufreesboro Pk and Hamilton Church Rd1/10/2021 7:21 PM282Rural hill1/10/2021 7:05 PM283Hamilton church , mufreesboro pike1/10/2021 7:05 PM284Bell Rd and Mufreesboro Rd1/10/2021 6:44 PM285Mufreesboro d/bell rd1/10/2021 6:42 PM286Mufreesboro Rd & Lavernge Couchville1/10/2021 5:52 PM287Murpheesboro Rd & Lavernge Couchville1/10/2021 5:52 PM288Hamilton Church and Mufreesboro Pike1/10/2021 5:26 PM289murpheesboro rd and hamilton church rd1/10/2021 5:21 PM290Mufreesboro and bell1/10/2021 5:21 PM291Hamilton church and Mufreesboro pike1/10/2021 5:15 PM292Hamilton church and Mufreesboro pike1/10/2021 5:15 PM293rural hill and mufreesboro pike1/10/2021 5:15 PM294Hamilton church and Mufreesboro pike1/10/2021 5:02 PM295Mufreesboro Rd & Hobson Pk1/10/2021 5:02 PM294Mt View at Mufreesboro Pike1/10/2021 5:02 PM295Mufreesboro Rd & Hobson Pk1/10/2021 4:49 PM296Mufreesboro Rd & Hobson Pk1/10/2021 4:49 PM	277	Murfreesboro and Hamilton Church	1/10/2021 8:02 PM
280Bell Road/Mboro Rd1/10/2021 7:33 PM281Murfreesboro Pk and Hamilton Church Rd1/10/2021 7:21 PM282Rural hill1/10/2021 7:05 PM283Hamilton church , murfreesboro pike1/10/2021 7:05 PM284Bell Rd and Murfreesboro Rd1/10/2021 6:44 PM285Murfreesboro rd/bell rd1/10/2021 6:42 PM286Murfreesboro and bell1/10/2021 6:42 PM287Murpheesboro Rd & Lavernge Couchville1/10/2021 5:52 PM288Hamilton Church and Murfreesboro Pike1/10/2021 5:42 PM289murpheesboro rd and hamilton church rd1/10/2021 5:22 PM290Murfreesboro and bell1/10/2021 5:21 PM291Hamilton Church and Murfreesboro pike1/10/2021 5:12 PM292Hamilton church and Murfreesboro pike1/10/2021 5:12 PM293Iraniton church and Murfreesboro pike1/10/2021 5:12 PM294Murfreesboro Rd.1/10/2021 5:12 PM295Murfreesboro Rd. Alboson Pk1/10/2021 5:02 PM296Murfreesboro Rd. Alboson Pk1/10/2021 5:02 PM296Murfreesboro Rd. Alboson Pk1/10/2021 5:02 PM	278	Murfreesboro Rd, Lavergne couchville pk	1/10/2021 7:57 PM
281Murfreesboro Pk and Hamilton Church Rd1/10/2021 7:21 PM282Rural hill1/10/2021 7:05 PM283Hamilton church , murfreesboro pike1/10/2021 7:05 PM284Bell Rd and Murfreesboro Rd1/10/2021 6:44 PM285Murfreesboro rd/bell rd1/10/2021 6:04 PM286Murfreesboro Rd & Lavernge Couchville1/10/2021 5:52 PM287Murgheesboro Rd & Lavernge Couchville1/10/2021 5:62 PM288Hamilton Church and Murfreesboro Pike1/10/2021 5:26 PM289murpheesboro rd and hamilton church rd1/10/2021 5:21 PM290Murfreesboro and bell1/10/2021 5:21 PM291Hamilton church and Murfreesboro pike1/10/2021 5:18 PM292Hamilton church and Murfreesboro pike1/10/2021 5:19 PM293rural hill and murfreesboro Rd.1/10/2021 5:02 PM294Mt View at Murfreesboro Pike1/10/2021 5:02 PM295Murfreesboro Rd & Hobson Pk1/10/2021 5:01 PM296Murfreesboro Rd & Hobson Pk1/10/2021 4:56 PM296Murfreesboro Rd & Hobson Pk1/10/2021 4:56 PM	279	Murfreesboro Pike and Bell Road	1/10/2021 7:33 PM
282Rural hill1/10/2021 7:05 PM283Hamilton church , murfreesboro pike1/10/2021 7:05 PM284Bell Rd and Murfreesboro Rd1/10/2021 6:44 PM285Murfreesboro ard /bell rd1/10/2021 6:04 PM286Murfreesboro and bell1/10/2021 5:52 PM287Murpheesboro Rd & Lavernge Couchville1/10/2021 5:52 PM288Hamilton Church and Murfreesboro Pike1/10/2021 5:26 PM289murpheesboro rd and hamilton church rd1/10/2021 5:26 PM290Murfreesboro and bell1/10/2021 5:21 PM291Hamilton church and Murfreesboro pike1/10/2021 5:18 PM292Hamilton church and Murfreesboro pike1/10/2021 5:18 PM293rural hill and murfreesboro pike1/10/2021 5:02 PM294Mt View at Murfreesboro Pike1/10/2021 5:02 PM295Murfreesboro Rd & Hobson Pk1/10/2021 5:01 PM296Murfreesboro Rd & Hobson Pk1/10/2021 4:56 PM296Murfreesboro Rd & Hobson Pk1/10/2021 4:56 PM	280	Bell Road/Mboro Rd	1/10/2021 7:33 PM
283Hamilton church , murfreesboro pike1/10/2021 7:05 PM284Bell Rd and Murfreesboro Rd1/10/2021 6:44 PM285Murfreesboro rd/bell rd1/10/2021 6:04 PM286Murfreesboro and bell1/10/2021 5:52 PM287Murpheesboro Rd & Lavernge Couchville1/10/2021 5:52 PM288Hamilton Church and Murfreesboro Pike1/10/2021 5:26 PM289murpheesboro rd and hamilton church rd1/10/2021 5:21 PM290Murfreesboro and bell1/10/2021 5:21 PM291Hamilton church and Murfreesboro pike1/10/2021 5:15 PM292Hamilton church and Murfreesboro pike1/10/2021 5:15 PM293rural hill and murfreesboro rd.1/10/2021 5:02 PM294Mt View at Murfreesboro Pike1/10/2021 5:02 PM295Murfreesboro Rd & Hobson Pk1/10/2021 4:56 PM296Murfreesboro Rd & Hobson Pk1/10/2021 4:49 PM	281	Murfreesboro Pk and Hamilton Church Rd	1/10/2021 7:21 PM
284Bell Rd and Murfreesboro Rd1/10/2021 6:44 PM285Murfreesboro rd/bell rd1/10/2021 6:04 PM286Murfreesboro and bell1/10/2021 5:52 PM287Murpheesboro Rd & Lavernge Couchville1/10/2021 5:44 PM288Hamilton Church and Murfreesboro Pike1/10/2021 5:26 PM289murpheesboro rd and hamilton church rd1/10/2021 5:21 PM290Murfreesboro and bell1/10/2021 5:12 PM291Hamilton church and Murfreesboro pike1/10/2021 5:13 PM292Hamilton Church and Murfreesboro pike1/10/2021 5:15 PM293rural hill and murfreesboro rd.1/10/2021 5:02 PM294Mt View at Murfreesboro Pike1/10/2021 5:01 PM295Murfreesboro Rd & Hobson Pk1/10/2021 4:56 PM296Murfreesboro Rod & Hobson Pk1/10/2021 4:49 PM	282	Rural hill	1/10/2021 7:05 PM
285Murfreesboro rd/bell rd1/10/2021 6:04 PM286Murfreesboro and bell1/10/2021 5:52 PM287Murpheesboro Rd & Lavernge Couchville1/10/2021 5:44 PM288Hamilton Church and Murfreesboro Pike1/10/2021 5:26 PM289murpheesboro rd and hamilton church rd1/10/2021 5:21 PM290Murfreesboro and bell1/10/2021 5:21 PM291Hamilton church and Murfreesboro pike1/10/2021 5:18 PM292Hamilton church and Murfreesboro pike1/10/2021 5:09 PM293rural hill and murfreesboro rd.1/10/2021 5:02 PM294Mt View at Murfreesboro Pike1/10/2021 5:01 PM295Murfreesboro Rd & Hobson Pk1/10/2021 4:56 PM296Murfreesboro Rd & Hobson Pk1/10/2021 4:49 PM	283	Hamilton church , murfreesboro pike	1/10/2021 7:05 PM
286Murfreesboro and bell1/10/2021 5:52 PM287Murpheesboro Rd & Lavernge Couchville1/10/2021 5:44 PM288Hamilton Church and Murfreesboro Pike1/10/2021 5:26 PM289murpheesboro rd and hamilton church rd1/10/2021 5:21 PM290Murfreesboro and bell1/10/2021 5:18 PM291Hamilton church and Murfreesboro pike1/10/2021 5:15 PM292Hamilton church and Murfreesboro pike1/10/2021 5:09 PM293rural hill and murfreesboro rd.1/10/2021 5:02 PM294Mt View at Murfreesboro Pike1/10/2021 5:01 PM295Murfreesboro Rd & Hobson Pk1/10/2021 4:56 PM296Murfreesboro Road1/10/2021 4:49 PM	284	Bell Rd and Murfreesboro Rd	1/10/2021 6:44 PM
287Murpheesboro Rd & Lavernge Couchville1/10/2021 5:44 PM288Hamilton Church and Murfreesboro Pike1/10/2021 5:26 PM289murpheesboro rd and hamilton church rd1/10/2021 5:21 PM290Murfreesboro and bell1/10/2021 5:18 PM291Hamilton church and Murfreesboro pike1/10/2021 5:15 PM292Hamilton Church and Murfreesboro pike1/10/2021 5:09 PM293rural hill and murfreesboro rd.1/10/2021 5:02 PM294Mt View at Murfreesboro Pike1/10/2021 5:01 PM295Murfreesboro Rd & Hobson Pk1/10/2021 4:56 PM296Murfreesboro Road1/10/2021 4:49 PM	285	Murfreesboro rd/bell rd	1/10/2021 6:04 PM
288Hamilton Church and Murfreesboro Pike1/10/2021 5:26 PM289murpheesboro rd and hamilton church rd1/10/2021 5:21 PM290Murfreesboro and bell1/10/2021 5:18 PM291Hamilton church and Murfreesboro pike1/10/2021 5:15 PM292Hamilton Church1/10/2021 5:09 PM293rural hill and murfreesboro rd.1/10/2021 5:02 PM294Mt View at Murfreesboro Pike1/10/2021 5:01 PM295Murfreesboro Rd & Hobson Pk1/10/2021 4:56 PM296Murfreesboro Road1/10/2021 4:49 PM	286	Murfreesboro and bell	1/10/2021 5:52 PM
289murpheesboro rd and hamilton church rd1/10/2021 5:21 PM290Murfreesboro and bell1/10/2021 5:18 PM291Hamilton church and Murfreesboro pike1/10/2021 5:15 PM292Hamilton Church1/10/2021 5:09 PM293rural hill and murfreesboro rd.1/10/2021 5:02 PM294Mt View at Murfreesboro Pike1/10/2021 5:01 PM295Murfreesboro Rd & Hobson Pk1/10/2021 4:56 PM296Murfreesboro Road1/10/2021 4:56 PM	287	Murpheesboro Rd & Lavernge Couchville	1/10/2021 5:44 PM
290Murfreesboro and bell1/10/2021 5:18 PM291Hamilton church and Murfreesboro pike1/10/2021 5:15 PM292Hamilton Church1/10/2021 5:09 PM293rural hill and murfreesboro rd.1/10/2021 5:02 PM294Mt View at Murfreesboro Pike1/10/2021 5:01 PM295Murfreesboro Rd & Hobson Pk1/10/2021 4:56 PM296Murfreesboro Road1/10/2021 4:49 PM	288	Hamilton Church and Murfreesboro Pike	1/10/2021 5:26 PM
291Hamilton church and Murfreesboro pike1/10/2021 5:15 PM292Hamilton Church1/10/2021 5:09 PM293rural hill and murfreesboro rd.1/10/2021 5:02 PM294Mt View at Murfreesboro Pike1/10/2021 5:01 PM295Murfreesboro Rd & Hobson Pk1/10/2021 4:56 PM296Murfreesboro Road1/10/2021 4:49 PM	289	murpheesboro rd and hamilton church rd	1/10/2021 5:21 PM
292Hamilton Church1/10/2021 5:09 PM293rural hill and murfreesboro rd.1/10/2021 5:02 PM294Mt View at Murfreesboro Pike1/10/2021 5:01 PM295Murfreesboro Rd & Hobson Pk1/10/2021 4:56 PM296Murfreesboro Road1/10/2021 4:49 PM	290	Murfreesboro and bell	1/10/2021 5:18 PM
293rural hill and murfreesboro rd.1/10/2021 5:02 PM294Mt View at Murfreesboro Pike1/10/2021 5:01 PM295Murfreesboro Rd & Hobson Pk1/10/2021 4:56 PM296Murfreesboro Road1/10/2021 4:49 PM	291	Hamilton church and Murfreesboro pike	1/10/2021 5:15 PM
294Mt View at Murfreesboro Pike1/10/2021 5:01 PM295Murfreesboro Rd & Hobson Pk1/10/2021 4:56 PM296Murfreesboro Road1/10/2021 4:49 PM	292	Hamilton Church	1/10/2021 5:09 PM
295 Murfreesboro Rd & Hobson Pk 1/10/2021 4:56 PM 296 Murfreesboro Road 1/10/2021 4:49 PM	293	rural hill and murfreesboro rd.	1/10/2021 5:02 PM
296 Murfreesboro Road 1/10/2021 4:49 PM	294	Mt View at Murfreesboro Pike	1/10/2021 5:01 PM
	295	Murfreesboro Rd & Hobson Pk	1/10/2021 4:56 PM
297 Rural Hill Rd 1/10/2021 4:39 PM	296	Murfreesboro Road	1/10/2021 4:49 PM
	297	Rural Hill Rd	1/10/2021 4:39 PM

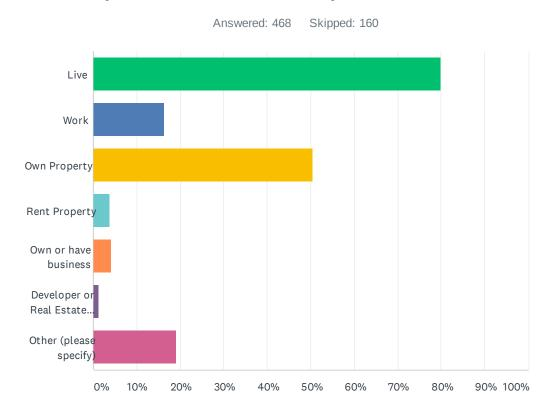
298	Bell rd and hickory hollow crossings	1/10/2021 4:27 PM
299	Murfreesboro & Hamilton Church (I live off Pin Hook - 2 lights down murfreesboro road)	1/10/2021 4:21 PM
300	Hamilton church and Murfreesboro pike.	1/10/2021 3:56 PM
301	Murfreesboro road and old Hickory Blvd	1/10/2021 3:43 PM
302	Anderson and Bell Rd	1/10/2021 3:41 PM
303	Bell Rd/Nashboro Blvd.	1/10/2021 3:40 PM
304	Murfreesboro Rd, x Mt, View Rd.	1/10/2021 3:40 PM
305	Bell road & Smith springs	1/10/2021 3:35 PM
306	Anderson Rd/Bell Rd	1/10/2021 3:12 PM
307	Murfreesboro rd and Hamilton church	1/10/2021 3:10 PM
308	Murfreesboro rd, bell rd	1/10/2021 2:41 PM
309	Nashboro Blvd & Flintlock	1/10/2021 2:27 PM
310	Bell/Rice	1/10/2021 2:03 PM
311	Bell Rd/Murfreesboro Pk	1/10/2021 1:53 PM
312	Murfreesboro Pk at Bell Rd	1/10/2021 1:49 PM
313	Murfreesboro, Hamilton Church	1/10/2021 1:37 PM
314	Hamilton Church & Murfreesboro Rd	1/10/2021 1:32 PM
315	Bell road leading to Hamilton Church Rd	1/10/2021 1:26 PM
316	Murfreesboro Rd and Smith Springs Rd.	1/10/2021 1:16 PM
317	Hamilton Church Road	1/10/2021 1:14 PM
318	Bell Road & Murfreesboro Pike	1/10/2021 1:07 PM
319	Murfreesboro Pike and Bell Rd.	1/10/2021 1:01 PM
320	Bell and Murfreesboro	1/10/2021 12:53 PM
321	Murfreesboro and Bell Rds.	1/10/2021 12:44 PM
322	Bell Rd / Murfreesboro	1/10/2021 12:28 PM
323	Bell Road	1/10/2021 12:06 PM
324	Mufrresboro pike/mt view road	1/10/2021 12:04 PM
325	Hamilton Church and Murfreesboro Rd	1/10/2021 12:03 PM
326	Murfreesboro Pike/Hamilton Church	1/10/2021 11:41 AM
327	Bell Road and Murfreesboro Rd.	1/10/2021 11:25 AM
328	Bell rd/ Murfreesboro pike	1/10/2021 8:54 AM
329	Bell Road/Murfreesboro Road and Murfreesboro Rd/Hamilton Church equally	1/10/2021 4:07 AM
330	Murfreesboro rd & Una-Antioch pike	1/10/2021 2:17 AM
331	The very top right corner.	1/10/2021 12:06 AM
332	Hamilton Church Murfressboro Rd	1/9/2021 11:47 PM
333	Publix	1/9/2021 10:39 PM
334	Bell Rd	1/9/2021 10:15 PM
335	Murfreesboro Rd/Bell Rd	1/9/2021 10:04 PM

336	Hobson & Murfreesboro	1/9/2021 9:38 PM
337	Bell Rd and Murfreesboro Rd	1/9/2021 8:58 PM
338	Murfreesboro Road and Morris Gentry	1/9/2021 8:05 PM
339	Bell road	1/9/2021 7:59 PM
340	Hamilton church and murphreesboro road	1/9/2021 7:53 PM
341	Morris Gentry at Murfreesboro Rd	1/9/2021 7:31 PM
342	Hamilton Church Murfreesboro Rd	1/9/2021 7:23 PM
343	Murfreesboro road and Bell Road	1/9/2021 7:15 PM
344	Morris Gentry & Bell Road	1/9/2021 6:30 PM
345	Anderson Road	1/9/2021 6:09 PM
346	Hamilton Church & Murfreesboro Rd. or Bell & Murfreesboro Rd.	1/9/2021 6:05 PM
347	Antioch pike	1/9/2021 5:39 PM
348	Murfreesboro rd/Hamilton crossing	1/9/2021 5:32 PM
349	Hamilton Church and Murfreesboro	1/9/2021 4:30 PM
350	Anderson/Bell	1/9/2021 4:25 PM
351	Hamilton Church RD	1/9/2021 3:43 PM
352	Mufressboro	1/9/2021 3:38 PM
353	Pin Hook Rd and Harvest Run	1/9/2021 2:29 PM
354	Rural hill rd and bell rd	1/9/2021 2:12 PM
355	Anderson Rd/ Smith Springs	1/9/2021 1:54 PM
356	Bell Rd/Murfreesboro Pike	1/9/2021 1:40 PM
357	Mt View Rd	
357		1/9/2021 12:49 PM
358	Murfreesboro Pike & Hamilton Church	1/9/2021 12:49 PM 1/9/2021 12:49 PM
358	Murfreesboro Pike & Hamilton Church	1/9/2021 12:49 PM
358 359	Murfreesboro Pike & Hamilton Church rural hill	1/9/2021 12:49 PM 1/9/2021 12:25 PM
358 359 360	Murfreesboro Pike & Hamilton Church rural hill Bell Road/Murfreesboro Road	1/9/2021 12:49 PM 1/9/2021 12:25 PM 1/9/2021 12:18 PM
358 359 360 361	Murfreesboro Pike & Hamilton Church rural hill Bell Road/Murfreesboro Road Bell Rd/Hamilton Church	1/9/2021 12:49 PM 1/9/2021 12:25 PM 1/9/2021 12:18 PM 1/9/2021 11:39 AM
358 359 360 361 362	Murfreesboro Pike & Hamilton Church rural hill Bell Road/Murfreesboro Road Bell Rd/Hamilton Church Rural Hill and Murfreesboro Rd	1/9/2021 12:49 PM 1/9/2021 12:25 PM 1/9/2021 12:18 PM 1/9/2021 11:39 AM 1/9/2021 11:07 AM
358 359 360 361 362 363	Murfreesboro Pike & Hamilton Church rural hill Bell Road/Murfreesboro Road Bell Rd/Hamilton Church Rural Hill and Murfreesboro Rd Bell and Murfreesboro.	1/9/2021 12:49 PM 1/9/2021 12:25 PM 1/9/2021 12:18 PM 1/9/2021 11:39 AM 1/9/2021 11:07 AM 1/9/2021 11:07 AM
358 359 360 361 362 363 363 364	Murfreesboro Pike & Hamilton Church rural hill Bell Road/Murfreesboro Road Bell Rd/Hamilton Church Rural Hill and Murfreesboro Rd Bell and Murfreesboro. Murfreesboro rd and antioch pike	1/9/2021 12:49 PM 1/9/2021 12:25 PM 1/9/2021 12:18 PM 1/9/2021 11:39 AM 1/9/2021 11:07 AM 1/9/2021 11:07 AM 1/9/2021 10:39 AM
358 359 360 361 362 363 363 364 365	Murfreesboro Pike & Hamilton Church rural hill Bell Road/Murfreesboro Road Bell Rd/Hamilton Church Rural Hill and Murfreesboro Rd Bell and Murfreesboro. Murfreesboro rd and antioch pike Bell Road/ Mossdale Drive	1/9/2021 12:49 PM 1/9/2021 12:25 PM 1/9/2021 12:18 PM 1/9/2021 11:39 AM 1/9/2021 11:07 AM 1/9/2021 11:07 AM 1/9/2021 10:39 AM 1/9/2021 9:36 AM
358 359 360 361 362 363 364 365 366	Murfreesboro Pike & Hamilton Church rural hill Bell Road/Murfreesboro Road Bell Rd/Hamilton Church Rural Hill and Murfreesboro Rd Bell and Murfreesboro. Murfreesboro rd and antioch pike Bell Road/ Mossdale Drive Hamilton Church	1/9/2021 12:49 PM 1/9/2021 12:25 PM 1/9/2021 12:18 PM 1/9/2021 11:39 AM 1/9/2021 11:07 AM 1/9/2021 11:07 AM 1/9/2021 10:39 AM 1/9/2021 9:36 AM 1/9/2021 8:33 AM
358 359 360 361 362 363 364 365 366 367	Murfreesboro Pike & Hamilton Church rural hill Bell Road/Murfreesboro Road Bell Rd/Hamilton Church Rural Hill and Murfreesboro Rd Bell and Murfreesboro. Murfreesboro rd and antioch pike Bell Road/ Mossdale Drive Hamilton Church Murfreesboro/Bell Rd	1/9/2021 12:49 PM 1/9/2021 12:25 PM 1/9/2021 12:18 PM 1/9/2021 11:39 AM 1/9/2021 11:07 AM 1/9/2021 11:07 AM 1/9/2021 10:39 AM 1/9/2021 9:36 AM 1/9/2021 8:33 AM 1/9/2021 8:06 AM
358 359 360 361 362 363 364 365 366 366 367 368	Murfreesboro Pike & Hamilton Church rural hill Bell Road/Murfreesboro Road Bell Rd/Hamilton Church Rural Hill and Murfreesboro Rd Bell and Murfreesboro. Murfreesboro rd and antioch pike Bell Road/ Mossdale Drive Hamilton Church Murfreesboro/Bell Rd Murfreesboro Rd and Bell road	1/9/2021 12:49 PM 1/9/2021 12:25 PM 1/9/2021 12:18 PM 1/9/2021 11:39 AM 1/9/2021 11:07 AM 1/9/2021 11:07 AM 1/9/2021 10:39 AM 1/9/2021 9:36 AM 1/9/2021 8:33 AM 1/9/2021 7:57 AM
358 359 360 361 362 363 364 365 366 366 367 368 369	Murfreesboro Pike & Hamilton Church rural hill Bell Road/Murfreesboro Road Bell Rd/Hamilton Church Rural Hill and Murfreesboro Rd Bell and Murfreesboro. Murfreesboro rd and antioch pike Bell Road/ Mossdale Drive Hamilton Church Murfreesboro/Bell Rd Murfreesboro Rd and Bell road Anderson & Bell	1/9/2021 12:49 PM 1/9/2021 12:25 PM 1/9/2021 12:18 PM 1/9/2021 11:39 AM 1/9/2021 11:07 AM 1/9/2021 11:07 AM 1/9/2021 10:39 AM 1/9/2021 9:36 AM 1/9/2021 8:33 AM 1/9/2021 7:57 AM 1/9/2021 7:52 AM
358 359 360 361 362 363 364 365 366 367 368 369 370	Murfreesboro Pike & Hamilton Church rural hill Bell Road/Murfreesboro Road Bell Rd/Hamilton Church Rural Hill and Murfreesboro Rd Bell and Murfreesboro. Murfreesboro rd and antioch pike Bell Road/ Mossdale Drive Hamilton Church Murfreesboro/Bell Rd Murfreesboro Rd and Bell road Anderson & Bell Hamilton Church/Murfreesboro Rd	1/9/2021 12:49 PM 1/9/2021 12:25 PM 1/9/2021 12:18 PM 1/9/2021 11:39 AM 1/9/2021 11:07 AM 1/9/2021 11:07 AM 1/9/2021 10:39 AM 1/9/2021 9:36 AM 1/9/2021 8:33 AM 1/9/2021 7:57 AM 1/9/2021 7:52 AM 1/9/2021 7:24 AM
358 359 360 361 362 363 364 365 366 367 368 369 370 371	Murfreesboro Pike & Hamilton Church rural hill Bell Road/Murfreesboro Road Bell Rd/Hamilton Church Rural Hill and Murfreesboro Rd Bell and Murfreesboro. Murfreesboro rd and antioch pike Bell Road/ Mossdale Drive Hamilton Church Murfreesboro/Bell Rd Murfreesboro Rd and Bell road Anderson & Bell Hamilton Church/Murfreesboro Rd Rural Hill and Murfreesboro Rd	1/9/2021 12:49 PM 1/9/2021 12:25 PM 1/9/2021 12:18 PM 1/9/2021 11:39 AM 1/9/2021 11:07 AM 1/9/2021 11:07 AM 1/9/2021 11:07 AM 1/9/2021 10:39 AM 1/9/2021 9:36 AM 1/9/2021 8:33 AM 1/9/2021 7:57 AM 1/9/2021 7:52 AM 1/9/2021 6:53 AM

374	Bell Rd and Murfreesboro Rd	1/9/2021 6:09 AM
375	Murfreesboro and Bell rd.	1/9/2021 2:03 AM
376	Hamilton crossing & Murfreesboro	1/9/2021 1:50 AM
377	Murfreesboro/Bell	1/9/2021 12:23 AM
378	Bell Road	1/9/2021 12:17 AM
379	Murfreesboro and bell	1/8/2021 11:19 PM
380	Hamilton Church and Murfreesboro	1/8/2021 10:57 PM
381	I live .5 miles from the area	1/8/2021 10:51 PM
382	Hamilton Church/Murfreesboro Pike	1/8/2021 10:40 PM
383	Hamilton-Murfreesboro	1/8/2021 10:19 PM
384	Hamilton Church/Murfreesboro Rd	1/8/2021 10:17 PM
385	Probably Hamilton Church and Mufreesboro Rd	1/8/2021 9:36 PM
386	Hamilton Church	1/8/2021 9:32 PM
387	bell and murfreesboro	1/8/2021 9:26 PM
388	Hamilton Church & Murfreesboro	1/8/2021 9:18 PM
389	Murfreesboro & Hamilton Church	1/8/2021 8:59 PM
390	Hobson Pike/Pin Hook Rc	1/8/2021 8:50 PM
391	Forest View Rd, and Murfreesboro Rd	1/8/2021 8:42 PM
392	Hamilton Church & Murfreesboro Pike	1/8/2021 8:29 PM
393	Bell road and Murfreesboro	1/8/2021 8:03 PM
394	Anderson Rd	1/8/2021 7:42 PM
395	Bell/Murfreesboro rd	1/8/2021 7:37 PM
396	Murfreesboro Road and Hamilton Church Road	1/8/2021 7:26 PM
397	I am equal to both	1/8/2021 7:08 PM
398	Murfreesboro Pike and Hamilton Church Road	1/8/2021 7:02 PM
399	Rural Hill	1/8/2021 6:46 PM
400	Hamilton Church Road and Murfreesboro Road	1/8/2021 6:35 PM
401	Rural Hill and Murfreesboro	1/8/2021 6:33 PM
402	Anderson Rd and Smith Springs Rd	1/8/2021 6:21 PM
403	Rural Hill & Murfreesboro	1/8/2021 6:20 PM
404	Murfreesboro Pike & Bell Road	1/8/2021 6:05 PM
405	Bell and murfreesboro pike	1/8/2021 5:49 PM
406	Hamilton Church and Bell	1/8/2021 5:42 PM
407	Bell and Murfreesboro	1/8/2021 5:36 PM
408	Bell and Murfreesboro Rd.	1/8/2021 5:34 PM
409	Murfreesboro Road and Bell Road	1/8/2021 5:30 PM
410	Hamilton church and Murfreesboro rd	1/8/2021 5:28 PM
411	Hamilton Church/Murfreeboro Rd.	1/8/2021 5:28 PM

412	Murfreesboro pike and Hamilton Church	1/8/2021 5:26 PM
413	Una Antioch Pike	1/8/2021 5:23 PM
414	Bell Rd and Murphysboro pk	1/8/2021 5:21 PM
415	Edge o lake and Murfreesboro rd	1/8/2021 5:18 PM
416	Bell at Murfreesboro	1/8/2021 5:18 PM
417	Murf Pike and Bell Rd	1/8/2021 5:17 PM
418	Murfreesboro and Bell Rd	1/8/2021 5:16 PM
419	Nashboro andBell	1/8/2021 5:15 PM
420	bell and murfreesboro	1/8/2021 5:09 PM
421	Hamilton church rd.	1/8/2021 5:08 PM
422	Bell Rd at Murfreesboro Rd	1/8/2021 5:07 PM
423	Bell rd Murfreesboro rd	1/8/2021 5:05 PM
424	Nashboro Village	1/8/2021 5:01 PM

Q49 What is your interest in the study area? Select all that apply.



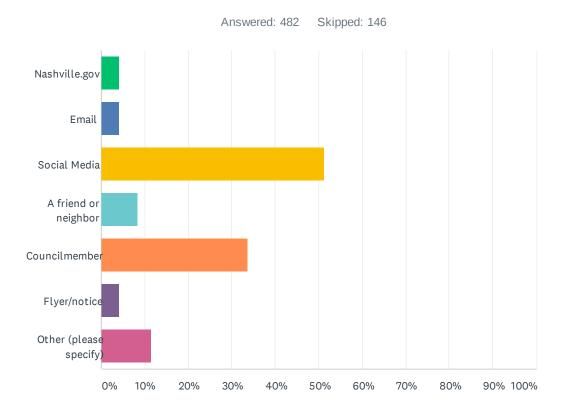
ANSWER CHOICES	RESPONSES	
Live	79.91%	374
Work	16.24%	76
Own Property	50.43%	236
Rent Property	3.85%	18
Own or have business	4.27%	20
Developer or Real Estate Professional	1.28%	6
Other (please specify)	19.02%	89
Total Respondents: 468		

#	OTHER (PLEASE SPECIFY)	DATE
1	I live very close to this location and try to avoid it but have to travel that area for work etc.	3/25/2021 3:33 PM
2	I live like 2 miles away so I'm here all the time	3/21/2021 5:24 PM
3	I am a member of the Mill Creek Watershed Association	3/2/2021 3:03 PM
4	I like others take my money to cool springs, Brentwood, Lennox village area, germantown,be great to be able to invest more where I live, but its ugly over here and if you want people to. Are, you have to give them something to. Are about and be proud ofAntioch currently isn't thatyet.	2/12/2021 1:17 PM
5	I'm an Educator, I teach Elementary Students	2/9/2021 11:07 PM
6	Live nearby & own a rental property nearby; also starting a business later this year nearby	2/9/2021 10:25 PM

7	shopping, traffic, eliminating crime	2/9/2021 10:12 PM
8	Shop	2/9/2021 9:34 PM
9	Went to school in area and friends in area	2/9/2021 7:28 PM
10	I live nearby and drive thru that area	2/9/2021 3:08 PM
11	To make the area a place I would want to be	2/9/2021 2:49 PM
12	Live nearby	2/9/2021 2:37 PM
13	Drive through occasionally	2/9/2021 1:53 PM
14	I drive thru there and would like more SAFE shopping	2/3/2021 6:27 PM
15	Shopping	1/23/2021 8:56 PM
16	Live very close	1/19/2021 7:48 PM
17	Shop	1/18/2021 9:31 PM
18	Drive through	1/18/2021 9:08 PM
19	live nearby but not in study area	1/18/2021 4:52 PM
20	Live close by	1/18/2021 9:35 AM
21	Live nearby	1/17/2021 8:10 PM
22	Live close	1/17/2021 8:24 AM
23	Live in Edge O Lake Nearby	1/17/2021 3:03 AM
24	Just want the area to look better	1/15/2021 6:20 PM
25	Investment property	1/15/2021 12:00 PM
26	Retail	1/14/2021 8:31 AM
27	Live nearby, frequently use the area.	1/14/2021 4:45 AM
28	Church	1/12/2021 9:52 PM
29	I live nearby	1/12/2021 9:41 PM
30	Please think of the traffic issues we're going to have! Make sure it's taken care of!	1/12/2021 7:16 PM
31	Shopping	1/12/2021 4:50 PM
32	Drive through	1/12/2021 4:17 PM
33	Concerned citizen about what is happening in Antioch. It's a great neighborhood but I think the changes that have been coming this way do not put it in a good light. It's close to downtown, the airport, the lake, interstates. It is a diamond in the rough and needs to be shined up so it can meet its potential.	1/12/2021 1:56 PM
34	I've always been interested in property development. good looking neighborhoods inspire people to take care of their property more- thus protecting home values.	1/12/2021 11:30 AM
35	Drive through.	1/12/2021 10:23 AM
36	Live just outside the study area	1/12/2021 9:12 AM
37	Shop, Services	1/12/2021 8:13 AM
38	I care	1/12/2021 1:29 AM
39	Drive through ther	1/11/2021 11:27 PM
40	Own property near by, shop	1/11/2021 8:50 PM
41	I have invested considerable volunteer time in the area.	1/11/2021 8:45 PM
42	Live two lights away	1/11/2021 6:59 PM

43	Live nearby	1/11/2021 6:30 PM
44	I have to drive through it like everyone else, yet I can never find a reason to stop anywhere on this stretch.	1/11/2021 5:24 PM
45	Live right next to it. Do business in it. Can hardly go anywhere without going through it.	1/11/2021 4:48 PM
46	We live in Antioch. Isn't that enough?	1/11/2021 3:57 PM
47	Family members live nearby, shopping and commuting in area.	1/11/2021 2:51 PM
48	Live near here, drive through, and shop in it several times every week	1/11/2021 1:53 PM
49	Taxpayer, Customer, Voter.	1/11/2021 12:36 PM
50	Retail	1/11/2021 11:37 AM
51	Exercise walking	1/11/2021 9:16 AM
52	Live nearby, use this area to get to other areas of Nashville.	1/11/2021 8:39 AM
53	Near my home, drive through area daily	1/11/2021 8:23 AM
54	Shop	1/11/2021 8:13 AM
55	drive through there all the time and i'm really tired of all the construction and destrustion of nature	1/11/2021 1:22 AM
56	Speeding and undesirables	1/10/2021 11:55 PM
57	Live nearby and utilize regularly	1/10/2021 11:48 PM
58	Live nearby (Billingsgate area), shop in the study area, drive through the area almost daily	1/10/2021 9:39 PM
59	I hope this includes speed bump or speeding light signs just like Franklin and green hills and Brentwood have because this would definitely help Antioch with all the reckless randy we have out ther	1/10/2021 9:31 PM
60	Reputation of area to improve	1/10/2021 9:21 PM
61	Live near by, drive through to go to work	1/10/2021 8:02 PM
62	Better looking city	1/10/2021 7:57 PM
63	Live very nearby	1/10/2021 5:44 PM
64	Being able to walk, shop, and have closer doctors appointments	1/10/2021 5:26 PM
65	Drive through	1/10/2021 3:40 PM
66	Drive, shop	1/10/2021 3:12 PM
67	travel through the area for kids' school	1/10/2021 1:49 PM
68	Close to where I live and all where I shop and drive through.	1/10/2021 1:37 PM
69	Attend school	1/10/2021 1:26 PM
70	Live close by	1/10/2021 1:16 PM
71	It's my community in which I travel, live and shop	1/10/2021 12:53 PM
72	Live near, pass through	1/10/2021 12:28 PM
73	Improve school area and restaurant	1/9/2021 8:05 PM
74	School my child attends	1/9/2021 7:31 PM
75	Commute through this corridor	1/9/2021 3:43 PM
76	travel thru it to shop, get to the library	1/9/2021 1:40 PM
77	Live nearby	1/9/2021 8:33 AM
78	Community	1/9/2021 8:06 AM

79	Do business here often	1/9/2021 6:09 AM
80	Drive through and frequent businesses	1/9/2021 12:17 AM
81	I pass through the study area for work and home daily. It is a part of my community.	1/8/2021 9:36 PM
82	shop in & drive through area frequently	1/8/2021 8:59 PM
83	I would like to paint a public art mural(s), specifically on the walls along Murfreesboro Pike at the Bell Road intersection.	1/8/2021 7:02 PM
84	Driving	1/8/2021 6:46 PM
85	live close to the study area and use the businesses there	1/8/2021 6:35 PM
86	I live nearby	1/8/2021 5:36 PM
87	Our community being its best.	1/8/2021 5:18 PM
88	Live nearby	1/8/2021 5:16 PM
89	I shop at the Walmart.	1/8/2021 5:15 PM



Q50 How did you hear about this survey? Select all that apply.

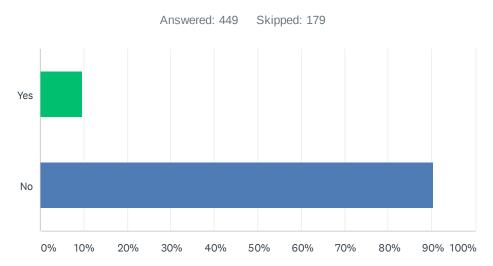
ANSWER CHOICES	RESPONSES	
Nashville.gov	4.15%	20
Email	4.15%	20
Social Media	51.24%	247
A friend or neighbor	8.30%	40
Councilmember	33.61%	162
Flyer/notice	4.15%	20
Other (please specify)	11.41%	55
Total Respondents: 482		

#	OTHER (PLEASE SPECIFY)	DATE
1	Neighbor shared and asked if I had taken the survey	3/30/2021 7:48 AM
2	Nextdoor	3/28/2021 4:52 PM
3	Nextdoor	3/27/2021 3:05 PM
4	Next door neighborhood app	3/24/2021 12:08 AM
5	Nextdoor	3/21/2021 9:55 PM
6	Nextdoor	3/21/2021 5:26 PM
7	Nextdoor.com	3/18/2021 3:37 PM
8	Former Council member	2/9/2021 1:53 PM

9	Next Door	1/26/2021 9:18 PM
10	Nextdoor app	1/23/2021 8:53 AM
11	Neighborhood Next Door App	1/22/2021 2:59 PM
12	Mail	1/21/2021 7:28 PM
13	Mail	1/21/2021 12:11 AM
14	Nextdoor	1/20/2021 1:29 PM
15	Nextdoor app	1/19/2021 9:32 PM
16	Nextdoor app	1/19/2021 3:45 PM
17	Next door	1/19/2021 9:39 AM
18	Thanks, Delishia	1/16/2021 4:59 PM
19	Neighborhood website	1/14/2021 10:47 AM
20	Next Door app.	1/14/2021 4:46 AM
21	Next Door	1/12/2021 10:01 PM
22	Community website (Nextdoor)	1/12/2021 9:49 PM
23	Heard about from Councilmember but not my Councilmember.	1/12/2021 1:59 PM
24	COUNCILMAN POSTED ON NEXT DOOR NEIGHBOR APP	1/12/2021 12:58 PM
25	Next Door app	1/12/2021 10:24 AM
26	Neighbor posted	1/12/2021 1:32 AM
27	Nextdoor APP	1/11/2021 11:46 PM
28	Nextdoor site	1/11/2021 8:52 PM
29	NextDoor app post by metro councilperson	1/11/2021 7:00 PM
30	Council Person who keeps jacking up our HOA Facebook Page. Hoping she'll see this and post things on her own page - and stay off of ours.	1/11/2021 4:00 PM
31	Nextdoor	1/11/2021 1:54 PM
32	I saw a brief mention in twitter stream - then I had to search for the survey for 60 min before I found it - not a good experience - the survey is biased to perpetuate gov't spending.	1/11/2021 12:44 PM
33	nextdoor neighbor	1/11/2021 8:55 AM
34	Nextdoor app	1/11/2021 8:34 AM
35	Nextdoor neighbor	1/11/2021 7:28 AM
36	nextdoor website	1/11/2021 1:24 AM
37	Nextdoor app	1/10/2021 9:35 PM
38	Nextdoor app	1/10/2021 9:18 PM
39	Next Door App/council woman	1/10/2021 9:01 PM
40	Nextdoor	1/10/2021 8:58 PM
41	Next door neighbor app.	1/10/2021 8:03 PM
42	Nextdoor App	1/10/2021 7:34 PM
43	Neighborhood ap	1/10/2021 5:53 PM
44	Sent to my iphone	1/10/2021 5:47 PM
45	Delishia Porterfield on Nextdoor	1/10/2021 5:19 PM

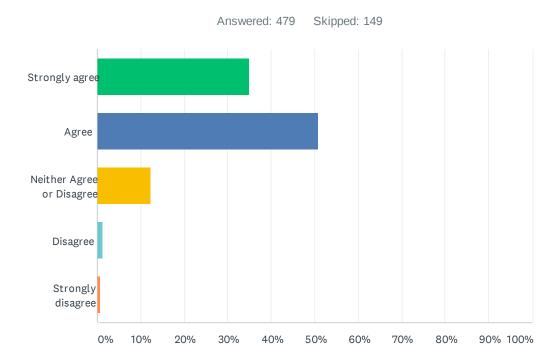
46	Daughter n law	1/10/2021 4:50 PM
47	Neighborhood blog-nextdoor.com	1/10/2021 4:40 PM
48	Next Door	1/10/2021 3:13 PM
49	Nextdoor	1/10/2021 2:41 PM
50	Jacobia Dowell	1/10/2021 12:54 PM
51	Nextdoor app	1/10/2021 12:29 PM
52	Nextdoor	1/10/2021 12:07 PM
53	Nextdoor	1/10/2021 11:25 AM
54	NextDoor app	1/9/2021 7:37 PM
55	Nextdoor.com	1/9/2021 2:32 PM

Q52 Do you know someone who would be interested in taking part in this survey that does not have access to the internet?



ANSWER CHOICES	RESPONSES	
Yes	9.58%	43
No	90.42%	406
TOTAL		449

Q53 This survey gave me a good opportunity to share my point of view



ANSWER CHOICES	RESPONSES
Strongly agree	34.86% 167
Agree	50.94% 244
Neither Agree or Disagree	12.32% 59
Disagree	1.25% 6
Strongly disagree	0.63% 3
TOTAL	479

Q54 Do you have any additional comments or thoughts to share?

Answered: 178 Skipped: 450

#	RESPONSES	DATE
1	This is great diverse community - would like to see our paid taxes be reflected in our community & available services to include the Police Station thanks for the survey.	4/30/2021 12:42 PM
2	Our area is so full of litter and that makes it so much uglier and unappealing than it could be. I personally go out and pick up trash along the roadside occasionally. Also, there is foot traffic and they really don't have a safe space to walk and are often in the road, and I am very concerned for their safety, as well as the drivers. It would be nice to have more attractive looking businesses in the Bell Rd/Murfreesboro Rd intersection area; they are frankly pretty ugly, though I wouldn't want to put any small businesses out of business there. Our area is depressing-looking in places. I would like to see a place where people could play basketball and tennis without having to drive so far.	3/28/2021 4:52 PM
3	Yes, I would like our Mayor to allocate more funds to us in District 33, we need infrastructure. Our roads are awful, the crime too. We feel like a forgotten city.	3/25/2021 3:41 PM
4	Pipe dream for all the parks in greenways not enough room too many people not enough infrastructure whatever their building right across from thorntons at mothersboro road in Mount view road where are people going to park or is it playing that people not have cars anymore	3/24/2021 12:08 AM
5	A major concern in this area, I think, is the sheer volume of traffic, and that's before any additional houses/townhomes/apartments are built. There's SO MUCH traffic. Any plans need to not only keep that in mind, but be prepared for how the area will keep growing.	3/21/2021 5:26 PM
6	The corridor from Rural Hill & Murfreesboro Rd all the way down to Hamilton Church & Murfreesboro Rd is an eyesore.	3/18/2021 7:04 AM
7	No	2/15/2021 9:53 AM
8	Lennox village has a lookBrentwood has a lookMake sure Antioch has an upscale, MODERN LOOK and feel too.	2/12/2021 1:18 PM
9	Until the infrastructure is better, updated to accommodate the size of our community, cars, trucks, vans, bikes etc I would say no more family dwellings	2/9/2021 11:10 PM
10	Adopting Japanese-style (flexible) zoning laws would probably make more dynamic, livable areas. Banning predatory businesses (cash advance, cash for gold, pawn, etc) would benefit our community. Eliminating car culture would be great remove the roads, set up an outlying parking garage with public transit and bikes. Make the area an outdoor mall and greenway park.	2/9/2021 10:16 PM
11	I am the President of the HOA Board of Directors in the Provincetown Community and am very interested in seeing this study area safer and improving overall.	2/9/2021 9:09 PM
12	The survey closes today and even though I am well connected, I JUST heard about it - should be more out there!	2/9/2021 7:31 PM
13	No	2/9/2021 5:24 PM
14	I feel like the survey leads you. There are several questions, where there isn't an option that agree with, but there is no option for "other"	2/9/2021 3:10 PM
15	Crime is our problem. Businesses do not want to come here.	2/9/2021 2:50 PM
16	The area has far too many multi unit apartments and is becoming overcrowded quickly.	2/9/2021 2:38 PM
17	Thank you for requesting our input. I just want to see Antioch valued as other parts of Davidson County. I love it here!	2/9/2021 2:10 PM
18	No	2/9/2021 1:19 PM

19	When do we start???	2/3/2021 2:39 PM
20	Most planners try to get people out of their cars. It doesn't work. Get bikes off the street and provide more lanes for cars and buses.	1/29/2021 4:31 PM
21	The home and business owners should not be negatively affected by this transformation	1/29/2021 11:00 AM
22	It is going to be very difficult to displace current businesses and residences for this improvement project. I don't understand the point of this survey without the land and business owner's consent to change use.	1/28/2021 4:24 PM
23	The traffic issue for this area is due to an enormous amount of citizens driving into work from Rutherford County (Laverne and Smyrna) due to the extreme traffic on Interstate 24. What are we going to do to address this issue? All stakeholders have to be involved on the local and county levels to address these issues. We can add transit, developments, trees, parks and greenways until we are blue in the face, what about the traffic that floods this area from 6am to 930am each morning during the week and 230pm to 7pm in the afternoon/evening each day during the week coming from Rutherford County?	1/25/2021 9:40 PM
24	So happy you are looking at this. Sorely needed! Need to create more public/green destinations and less pawn shops, fast food or auto mechanics.	1/24/2021 9:33 AM
25	None	1/23/2021 8:57 PM
26	Need a better police presence. Have lived here 20 years and have watched area go downhill. Used to not worry being out after dark but now avoid it	1/22/2021 2:59 PM
27	no	1/21/2021 9:23 PM
28	no	1/21/2021 3:53 PM
29	Before trying to develop the area into another East Nashville, focus on Infrastructure and getting ridership up throughout Nashville as a whole.	1/21/2021 1:48 PM
30	stop the speeding	1/21/2021 12:48 PM
31	Hamilton church and Owendale is constant traffic flow and backed up,only two lane no turning lane,after 10pm this area becomes a race track,,no police presence at all,,	1/21/2021 12:11 AM
32	Can't wait to hear more.	1/20/2021 8:47 PM
33	I hope and think once the mall is sold or whatever that needs to be done. It will give the Antioch area hope again, but it needs the things that will make the area thrive again. It would be great to have the Wedgewood, East Nashville and also West Nashville vibe. I see great things and new changes in those areas. I just pray we will see that in Antioch once again.	1/20/2021 7:51 PM
34	I have lived in Antioch for 30 plus years and now we are have shoot outs and I sit in my living and count the number of shots being fired. Would like to see improvement to Antioch	1/20/2021 3:47 PM
35	would love to see rain gardens to help with stormwater issues	1/20/2021 12:15 PM
36	Put the Police station in the old hickory hollow mall, if not at the old Kmart space	1/19/2021 10:50 PM
37	Trash lined main and neighborhood streets needs to be addressed. Parking violations need to be addressed. Take a drive down Willowbranch and Griggs. Cars parked on sidewalks, yards, and handicapped sidewalk areas. If this is the type of housing you are looking to add, come take a look at what I'm talking about.	1/19/2021 10:20 PM
38	Thank you for asking us. I would really like to Antioch beautiful. Many new people are moving here everyday. This area needs attention. I am excited about improvements. A big problem is people throwing fast food trash from their cars. I hope this stops soon	1/19/2021 5:01 PM
39	Act on the results please	1/18/2021 9:32 PM
40	I would not feel safe walking in this area without a stronger police presence. We have many drivers that do not follow the speed limit in this area. Also, there seems to be a lot of shootings in the area.	1/18/2021 9:13 PM
41	Thank you!	1/18/2021 7:49 PM
42	We just came her from Indiana. We are overwhelmed at all of the roadside trash. Until this is resolved, your new areas will become trashed as well.	1/18/2021 5:20 PM

43		
	Thank you for making our community more family friendly. I've lived in this area for years and feel like it has a bet reputation. It can be a jewel. Glad that efforts are being made for improvements to landscape, make it more family friendly and safer (sidewalks and bike paths). Our area's population has dramatically increased without improvements made to keep up with the increased traffic. THANK YOU for these efforts.	1/18/2021 11:04 AM
44	The whole area has too much trash and too many homeless people and too many places out of business. There are also no sign codes or building codes that are noticeable.	1/17/2021 8:45 PM
45	Litter clean ups would make a huge impact in the appearance of our area and the overall morale of the residents.	1/17/2021 7:45 PM
46	We need more affordable single family homes, green spaces, and sidewalks in this area. I continue to see apartment communities being erected and we do not need another apartment building in the Antioch area. We need more affordable single family houses to promote ownership and personal accountability. We don't need more fast food restaurants. We need spaces for mom and pop retail businesses and walkability to get there.	1/17/2021 7:35 PM
47	No more low income housing in this area.	1/17/2021 4:50 PM
48	If it's made nice that will bring out the people begging for money on every street corner. In my opinion	1/16/2021 11:07 PM
49	No	1/16/2021 9:34 PM
50	I do not want development to push out currently operated small businesses.	1/16/2021 4:59 PM
51	Add attractive trash receptacles on at least 2 major corners	1/15/2021 8:34 PM
52	No	1/15/2021 4:35 PM
53	Please get rid of the panhandling and the drag racing.	1/15/2021 12:02 PM
54	I'd like to have a dog park closer to me	1/14/2021 7:17 PM
55	Please improve this area. It has a bad reputation and looks like it deserves it. I've been here 25 years and have seen it at its best.	1/14/2021 10:47 AM
56	Thank you for considering this area. I live in a beautiful home in Cambridge Forrest subdivision and I often think about moving because the area is so incredibly unappealing with real retail stores or restaurants. Only gross fast food - we've had enough of fast food in our community. Once again, thank you.	1/14/2021 10:08 AM
57	Na	1/14/2021 4:46 AM
58	If regular maintenance will not be kept up on the landscaping don't waste money doing it.	1/13/2021 1:59 PM
59	yes. Force the Kwik Sak on the corner of Morris Gentry Blvd and Murfreesboro rd. to comply with codes. They are chronic code offenders that council members have worked for years to attempt to bring into compliance with little/no results. The property is an eyesore and the owners./operators make NO effort to clean the trash that builds up on and around their property. My company Priest Lake Veterinary Hospital has adopted Morris Gentry Blvd and we clean the road monthly or more often. The majority of the trash is generated by Kwik Sak	1/13/2021 12:12 PM
	which SEVERELY detracts from the neighborhood and what we want to be here in Antioch. Gang signs are also present on property.	
60		1/13/2021 9:37 AM
	Gang signs are also present on property.This neighborhood needs a stronger police presence before any aesthetic improvements!	1/13/2021 9:37 AM 1/13/2021 7:29 AM
60 61 62	Gang signs are also present on property.This neighborhood needs a stronger police presence before any aesthetic improvements! Without that they will not last long and will just be left to deteriorate.One of the major issues with Murfreesboro Rd is the amount of traffic. Improvements should	
61	Gang signs are also present on property. This neighborhood needs a stronger police presence before any aesthetic improvements! Without that they will not last long and will just be left to deteriorate. One of the major issues with Murfreesboro Rd is the amount of traffic. Improvements should not lengthen commuter time for the residents of this area.	1/13/2021 7:29 AM
61	Gang signs are also present on property.This neighborhood needs a stronger police presence before any aesthetic improvements! Without that they will not last long and will just be left to deteriorate.One of the major issues with Murfreesboro Rd is the amount of traffic. Improvements should not lengthen commuter time for the residents of this area.More Hotels would be a good business to add at the mall areaThe community needs to be cleaned up. Crime and loitering is to much. Trash is everywhere	1/13/2021 7:29 AM 1/12/2021 9:53 PM

66	for any improvement we need to stop the street racing on Mboro rd. Something also needs to be done about the homeless people that have taken over every intersection. From I24 to Mboro there is someone selling that newspaper or begging for money. They have ruined any landscaping that is already there.	1/12/2021 3:26 PM
67	Police presence is a must for this area of improvement. It is not safe to live, walk or drive.	1/12/2021 2:52 PM
68	N/A	1/12/2021 2:18 PM
69	This community needs go way deeper than trees and sidewalks. It looks deserted as the whole summer grass was 3-4 feet tall before being cut. It's embarassing yet the taxes are going up. Please I beg you to do better.	1/12/2021 2:11 PM
70	I'm optimistic and have hope. But, I have been this way before for Antioch and have been let down. I hope that good things materialize from this for Antioch.	1/12/2021 1:59 PM
71	Do some homework (if you have not) on these neighborhoods and how they dealt with these issues/what worked- what didn't: Mariemont Ohio and Columbia Md	1/12/2021 11:33 AM
72	No	1/12/2021 11:31 AM
73	Traffic & speeding is a serious problem. Way too many apartments are being built on Murfreesboro Road & especially bell road causing more traffic & backup.	1/12/2021 10:10 AM
74	No	1/12/2021 9:24 AM
75	I do. I feel that you need to include questions/funds to help the police in the area. The south precinct is severely understand and underfunded and for you to be able to build and preserve the upgrades you need police presence. I would not go near any business around those areas if the safety doesn't improve.	1/12/2021 7:37 AM
76	Please clean up trash in area, remove homeless, landscape green areas and sidewalks, unify color and update store fronts. No wild unusual colors. Enforce speed limits and watch for light runners. Please widen old hickory near TA truck stop and pave road. Add side turning lanes and add a no left turn sign at the new Thornton's	1/12/2021 7:04 AM
77	The only business I go to in this area is Walmart. I dont shop at the run down businesses in this area because it is not safe. I will spend more to go to a better area	1/12/2021 1:54 AM
78	None	1/12/2021 1:32 AM
79	What are the next steps after surveys are complete? How will the residents be informed of next steps? What's the timeline?	1/11/2021 11:46 PM
80	Not at this time	1/11/2021 11:08 PM
81	Biggest thing is making the area walking or biking friendly and safe to do so.	1/11/2021 8:52 PM
82	We would love to have our area look like Franklin or Brentwood would. The same care they get. I work in franklin, you can always tell when you get to antioch. Really sad!! We can be better Improvement to the better	1/11/2021 8:46 PM
83	Speeding/racing traffic seems to be a big issue in this area. Anything to make people slow down for safety and any cosmetic improvements to encourage community rather than driving is wonderful.	1/11/2021 7:52 PM
84	Please assess a vacancy tax in this area. A vacancy tax will address eyesore/blighted vacant properties and affordable housing at the same time. Litter is also a major issue in this area.	1/11/2021 6:31 PM
85	Give us our police station and crack down on the race clubs! They nearly killed some friends trying to leave my house to go home one Saturday night.	1/11/2021 4:50 PM
86	The #1 issue in this area is increasing crime (gunfire almost every night) and drag/speed racing. The area continues to decline and we are looking to leave, after being here over 20 years. Unless the crime issue is seriously addressed, I believe said infrastructure and community development will be a waste of taxpayer's dollars.	1/11/2021 4:42 PM
87	Stop all the building! If you can't get the Developers to respect residents while developing projects - stop the building. Ya'll have NO CLUE about infrastructure, and how to get it done around homeowners. It's so sad that Antioch has to be this terrible at this time. We're always in the news about someone getting shot. And why people can drive their cars like they're	1/11/2021 4:00 PM

	driving on a Nascar speedway is beyond my comprehension. Hoping you guys will figure out how to make it a safer place to live. It's clear you have no idea; that's why we're finding someplace else to live. Antioch is NOT the place to be.	
88	It appears this study is aimed at transforming Murfreesboro Pike into an urban enclave rather than having it remain suburban. We should be looking at how to move vehicles more expeditiously rather than slowing everyone down. It may mean constructing tunnels or pedestrian bridges to make walking more feasible crossing the main roads like Murfreesboro Pike.	1/11/2021 2:46 PM
89	My area is Kensal Green off Mt. View and we have lived in this area almost 3 years and still don't have street lights. We have to do something about all the trash everywhere.	1/11/2021 12:57 PM
90	As hopefully we move forward to improving the look of area, safety and reconfigurations need to be addressed at Hamilton Church and Murfreesboro Road intersection. And honestly, they need to continue on down into District 33 all the way to Hobson Pike. A turn lane needs to be installed at Owendale at that light, there needs to be a four way light at Mt.View intersection and all of Hamilton needs to be widened with a sidewalk on one side to have continuous design flow. Hamilton/ Zelida all need to be completely grinded down and repaid especially by the Walmart area. It's a horrible pot hole prone mess. Brush needs to be cleared in the area to promote curb appeal. And I've said it for years that if Wal-Mart had a second entrance via Murfreesboro Road by using the back side of their lot as an alternate entrance and exit it would improve traffic congestion on Hamilton Church and the Walmart property itself. Because it is almost impossible to make a left hand turn onto Hamilton church and Zelita from the current entrance and exit design at peak times.	1/11/2021 12:54 PM
91	Remember this - good community planning does not impede the rights of property owners - a person should be able to use/improve/enjoy their property as they want within reasonable zoning restrictions without overt interference from the gov't or from neighbors who cannot prove direct harm from that intent - e.g. while i like some colors more than others, I don't want my neighbor to tell me what color to paint my building.	1/11/2021 12:44 PM
92	Good luck. This will be a BIG job that will take years to be fully realized. I appreciate Metro's decision to understand this problem.	1/11/2021 12:04 PM
93	Please get the homeless under control. They pose a safety risk and they leave trash everywhere. Also make store fronts clean up there stores and signs on the outside, it looks horrible.	1/11/2021 11:37 AM
94	It would be great to improve space with trees, medians, and gardens, however at them moment the infrastructure in the area is lacking and is missing the basic structure. Speeding and reckless driving occur frequently in the area making it unsafe for any pedestrian or cyclist.	1/11/2021 11:20 AM
95	We are overwhelmed with traffic due to clustered housing	1/11/2021 10:39 AM
96	No	1/11/2021 10:30 AM
97	We have a pedestrian problempeople in dark clothing walking on roads with not much light. We have people parking cars on the road. We have people that dump furniture, especially mattresses on the road. All these things "junk" up the neighborhood and cause crime.	1/11/2021 10:26 AM
98	No	1/11/2021 9:53 AM
99	Security and car racing is the main issue in our area. Too much crime. Hit and Run. This was not an issued alluded to in this survey.	1/11/2021 9:18 AM
100	In general, this entire area has been going downhill since i moved here in 1988. i'd love to see it revitalized and to not be embarassed when i tell people i live in Nashboro Woods/Village. Thank you!!!	1/11/2021 8:55 AM
101	I am for anything that will clean this area up and make it more appealing to detail and development. I own a house here and I really pray I made a good investment but I need for the area to improve to do that.	1/11/2021 8:49 AM
102	I think a lot of the questions about "where should XXXX go" are too specific without giving people choices/options specifically about where things could go - I just live nearby and drive through these areas, I haven't memorized every corner/intersection etc. So a lot of those type of specifics are asked without any context meaning not very productive of a way to ask. Give	1/11/2021 8:41 AM

options, pick A B C show people what the options/choices are - more productive than asking generalized things like where should a park go?

	generalized things like where should a park go:	
103	We need side walks on Mt. View rd. It's dangerous for people walking, especially at night	1/11/2021 8:34 AM
104	Worry about a Police presence and crime before updating landscaping and sidewalks please	1/11/2021 8:19 AM
105	Please do not take away our history or decrease lanes of traffic. I know some of the older buildings are primarily concrete block, but Antioch's history is that of a farming community. We don't have much of that History left. Please don't take what we have.	1/11/2021 8:17 AM
106	I've always have an issue with this area because the planning for the area has been so scatter shot. The increase in traffic moving down Murfreesboro Road has made anything like what has been proposed a mu point. We have crime and trash. Get rid of those things and then think about renewing the area.	1/11/2021 7:47 AM
107	We will have to wait and see if our elected officials listen to our comments and suggestions or just follow their own plan.	1/11/2021 7:38 AM
108	that whole shopping center at Bell & Murfreesboro where Kroger used to be needs to be torn down as well as the buildings on Bell Rd behind Pizza Hut. They are an eyesore	1/11/2021 7:15 AM
109	any improvement would be a appreciatedespecially a police precinct!!!	1/11/2021 6:36 AM
110	I hope to see the area improve, but until we see more police and more enforcement of traffic laws, many people will be discouraged from walking or biking through this corridor.	1/11/2021 4:51 AM
111	Police precinct is just to change the image , reputation & safety for this area.	1/11/2021 3:44 AM
112	A Local Police Station would be nice.	1/11/2021 2:03 AM
113	no	1/11/2021 1:29 AM
114	there's just to much construction going on in nashville and antioch, and surrounding areas. we need to give back some green space and give back to the animals and stop all the building!	1/11/2021 1:24 AM
115	Rarely see any police officers in that area.	1/10/2021 11:56 PM
116	Excited the city is looking into this area! It needs a little love!	1/10/2021 11:49 PM
117	The Community need more Government assistance with property standards enforcement; with strong enfaces on Landlord /Tenant property maintenance and upkeep.	1/10/2021 11:32 PM
118	The grass is allowed to get high and is not cut enough on Murfreesboro Pike in the summer. Looks really bad.	1/10/2021 10:20 PM
119	The number one thing that will make the area more attractive to individuals and businesses is increased police presence. The top complaint I hear from neighbors is safety.	1/10/2021 10:16 PM
120	Im excited to see whats coming to Antioch. Antioch is underestimated I know Antioch will come up again	1/10/2021 9:35 PM
121	We WANT/NEED our K-mart police station!	1/10/2021 9:01 PM
122	Can we really afford this study right now? How much of the information in the 300 pages is going to be repetitive? I know this is revitalizing and not a new build but let's start with sidewalks on hamilton church and go from there.	1/10/2021 8:54 PM
123	We truly need some greenspace in the area and safe walking areas. Folks need to get out of these subdivisions and walk more. Having to drive distances to a decent walking area could be discouraging to folks who know that they need to get moving.	1/10/2021 8:38 PM
124	It's a good try, but as usual is too generic. Fix the intersection at Bell and Mboroso dangerous. Spend money on better traffic and police presence-finish the new precinct at the old Kmart and not planting trees on the street. Too much crime here. METRO is broke right now, we don't need this right now it is a luxury not a requirement. I love trees and parks, but I'd rather be safe first!	1/10/2021 8:25 PM
125	I think that if you make physical improvements to the study are without more of a police presence it will be a waste of time and money. The area needs to be safe before this work can be done. I do not believe the city manages the budget properly to maintain these improvements on a long term basis.	1/10/2021 8:05 PM

126	Please clean up I 24 exit Haywood lane, Also make the entrance to I 24 wider. Clean up Nolesville by the fair ground all those junk car places need to go, old buildings need to demolish.	1/10/2021 8:03 PM
127	Antioch needs more of a Police presence, littering stopped, and we need the drag racing vehicles impounded permanently.	1/10/2021 7:34 PM
128	Please keep the residents and community abreast of the changes. The survey is a great start of involving the community in the planning.	1/10/2021 7:24 PM
129	Give us our police back!!!	1/10/2021 5:53 PM
130	Wish I could give more input- I retired 3 yrs ago from San Francisco- have a daughter here is the reason I moved here.	1/10/2021 5:47 PM
131	Please cut enforce fines and legal action for drag racing! It is the biggest obstacle keeping me from walking in the area and a major contributor to why I avoid driving there. Additionally, I can hear it from my home at night (in a development, not directly off of a major road).	1/10/2021 5:28 PM
132	no	1/10/2021 5:22 PM
133	At this time, the entirety of the study area feels unsafe, not at all pedestrian friendly, and just industrial and poverty stricken. It doesn't feel like a city or a neighborhood should.	1/10/2021 5:16 PM
134	Thank you for asking!	1/10/2021 5:03 PM
135	N/A	1/10/2021 4:58 PM
136	Yes! We need HEALTHIER food options. Everything built that's related to food is bad for us - mainly fast food. How about some Chipotles, Juicing bars. We need things to promote healthier living - eating and areas to workout.	1/10/2021 4:23 PM
137	One other thing to consider is traffic enforcement. I drive Bell Rd to Cane Ridge every day before the pandemic and often now. I've never driven anywhere in Nashville where there are higher rates of speed and most especially people intentionally running red lights. It's a scary place to drive.	1/10/2021 3:43 PM
138	Thank you	1/10/2021 3:13 PM
139	I would just like to see our town easier to get around and feel safe in doing so. To be able to clean it and add some fresh beautiful things would be wonderful!	1/10/2021 1:41 PM
140	Yes. It would be nice to see a sport and activity complex/community center. Something that offer year round indoor and outdoor activites.	1/10/2021 1:31 PM
141	Priority 1:. Fix the timing of the lights going to I-24! They ALL need to be red or green at the SAME time! They way it is now, bunches up traffic and has for YEARS! 1a:. When the lights getting onto 24 are red, then the lights turning onto Bell Rd are green. The turning lane UNDER the train tracks, needs to be green a little longer because it backs up traffic for those going to Bell Rd.	1/10/2021 12:54 PM
142	The area should be beautified, parks, greenway, walk ways, tress	1/10/2021 12:05 PM
143	The panhandling is out of control in our area. Increase in trash and items left each day causing our area to look bad.	1/10/2021 11:44 AM
144	No more apartments. The zoning for apartment and residential development is going relatively unchecked and is approaching the level of being inundated.	1/9/2021 8:08 PM
145	Investing in this area will only work if crime can also be decreased.	1/9/2021 7:54 PM
146	I think solutions should be aimed at specific problems. This community needs to solve for traffic, local culture, homelessness, inadequate traffic light timing, and lower levels of community engagement. This survey neither asks about nor discloses the problems this community prefers to solve first, nor how these pre-fab solutions will explicitly address the problems our community wants to prioritize.	1/9/2021 7:37 PM
147	Civic improvement is great but with the enormous debt our local government put us in, this matter should wait. What we need is to improve public safety, more police and fire. Our police department is a third of what it should be.	1/9/2021 7:26 PM

148	Get rid of chain restaurants and make businesses like mechanics and tire shops to keep a clean look. Speed limit is a must	1/9/2021 5:41 PM
149	It is not helpful to continue adding apartments/housing to this area without quality food and shopping options.	1/9/2021 5:34 PM
150	I see the coming gentrification of the area. The first property to be affected will likely be the trailer park. Besides the property adjacent to NFD Station 33 and the property adjacent to CVS, it is the largest piece of property that would likely be available for development once such a plan was undertaken. Of course, where are the occupants of this marginal housing going to go?	1/9/2021 3:50 PM
151	We have to make the traffic a priority and then address the landscape	1/9/2021 3:39 PM
152	Do not make any landscaping that imterfers with drivers' ability to see safely.	1/9/2021 2:32 PM
153	We need more developed area for schools. Most ideas that we see are catered to the growth of housing, but nothing to accommodate the additional children that move into homes and apartments.	1/9/2021 12:51 PM
154	Please clean it up!	1/9/2021 12:50 PM
155	This area definitely needs a facelift. It needs to be cleaned up as well. Don't just build it and forget it.	1/9/2021 11:40 AM
156	It only let me choose three on the question where the answers included public art. I wanted to also include public art, but didn't want to give up street trees, bike racks and my other answer to do so. Please include public art.	1/9/2021 11:10 AM
157	We do not need more apartments in the area. We need a more effective means of litter control. I love the small businesses in this area - I would hate to see development move them out.	1/9/2021 8:09 AM
158	I have lived in this area for 43 years. And it has broke my heart to watch our area go down hill. Thank you Delisha Porterfield District 29.	1/9/2021 8:02 AM
159	More safety, sidewalks, slower speeds, and educating drivers pedestrians is a big key to this being successful. Please don't approve any more appartments. Stop building on green space and make use of the existing structures or tear them down.	1/9/2021 7:29 AM
160	I worry about the folks walking Murfreesboro Road, up the area between Bell Rd to the Hamilton Church Rd areas with the lack of sidewalks specifically on the side next to the firestation and CVS	1/9/2021 6:56 AM
161	Revitalizing this area would re-engage a huge portion of the south side of the city. Getting more Nashvillians to see that the south side can be home, safe, and welcoming, would be great for driving new business to the area and filling service gaps that exist here. This would potentially also lower crime in the area. This is something south Nashville really is in need of.	1/9/2021 2:10 AM
162	Any improvement would be a vast improvement. Sooner rather than later.	1/9/2021 12:18 AM
163	While I appreciate that consideration is being made to implement changes, please remember the downstream impact to the communities adjacent to these corridors. Our communities are busting at the seams and you keep adding more houses, more apartments. Our traffic is terrible. We need no more homes and apartments in these areas. Making it pretty won't make a difference to those who live here.	1/8/2021 11:01 PM
164	The light at the Hamilton Church/Murfreesboro Pike intersection are absolutely terrible and dangerous. There are frequent car accidents there due to the coordination/timing of the lights.	1/8/2021 10:41 PM
165	Try getting the youth of the community or those in the community who are younger to voice their opinion more on issues such as these. We are the ones who will have to deal with how our community will be affected from any changes in the future.	1/8/2021 10:22 PM
166	Why not extend to Mt View Rd / Murfreesboro Rd would be more cohesive	1/8/2021 10:19 PM
167	How does this study relate to the One Nashville study that was conducted years ago? I think that's what it was called. Community members gave a lot of input and there were community members and metro government people and meetings and pretty maps and renderings of what could be, but I'm not sure that things moved forward from there.	1/8/2021 9:40 PM
168	No more apartments or townhomes	1/8/2021 9:33 PM

169	Please. Please stop allowing multi unit / apartment building to be build in the surround area. We need things to do here we need cultural activities and places to gather, not more multi unit / apartment building. Please.	1/8/2021 9:22 PM
170	Make a regional plan for the whole southeast.	1/8/2021 7:18 PM
171	Try and get pedestrians to use the crosswalks instead of crossing the middle of the road especially at night when they can't be seen.	1/8/2021 6:47 PM
172	I would love to see public art / parks that celebrate the rich diversity in our community. Any improvements should reflect the people who currently live here.	1/8/2021 6:22 PM
173	This is much needed and I'm excited to see what can be done!	1/8/2021 5:37 PM
174	More retail or nice restaurants would be awesome.	1/8/2021 5:36 PM
175	Biggest concern after living here 30 years, safety	1/8/2021 5:29 PM
176	Murfreesboro Rd. is a mess right now. An astonishing amount of retail and dining has vanished and we are left with dangerous, empty buildings and a community that has to leave our area if we want something more than Dollar Trees. We have no place to meet, have fun, or enjoy building community. The abandoned buildings contribute to unsafe conditions, invite and encourage a homeless population, and are unattractive. With all the growth in Nashville, why have we been left behind? I don't want to live in Brentwood with retail and apartments on every road. I also don't believe we should tolerate graffiti, unfinished business attempts, and business that doesn't improve the community or invest in our infrastructure like run down long term hotels, adult stores, and trucking industry. We have an amazing, diverse community with food, music, and heart. We should embrace this and encourage mom and pop start ups from our local talent to make Antioch a destination and still respect our community and our greatest resource, our beautiful green space.	1/8/2021 5:27 PM
177	We need much severely increased police and law enforcement agencies working our area and making a difference	1/8/2021 5:25 PM