

Special thanks to:

Matt Warren

Executive Director of Cross Point Church





Welcome

Lucy Kempf

Executive Director of the Metro Nashville Planning Department



Agenda

WELCOME

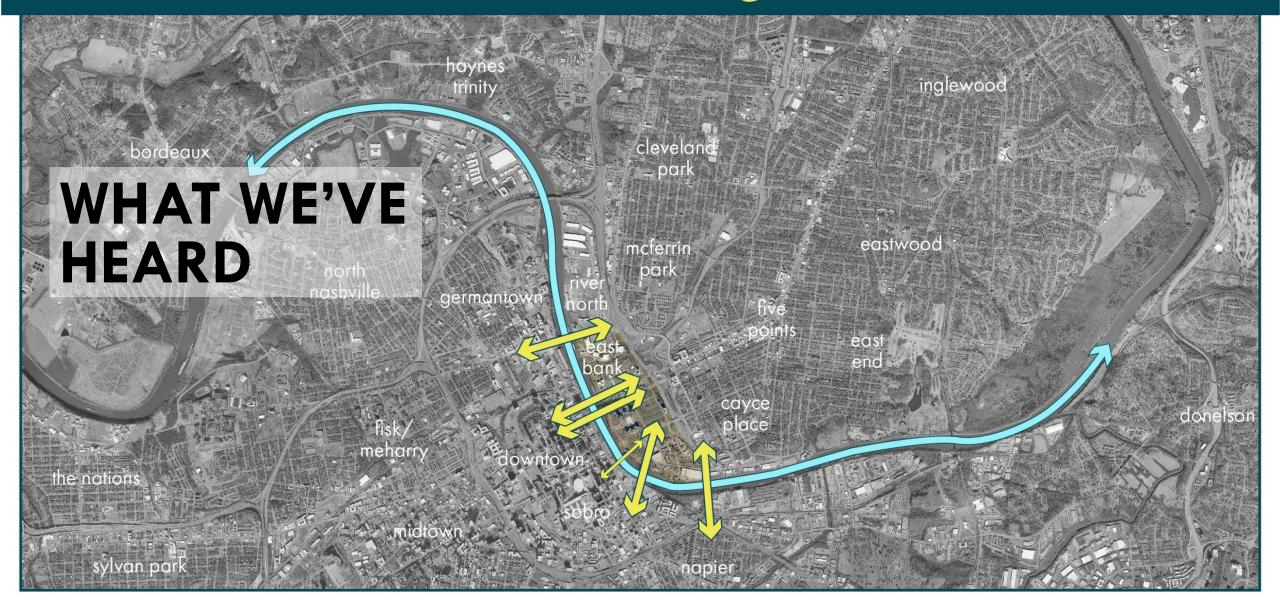
WHAT WE'VE HEARD

EMERGING CONCEPTS FOR PUBLIC REVIEW

WHAT'S NEXT

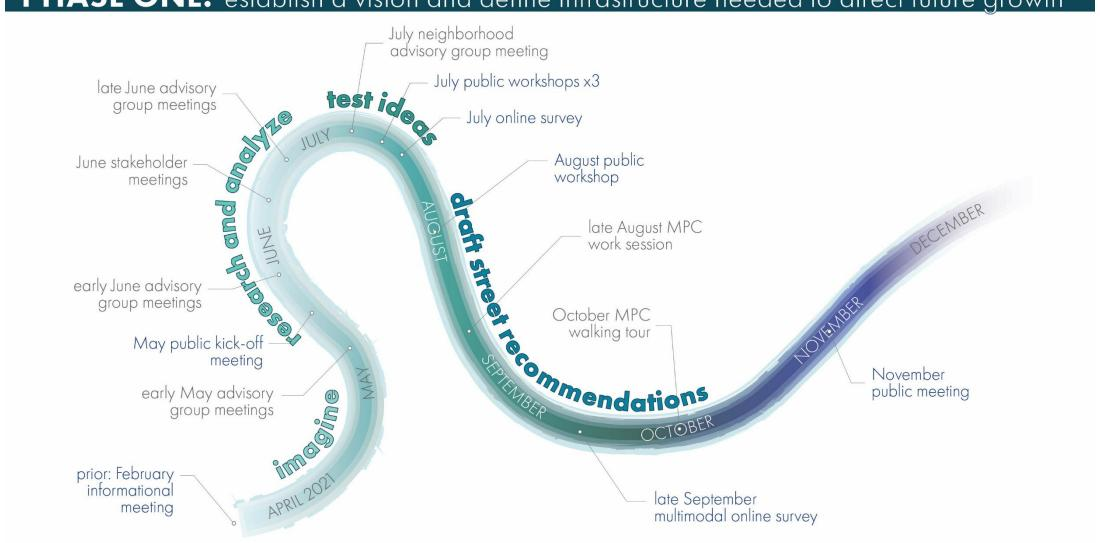
COMMUNITY Q & A

a l'imagune eastbenk



Community Engagement

PHASE ONE: establish a vision and define infrastructure needed to direct future growth



Community Engagement

18 public meetings (to date)

Virtual and in-person 700+ attendees

3 online surveys

1,500+ responses

930 e-mail subscribers

Multiple property owner meetings

150 technical meetings





East Bank Multimodal Survey

magine Fact Bank is a planning study boused on 356 acres of the Fact Bank directly acress from down room factive like This Creat Bank study and is bounded by 1944 in the ever and suich, the Combenied Machine Res was, and Jeffe con Sheet to the north.

The Study Is looking at mobility, build use, urain one so, open space, and environmental realization program otherwise. Conclusively make the description of a file. The IS is Currently we are in the first phase of work, a key component of which is to study the issues and apportunities related to mobility in this area and to develop possible solutions. This round or engagement will guide the project team or your mobility concerns and apportances.

this curvey will take less than to minutes to complete. Thank you for taking the time to provide your important reachable.

For more information on the Fast Dank Study please visit Imagine Fast Back

ete





Top Concerns

> Better, Safer and Easier Connectivity

Riverfront Access & Resiliency

> Destinations for Nashvillians

> Equity & Affordability





Top Concerns

"Promote the ease of alternative forms of transit to reduce the reliance of vehicles"



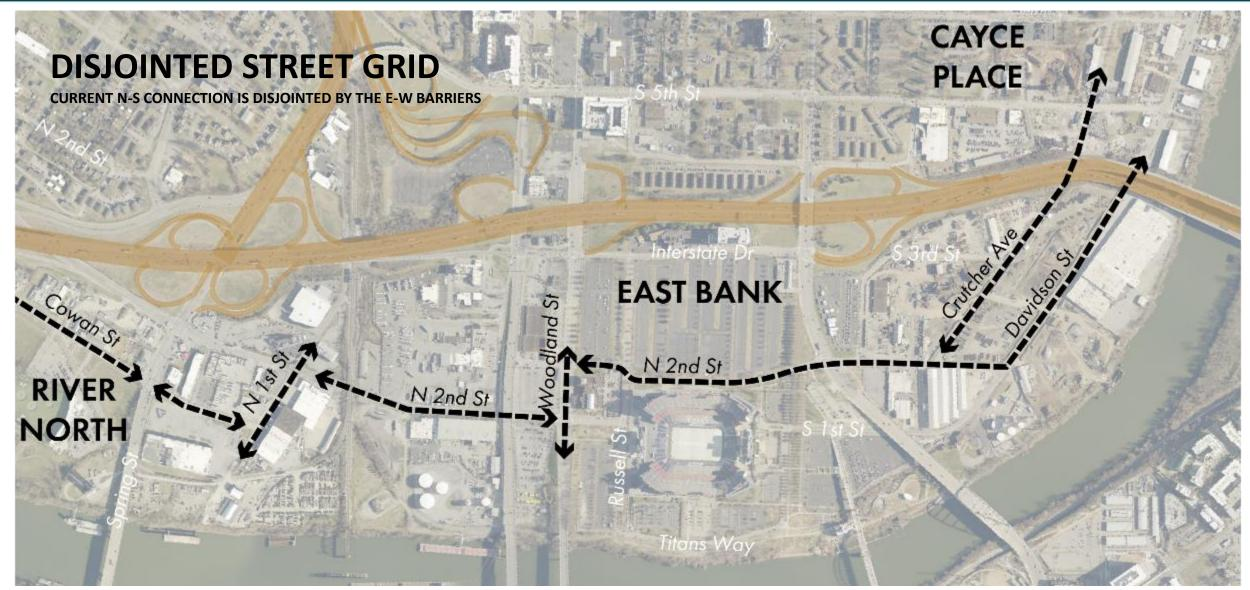
Better, Safer and Easier Connectivity





"Connections and continuity to downtown is paramount to the success of the whole district"

The East Bank Grid Today



The East Bank Has the Potential to Serve Many Uses and Needs, but needs new infrastructure to do so



1/2 Square Mile Downtown

 $\frac{1}{2}$ Square Mile on the East Bank

What mobility/transportation challenges exist on the East Bank today?



Results from 5/11/21 meeting

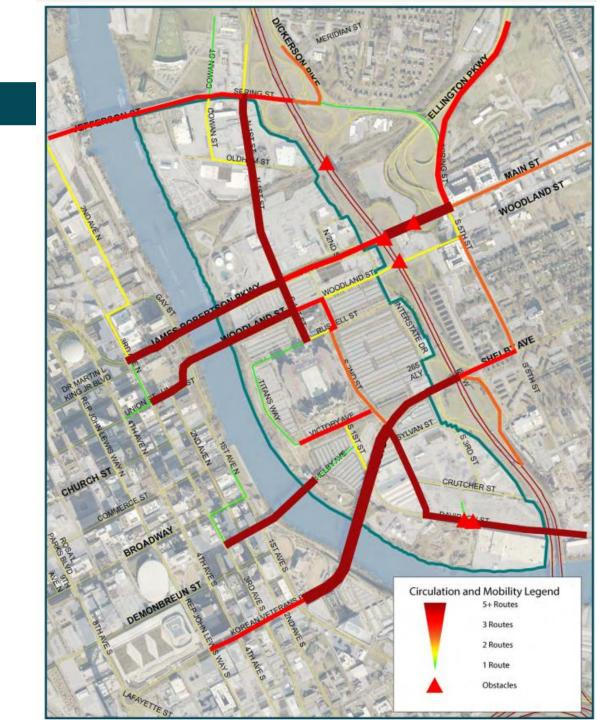
Summer Workshop Results

Station 3: Circulation and Mobility

Streets used most often:

- James Robertson Parkway
- Woodland Street
- Korean Veterans Boulevard
- N 1st Street

Obstacles located at interstate intersections

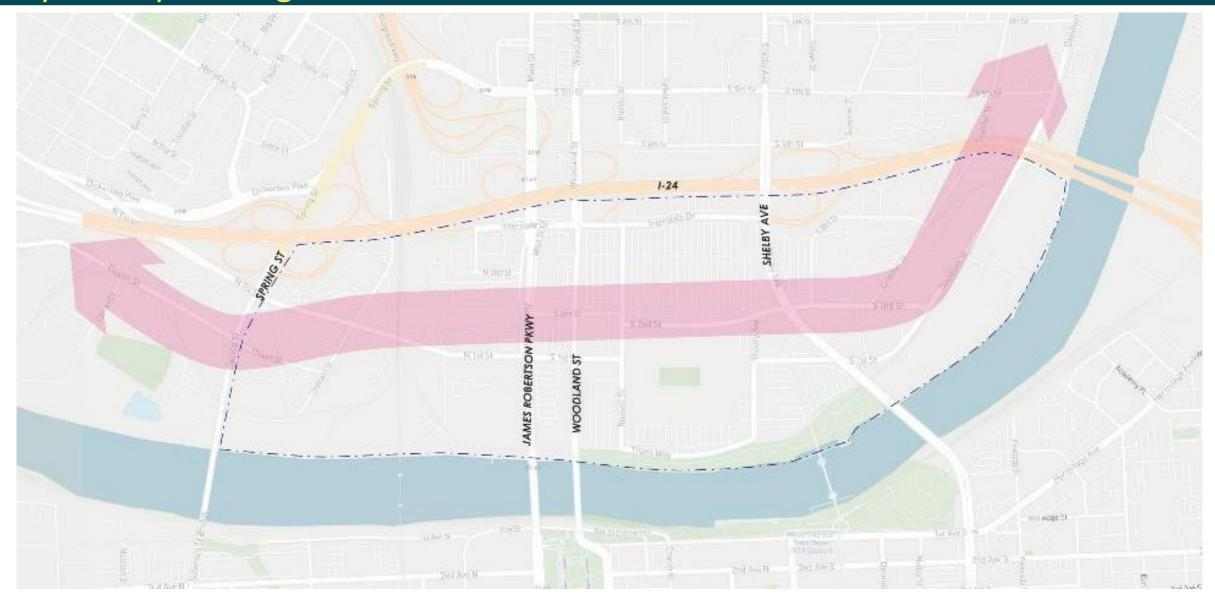




Is it important to build new street connections on the East Bank?



July Conceptual Alignment of a Multimodal Boulevard



October Multimodal Survey Results

What would you most prefer the design of a new north-south spine to make possible:



Provide more spaces to walk and bike

Provide landscaping that buffers the pedestrian and cyclist from the road



Provide dedicated transit lanes

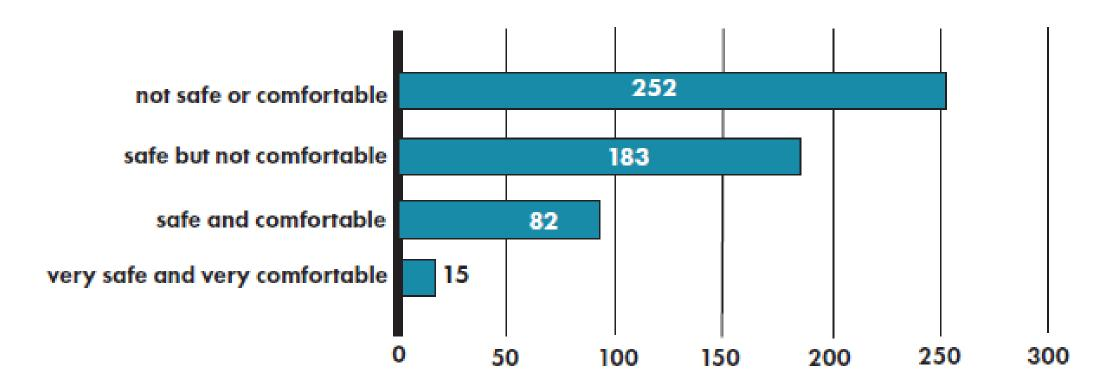


Do you walk or bike in the East Bank Study Area for leisure?

Yes, I often walk or bike in the study area.	Yes, I sometimes walk or bike in the study area.	No, I never walk or bike in the study area.
38%	35%	27%



How safe or comfortable do you feel when walking or biking in the study area?





What are your mobility priorities for work on the East Bank?

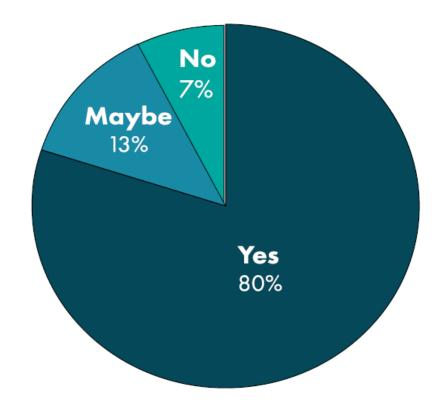




new sidewalks	
new greenways	
new bike lanes	
new crosswalks	
dedicated transit lanes and stops	
new streets	
least important	most important



Do you support transit-oriented development around a new North South Spine Street on the East Bank?



Pursuing a Multimodal Boulevard



Top Concerns

"Extensive canopy producing street tress, landscape buffers, and stormwater infiltration areas should be provided"







"River activation and usage as mobility"

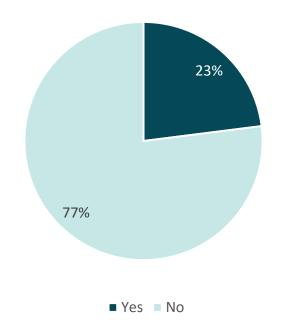
What types of new green spaces do you want to see on the East Bank?



July Boaters Survey Results

- Top reasons boaters go downtown
 - Restaurants/bars, Entertainment, Events

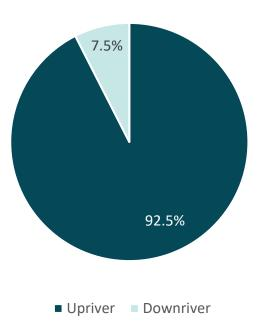
Do you use the Downtown Docks?



Top amenities desired

Docks/slips, Restaurants/bars, Fuel

Where do Boaters come from?





Summer Workshop Results

Station 4: Resilient River

How do you see the Cumberland River in Nashville today?





economic generator 42 total votes



pass over on my way somewhere else 36 total votes



Summer Workshop Results

Station 4: Resilient River

What environmental concerns do you have about the Cumberland River?





flood hazard 37 total votes



loss of native habitat 26 total votes



Summer Workshop Results

Station 4: Resilient River

What would make the river more appreciated as a community resource?

waterfront dining and viewpoints
56 total votes



waterfront greenways
49 total votes



stormwater filtering 42 total votes



walking paths
40 total votes



Topics we are exploring:

- Flood modeling with the US Army Corps of Engineers
- Researching best practices in environmental resiliency
- Exploring standards for green streets
- Exploring the concept of performative landscapes

Top Concerns

"space needs to attract community members besides honky tonk/country and affluent"

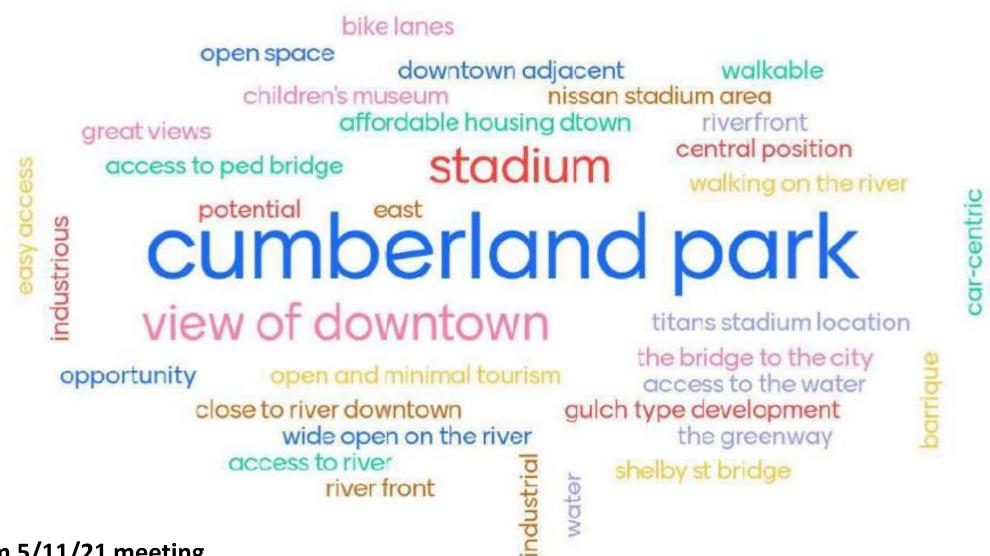
"Ideally a space that those in the community/city would want to use and not avoid"

Destinations for Nashvillians



"If Broadway is focused on celebrating the artistry and creativity of Nashville for tourists - let's celebrate the artistry and creativity across the river for residents"

What do you like about the East Bank today?



Results from 5/11/21 meeting

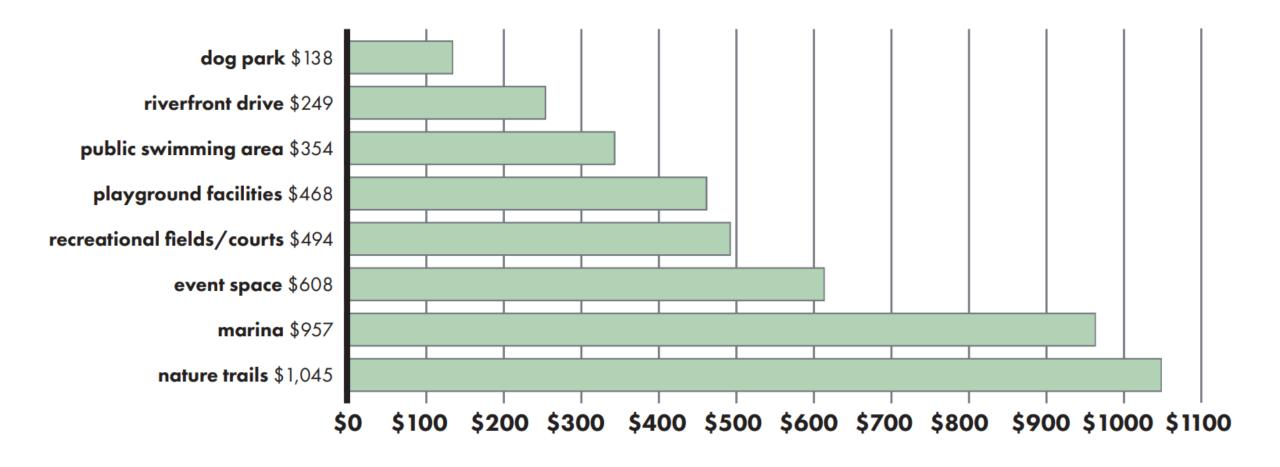
What would you like to see on the East Bank?



Results from 5/11/21 meeting

Summer Workshop Results

• Station 1: Programming of Public Spaces



Summer Workshop Results

Station 2: Authenticity

THE PLACE YOU TAKE YOUR FAMILY OR GO TO BE WITH FRIENDS...



five points
21 total votes

THE MOST BEAUTIFUL PLACE...



cheekwood
32 total votes

THE PLACE YOU GO TO RELAX OR RECHARGE...



shelby bottoms park and greenway

41 total votes

Summer Workshop Results

Station 6: Land Use Mix

Which land uses do you want to see on the East Bank?



mid-rise mixed-use 132 total votes



low-rise mixed-use 121 total votes



live-work 120 total votes

Top Concerns

"working-class people deserve access to greater mobility and accessibility just as much as anybody else. Make sure this plan includes thinking about affordability"



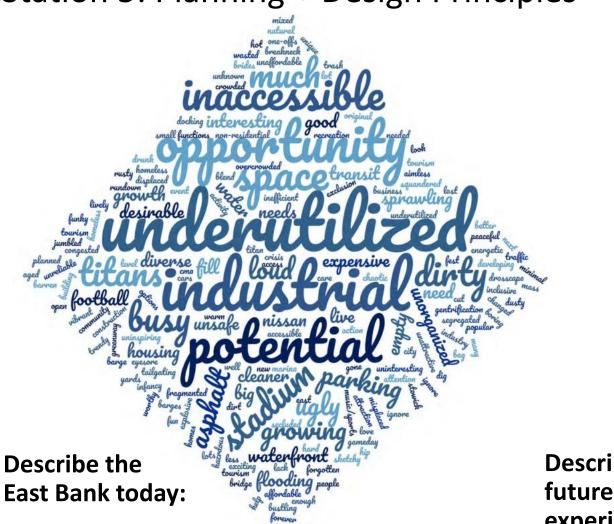
Equity & Affordability



"safety, access to river and greenway for all"

Summer Workshop Results

• Station 5: Planning + Design Principles



Describe how you want future generations to experience the East Bank:

October Multimodal Survey Results

The 3 most important topics to be addressed next:



Affordability of housing



Greenways, parks, and spaces for play



Environmental sustainability and resiliency

an eastbank for all is...

multimodal transportation planning

objective: promote equal access to the East Bank to all users and modes







open spaces and environmental resiliency

objective: protect and provide access to open spaces and other vulnerable environmental features on the East Bank







site planning and development review

objective: ensure new plans meet the community vision





economic and social opportunities

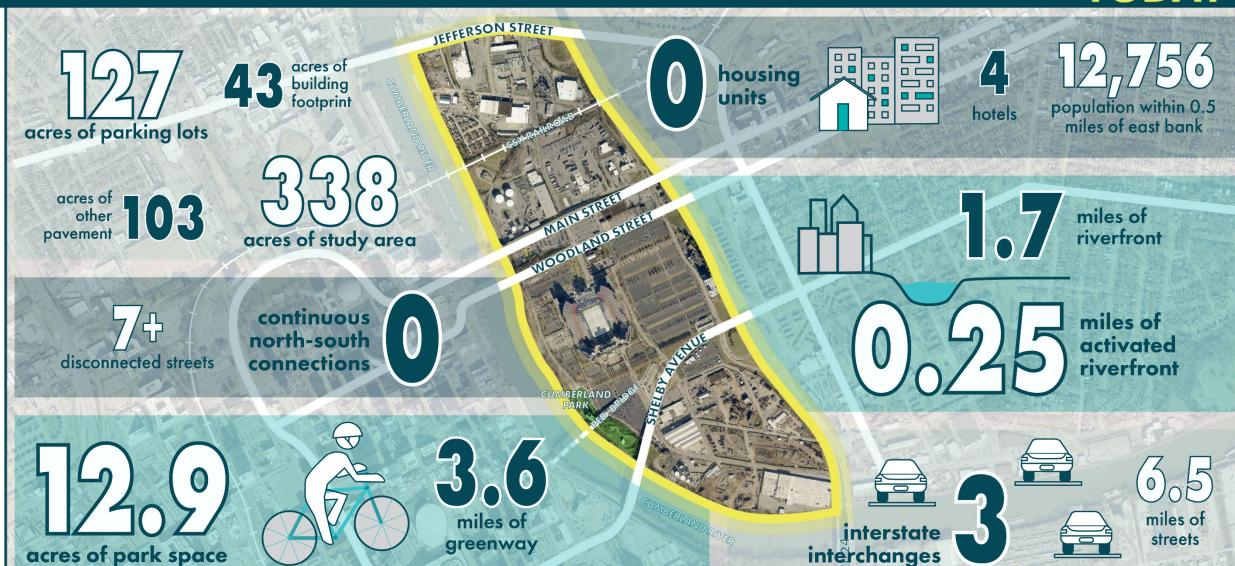
objective: invest in public infrastructure and diversify land uses to create more opportunities for people on the East Bank



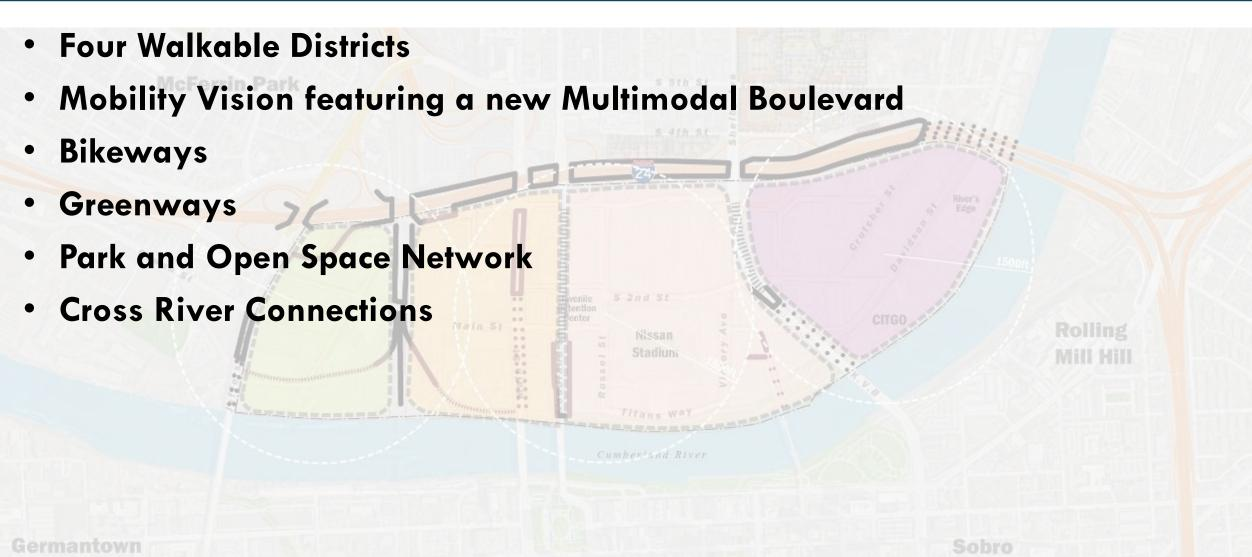




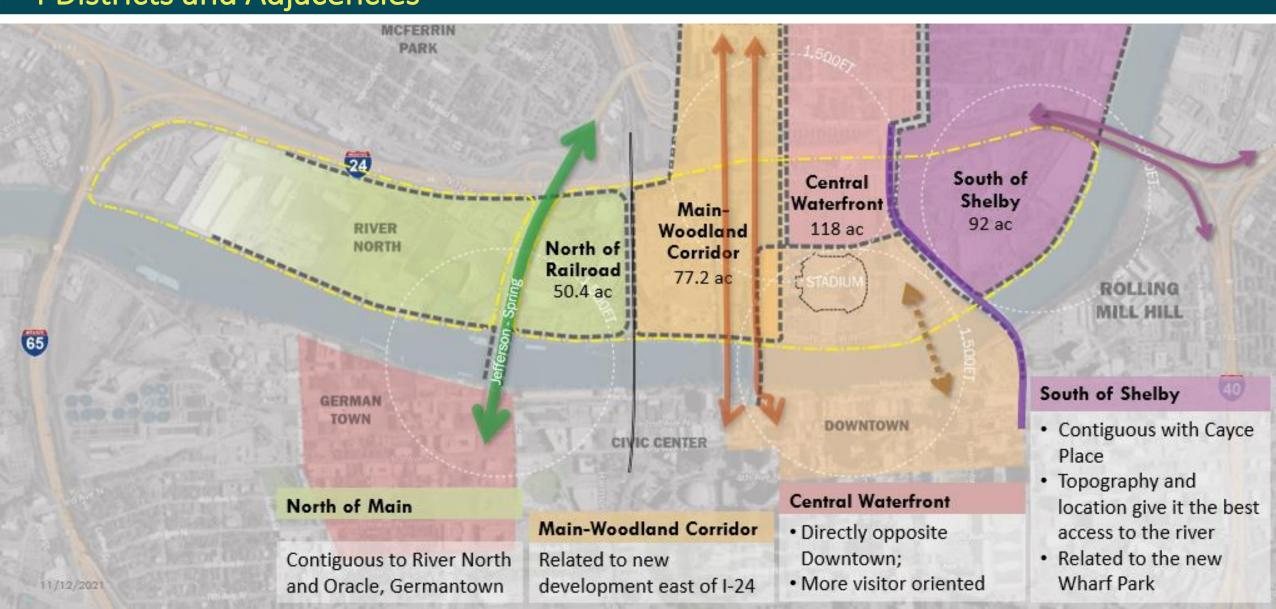
imagine eastbank TODAY



Conceptual Framework



4 Districts and Adjacencies





il imagune eastoenk



Mentimeter Instructions

 During this section, there will be several questions posed to the audience.

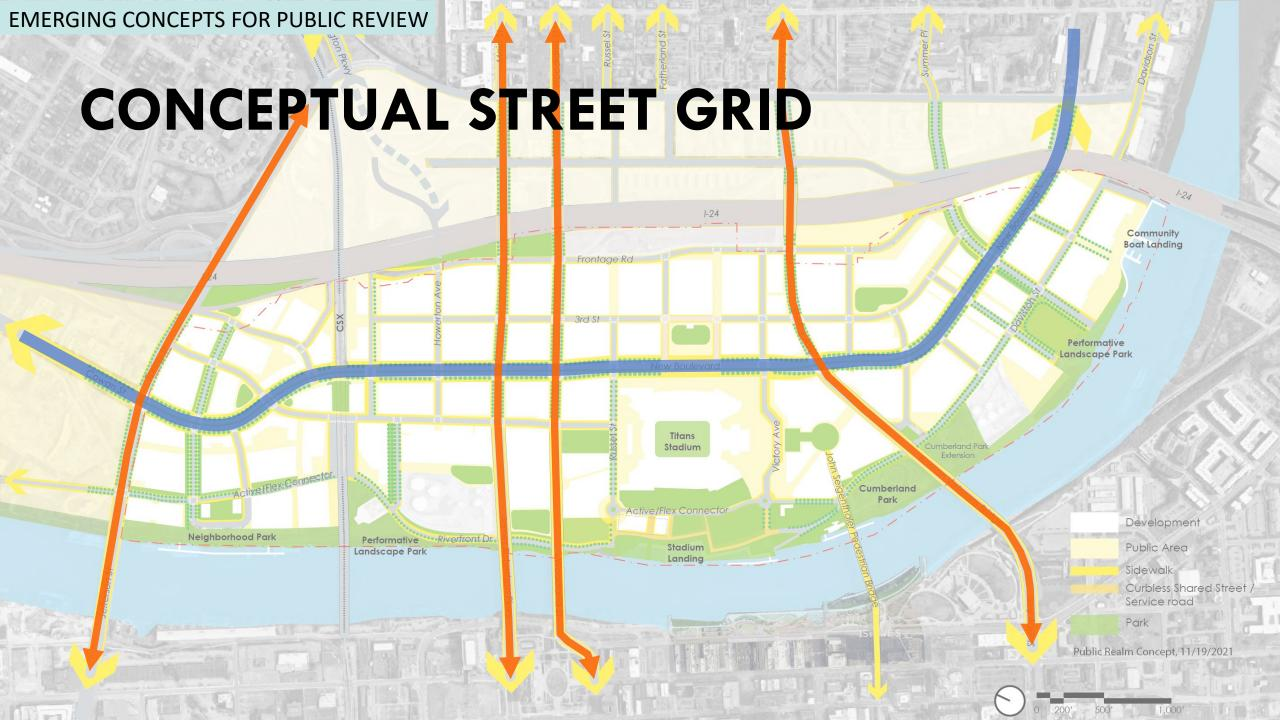
- Please use your phone or computer to log in to <u>menti.com</u> using the following code: 2467 8684
- The feedback you provide will help us refine the emerging ideas that we are presenting tonight.
- Tonight is the first reveal of concepts, there will be plenty of opportunities for feedback.

• Paper copies are available, please ask a staff member.




il imagune eastoenk








Maine Avenue, Washington DC



Maine Avenue, Washington DC









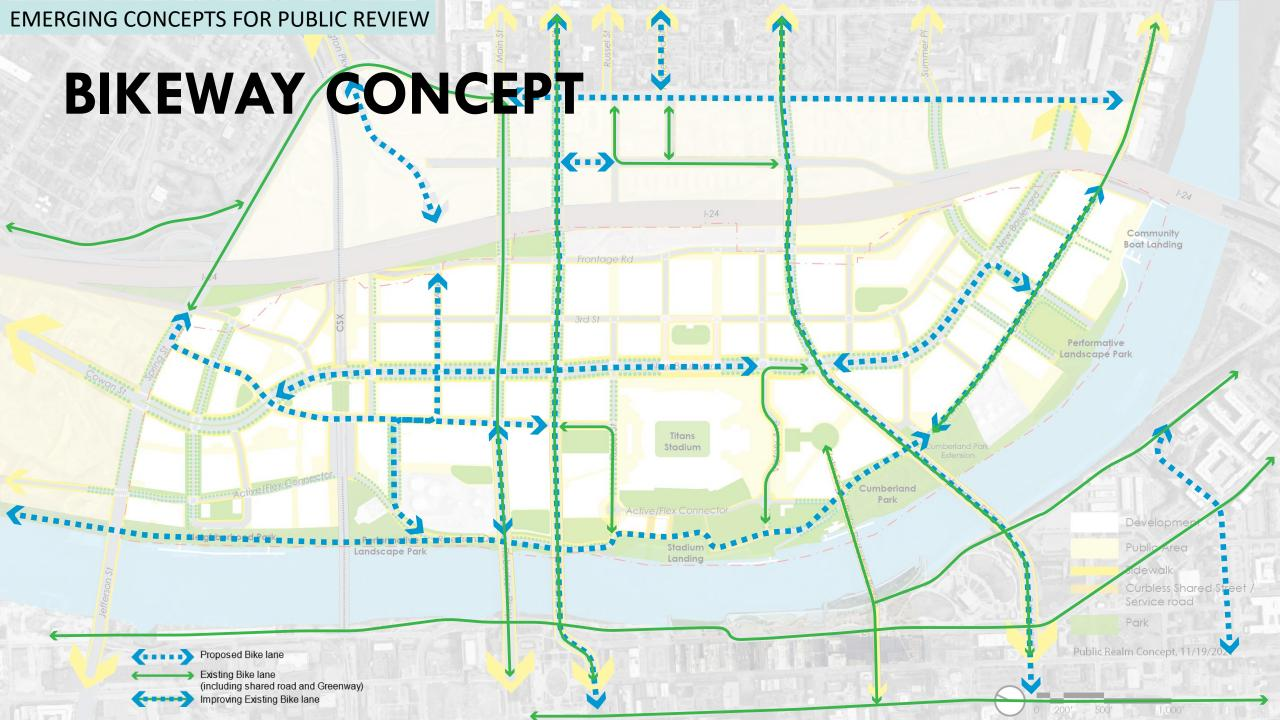
Mentimeter Question

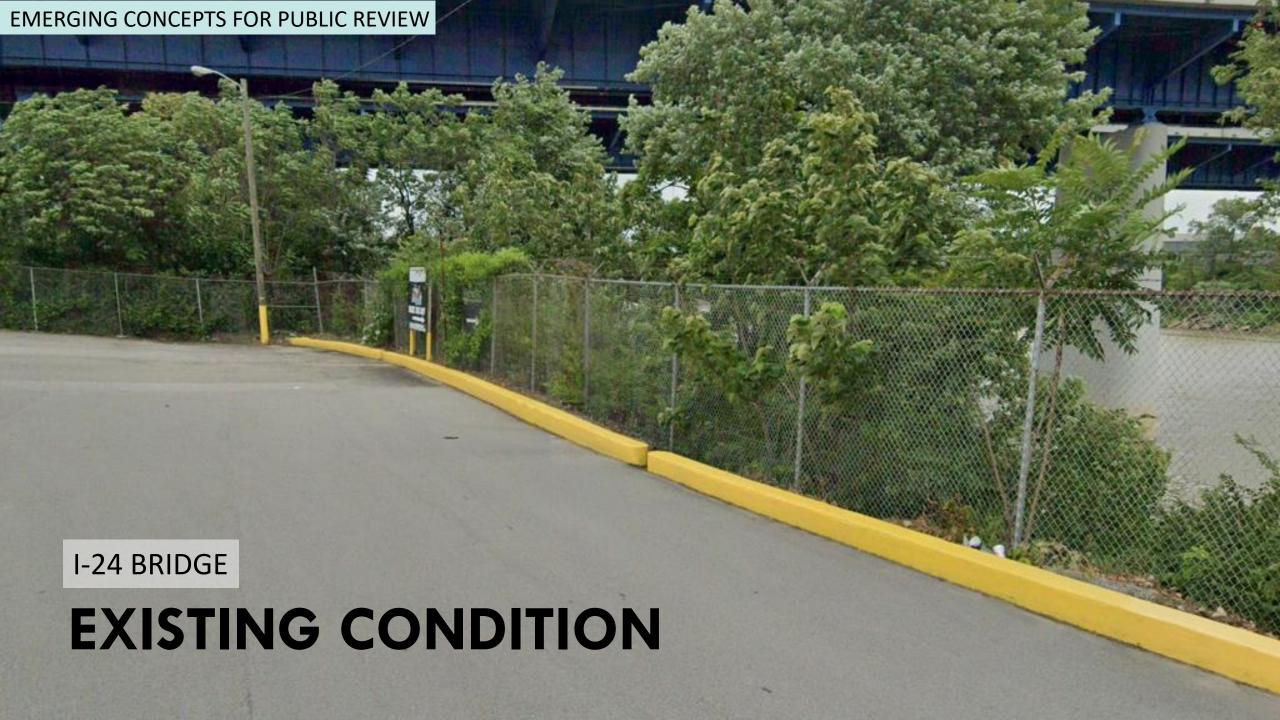
• In terms of connectivity, do you think the conceptual street grid and multimodal boulevard are an improvement over the existing conditions?

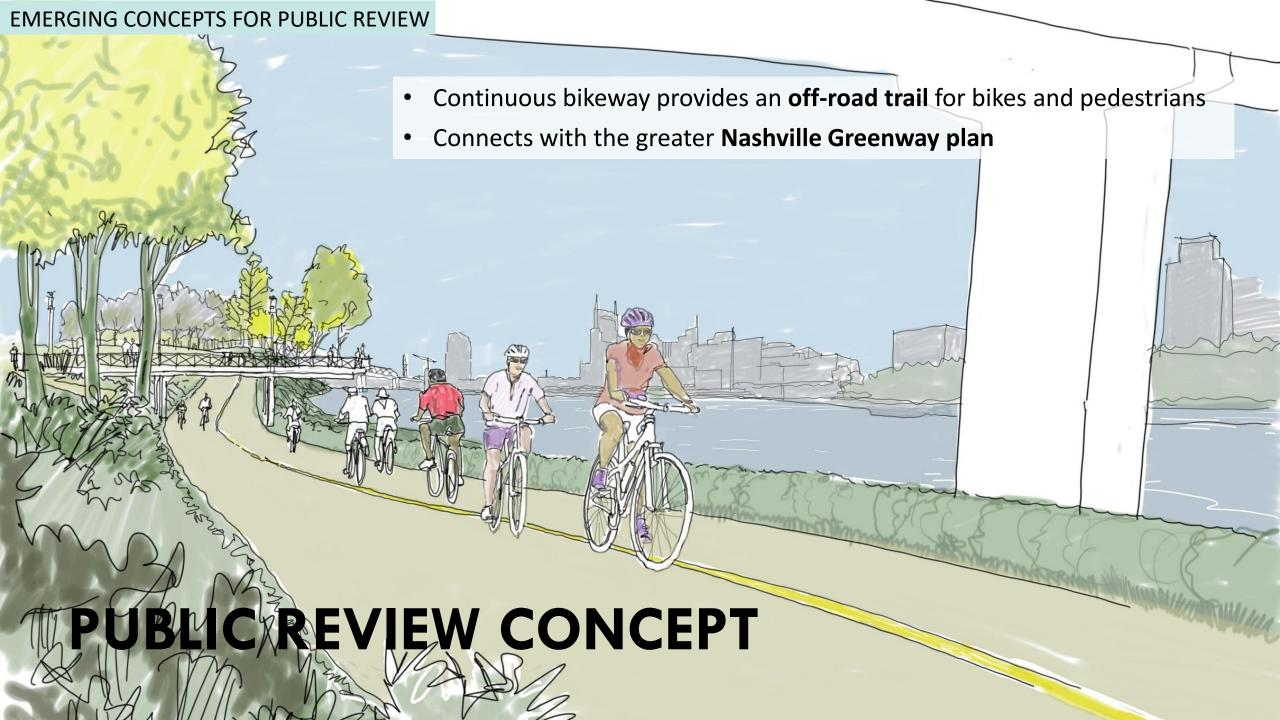
What elements are missing from this sketch?

in inagune eastbenk











Mentimeter Question

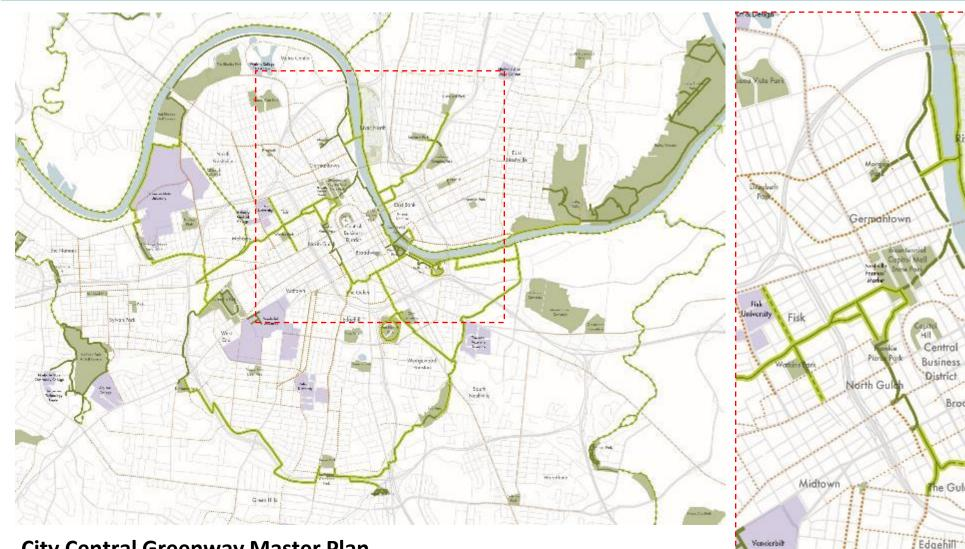
- What is your preference for bike lanes on the East Bank? Choose one of the following:
 - fully separated lanes, off vehicular streets
 - integrated into all streets as shared facilities
 - prioritized on major streets

What is missing from this sketch?

in inagune eastoenk

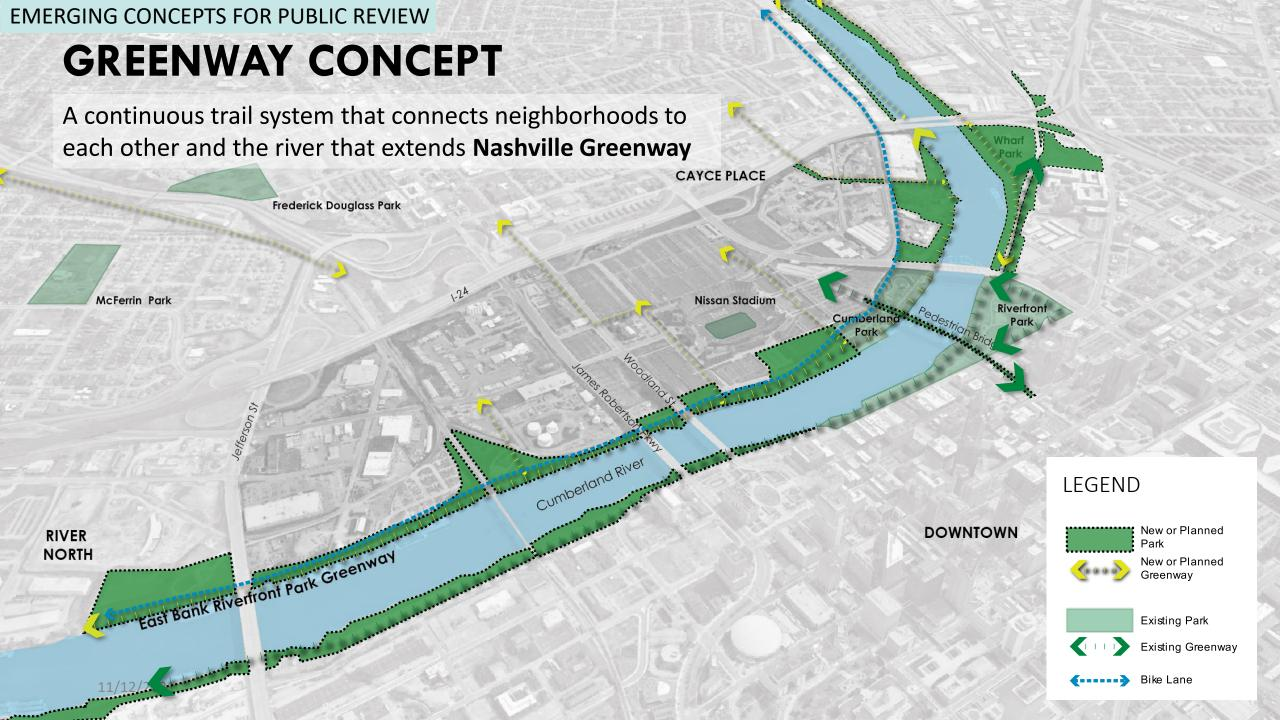


East Bank is central to our Greenway Systems





City Central Greenway Master Plan



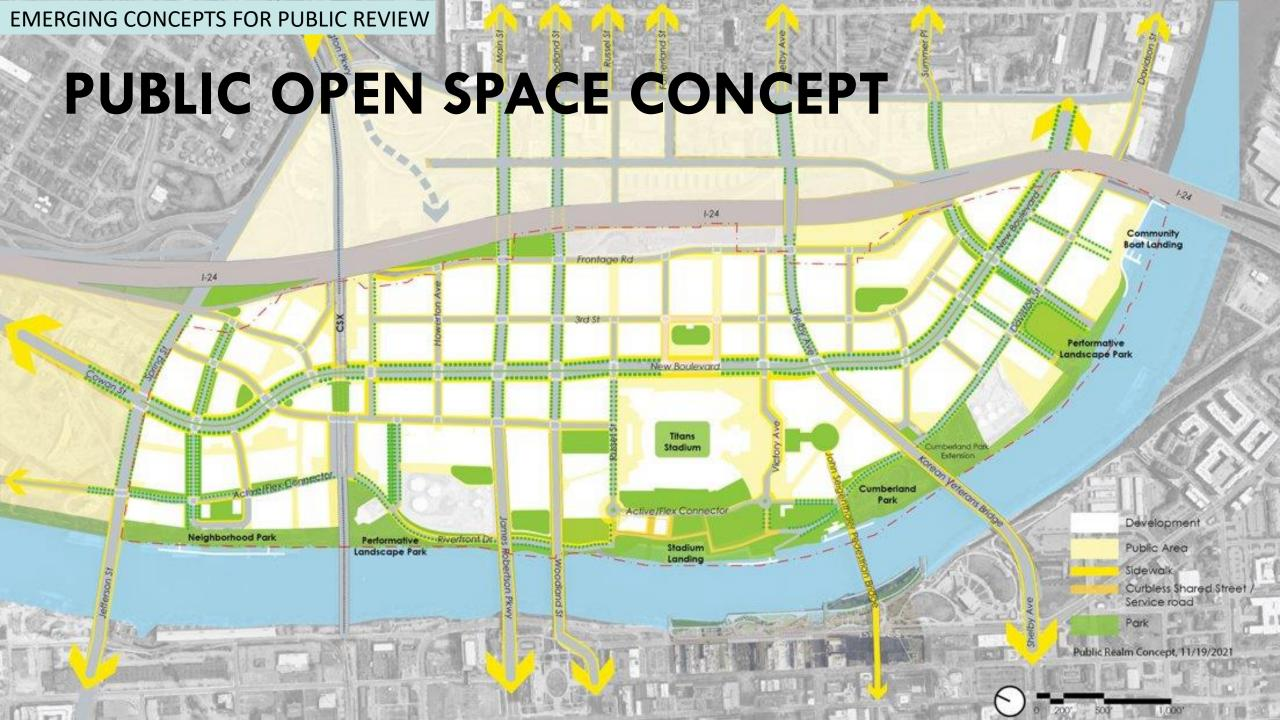


Mentimeter Question

- Would having a greenway system that connected various parks and destinations throughout River North, East Bank, Downtown, and Shelby Park encourage you to use the greenway system more often?
- Is there a route/destination not shown on the greenway concept map that should be included?

a limagume eastbenk





Riverfront Landing



Neighborhood Park





Performative Landscape Park









Mentimeter Question

 Do you like the concept shown of a publicly accessible riverfront along the East Bank?

 Which type of public open space are you most looking forward to seeing come to fruition? (neighborhood park, performative landscape park, riverfront landing, public plaza, etc)

What is missing from this sketch?

in inagune eastoenk





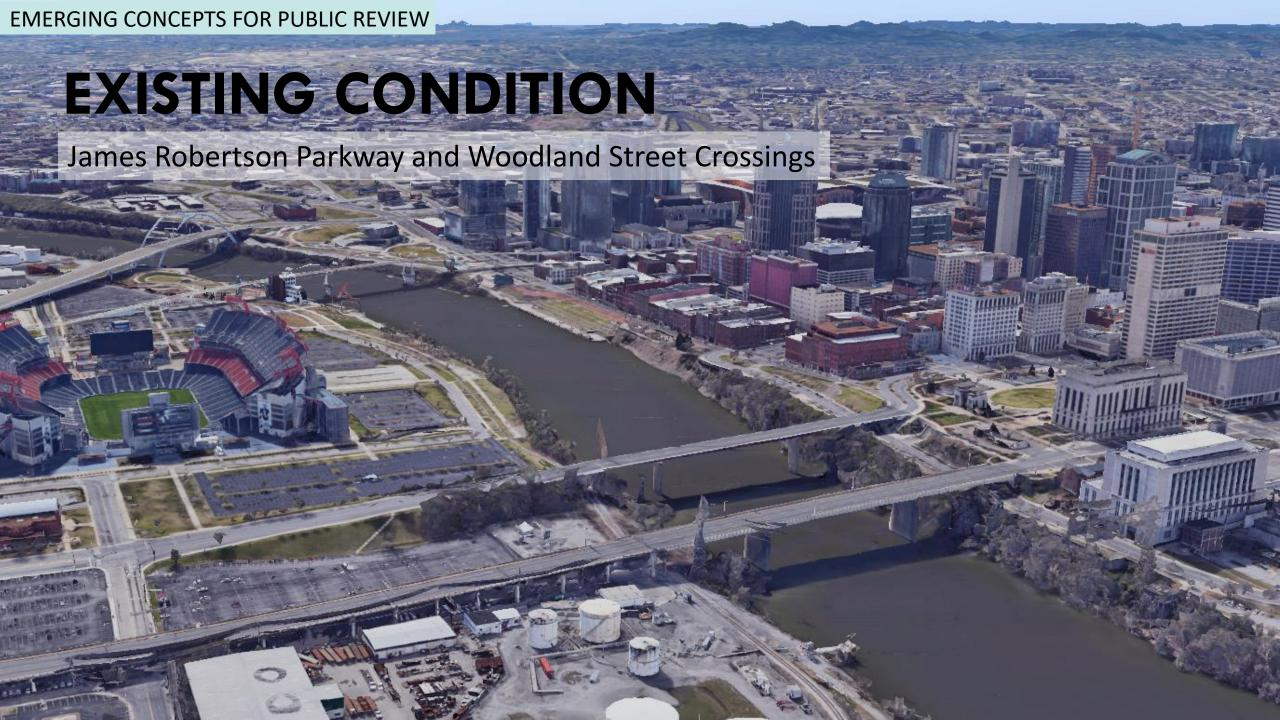
Concepts for Pedestrian and Bike Access on Bridges

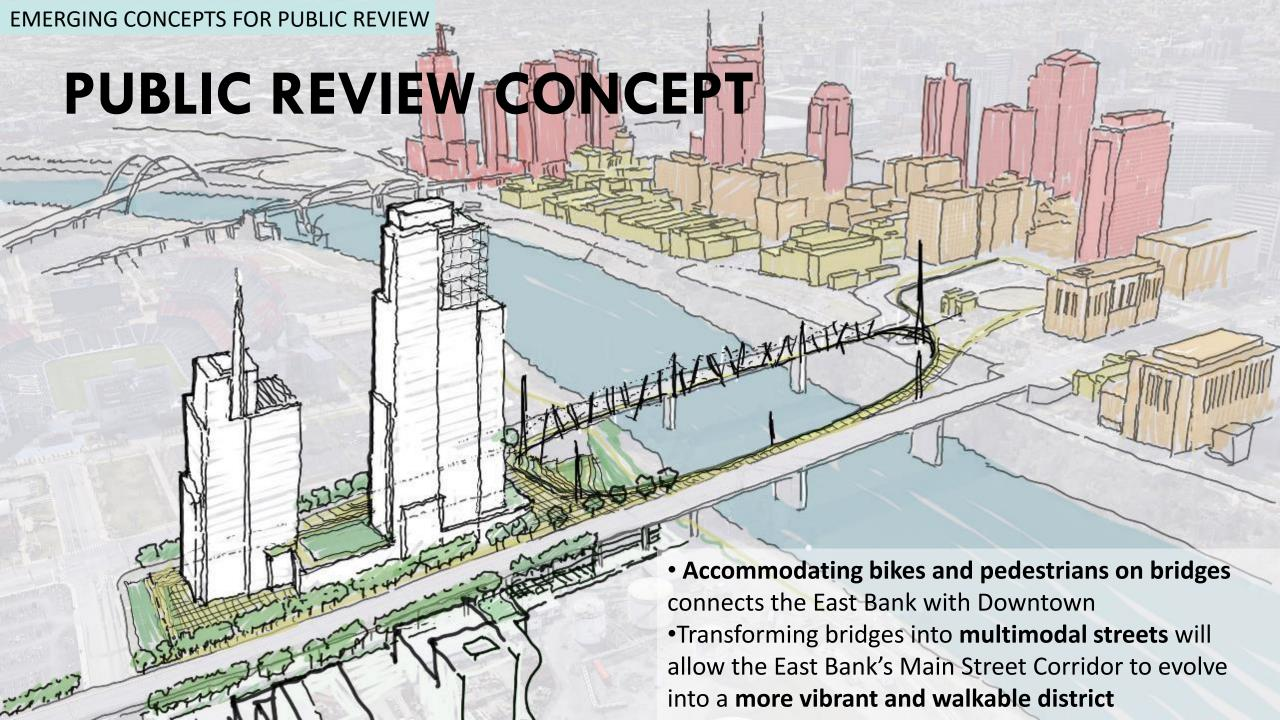




Longfellow Bridge, Boston

Tower Bridge, Sacramento







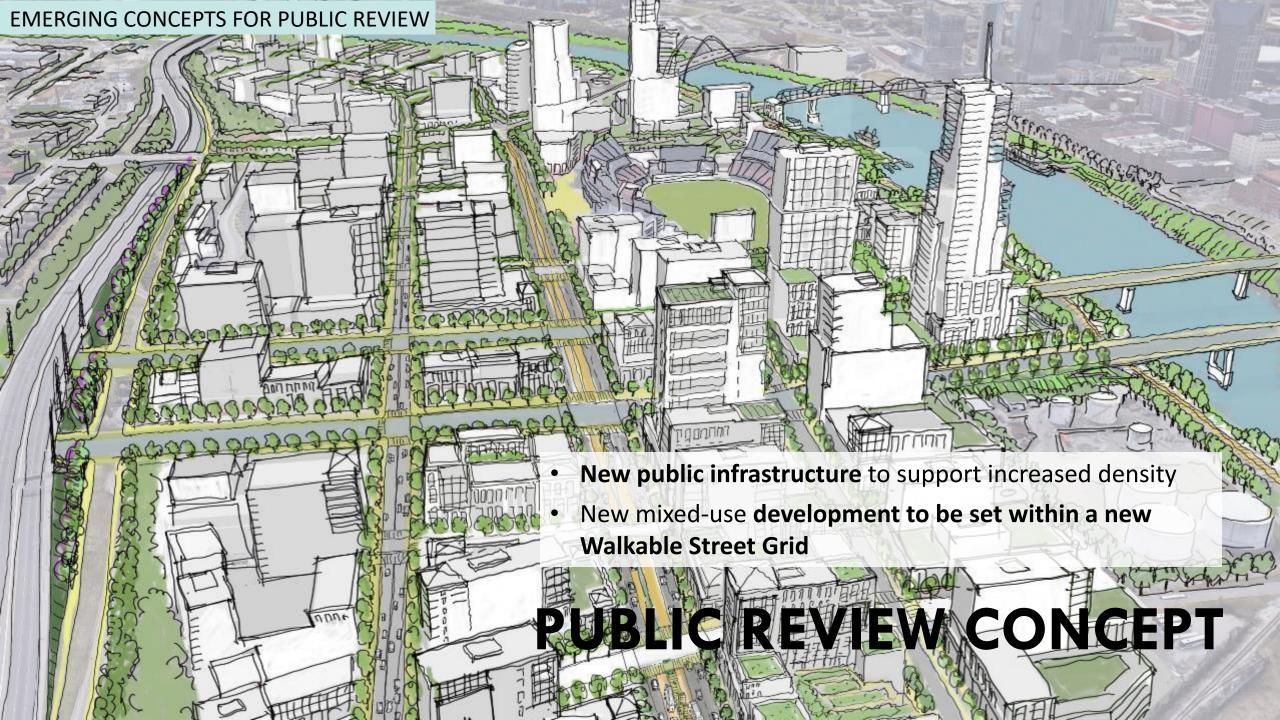
Mentimeter Question

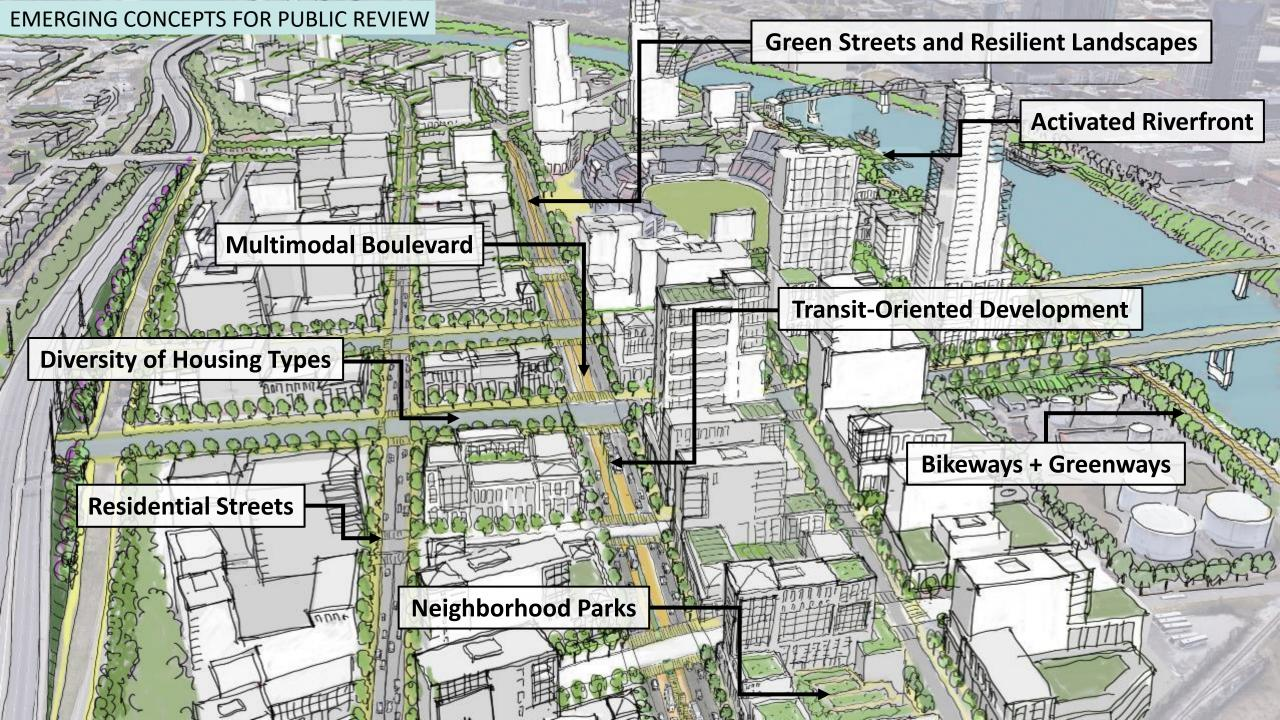
- Would improved bike/pedestrian facilities on the James Robertson or Woodland bridges encourage you to travel between East Bank and downtown?
- What do you think of the concept of having new buildings between the bridges, that use the area below for parking?

il imagune eastochk











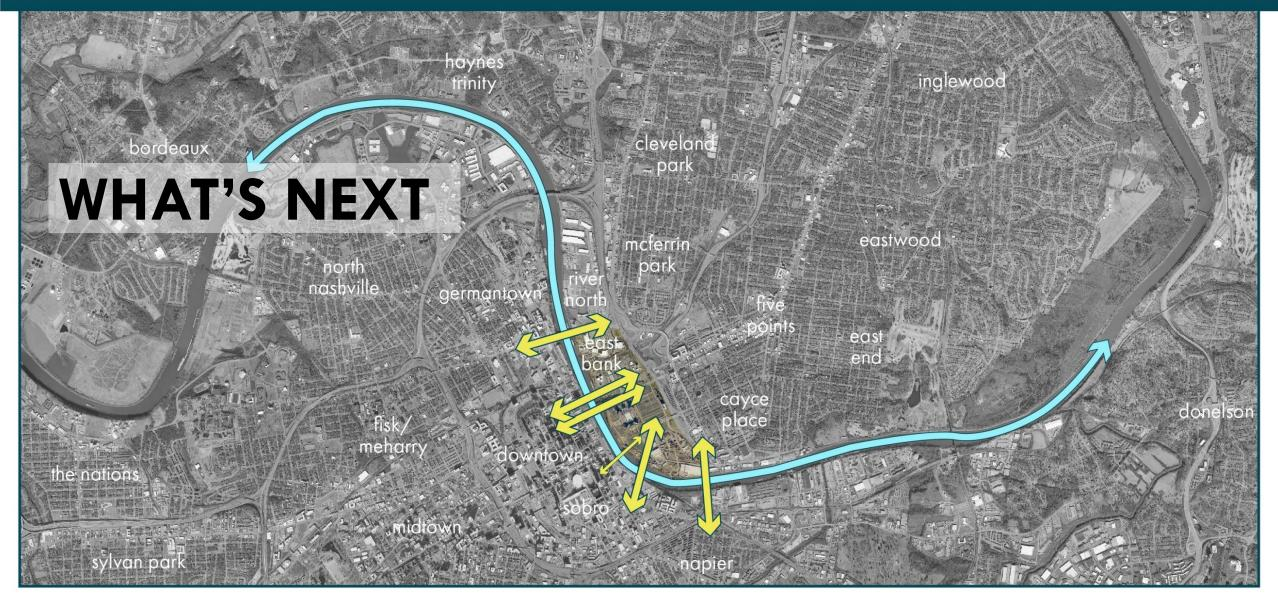
Mentimeter Question

Do you feel that the concepts shown tonight are on the right track?

Of the concepts shown tonight, which ones seem most exciting to you?
 Select two.

What is missing from this sketch?

in interprine eastbank





Immediate Next Steps

- Analyze tonight's feedback
- Refine the mobility framework (streets, greenways, bikeways)
- Refine the open space plan (river engagement, neighborhood parks, etc.)



Further Next Steps

- Define housing goals
- Establish flood protection and sustainability standards
- Explore site specific opportunities including bridges and utility locations
- Review development applications



Community Q & A Instructions

• We will take questions, alternating between a question from the in-person audience and a question from the virtual audience (WebEx or email) to ensure equal opportunity for folks participating in different ways.

• Please raise your hand if you have a question, comment, or feedback regarding tonight's presentation. We will come to you.

On WebEx, type your question in the chat.

• Please try not to repeat a question if it's already been asked and be succinct!



Community Q & A Panel

Lucy Kempf

Executive Director of the Metro Nashville Planning Department

Anna Grider

Planner with the Metro Nashville Planning Department

Council Member Brett Withers

Metro Council District 6

Council Member Sean Parker

Metro Council District 5

Stay Involved

Visit website and sign up for updates at eastbankstudy.nashville.gov