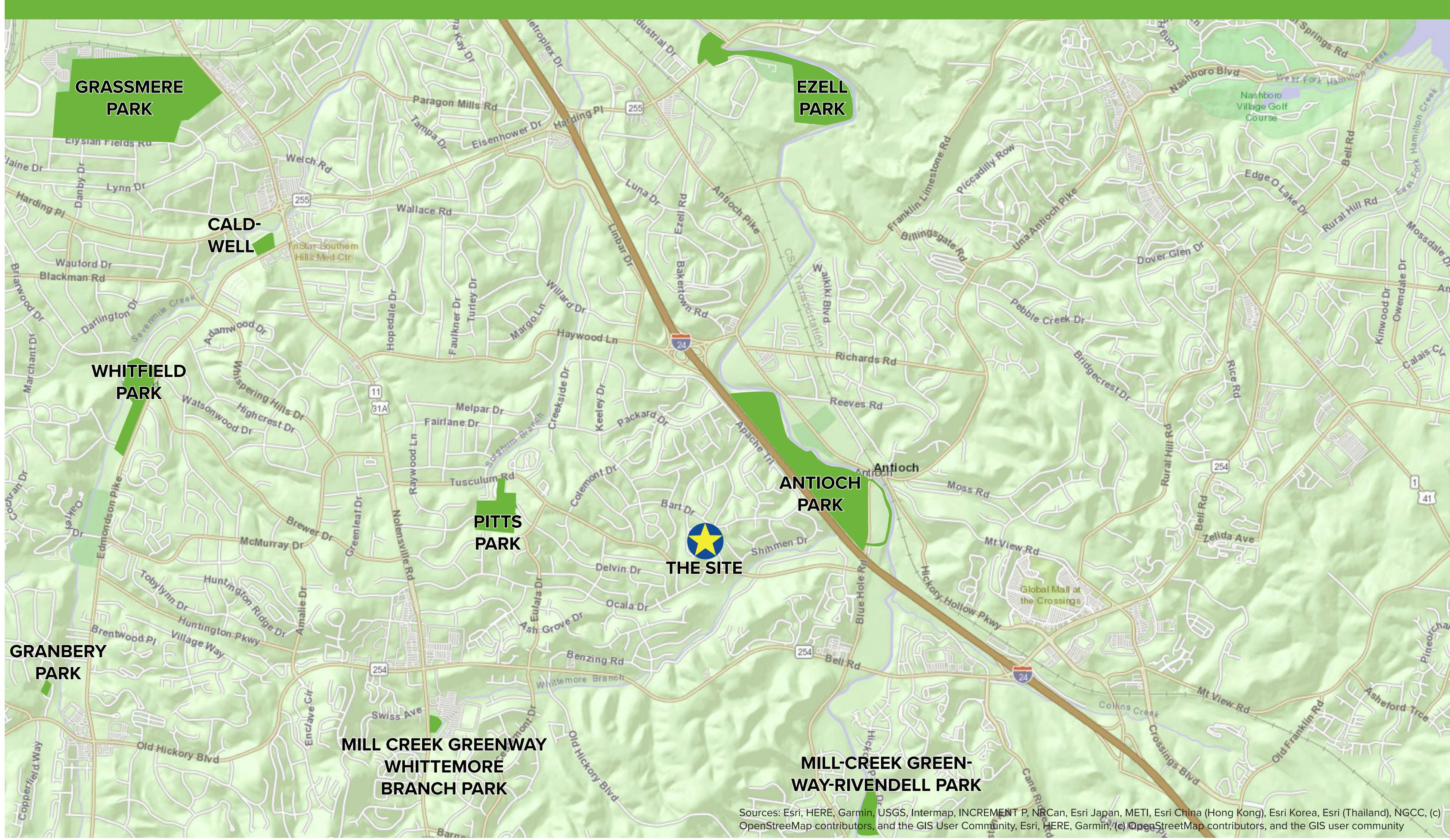
Where do you live?





METRO PARKS NASHVILLE

YOU ARE HERE

Cole Elementary School-

Unity Church EM —

N'PP

CLAIRMON

Eulala Dr

Privat.

WILLIAM A. **PITTS PARK** PARK

Ocala Dr

FAIR OAKS

Colemont Dr

South Plaza Shopping Mall

Bell Road

Southside Church of Christ —

Whittemore Branch

Nashville Bahá'í Centre



Bike Lane Improvement On Tusculum Rd From Packard Dr To Coleridge Dr Start Date: 4/1/2023 Completion: 12/31/2023

> PITTS PARK

> > Ocala Dr

To Wego transit route 52A

Bell Road

Connectivity Research

Eulala Dr

Planned Bike Route On Apache Trl/ Bart Dr, and Coleridge Dr From Haywood Ln To Tusculum Rd Start Date: 1/1/2024 Completion: 12/1/2024

Bart Dr

大

Cole

Elementary

Schoo

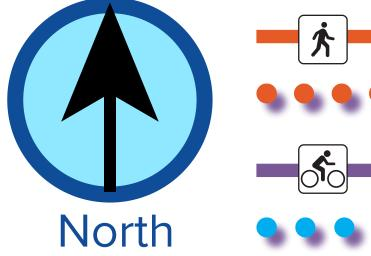
The Site

Beniling Ro

Bell Rodo

Ocolo Di





Existing Sidewalk
Future Sidewalk
Existing Bike Lanes
Future Protected Bike Lanes

Note: This Metro Parks project does not include sidewalk or bicycle infrastructure outside of the park; however, Metro Parks will provide NDOT with the information gathered from this public meeting. Data source: *Metro Neighborhood Improvement Tracker*

Site Research

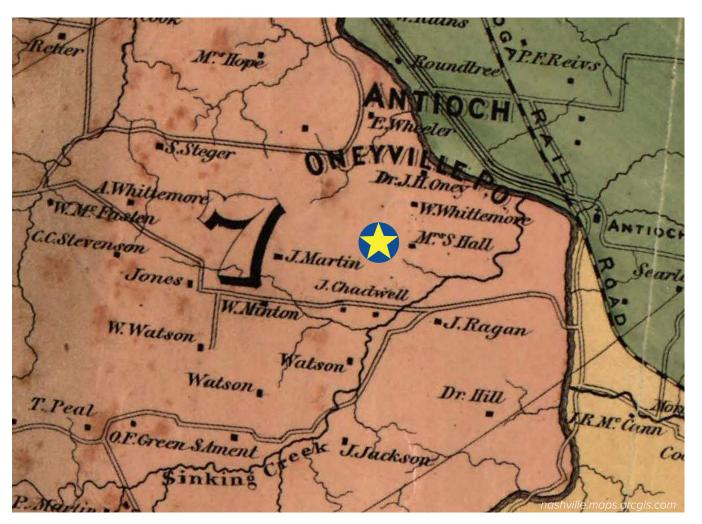


1810



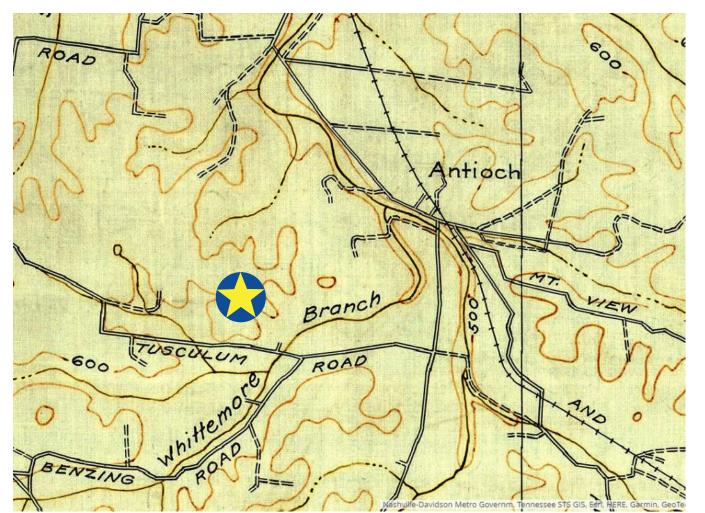
The community of Antioch was established in 1810 with First Baptist Church located near Mill Creek. Above is a similar church north of the area. Churches during this time acted as schools, voting centers, and town halls.

1871



This 1871 county map shows the location of Antioch Church, the Tusculum Road, and the Chattanooga railroad that connect to Nashville and Murfreesboro to the southwest. The star on the map shows the location of the site, which is northwest of Whittemore Branch.

1934



This 1934 county map shows the location of the Antioch Church, the Oneyville Post Office, and the names of several landowners in the area. It also shows Tusculum Road, which was named for the nearby home of Judge John Haywood.

1947

James McLendon, the former property owner, shared that his parents purchased 36 acres of land, including the 9.55 acres that constitutes the Tusculum Road Park, in 1947. The family lived on the property for years before moving off site and renting out the home.

2006

Following the destruction of the home by a fire, the property was divided into three parcels with the intent to develop it. One of the plans included an RV park - RV hookups are still on site today!

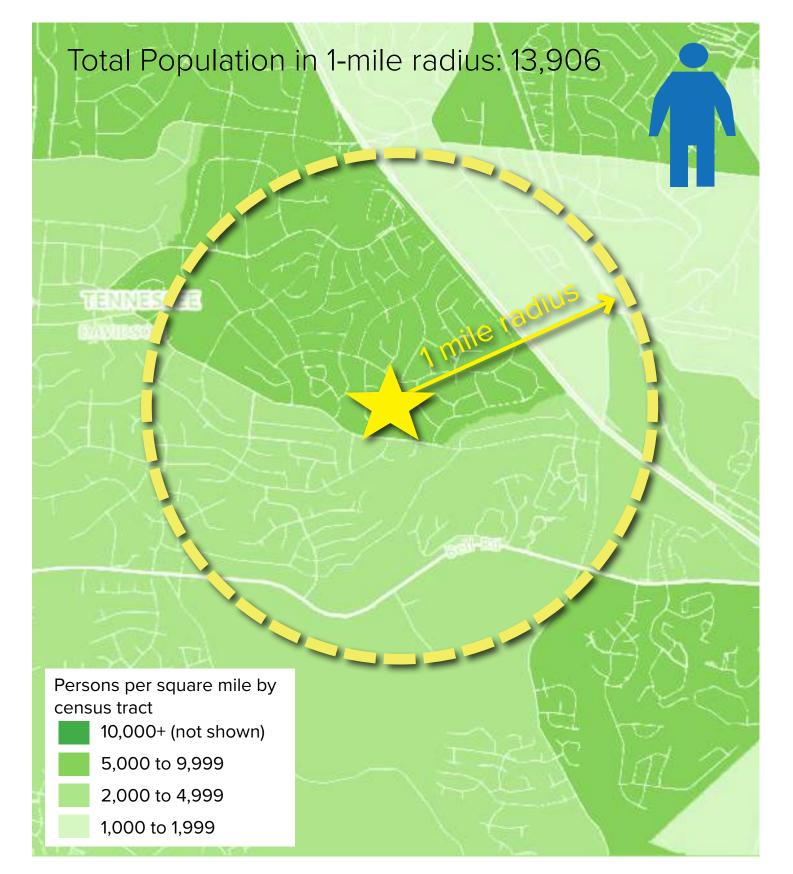
2021

Metro Parks approached the McLendon family to discuss the purchase of the site. At the time, the property was zoned to allow for the construction of approximately 44 houses on the site. James and his wife, Edith, chose to sell to Metro Parks in order to preserve the many large trees and the natural beauty of the site.


Community Profile

The demographic composition of a community is ever changing, but understanding the characteristics of the community provides insight into their needs. This demographic research helps the team determine whether those responding to the online surveys represent the community's characteristics.

Population Density



Housing Units

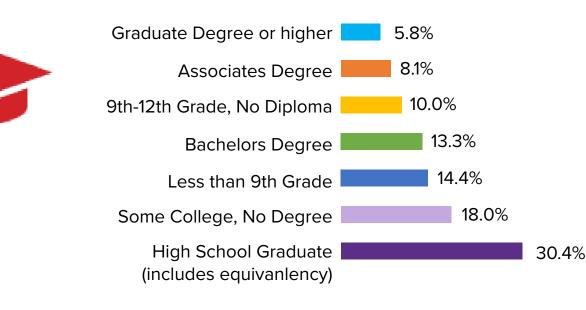


Owner Occupied	2,530	50%
Renter Occupied	2,141	42%
Unoccupied	375	8%
Total Housing Units	5,064	100%

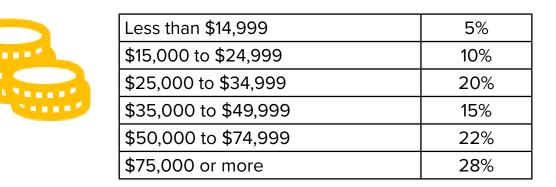
Note: 51% of the structures within the 1 mile radius of the site were built between 1970 and 1979. 20% of the total were built from 1980 to 1989. The growth of this area is attributed to the



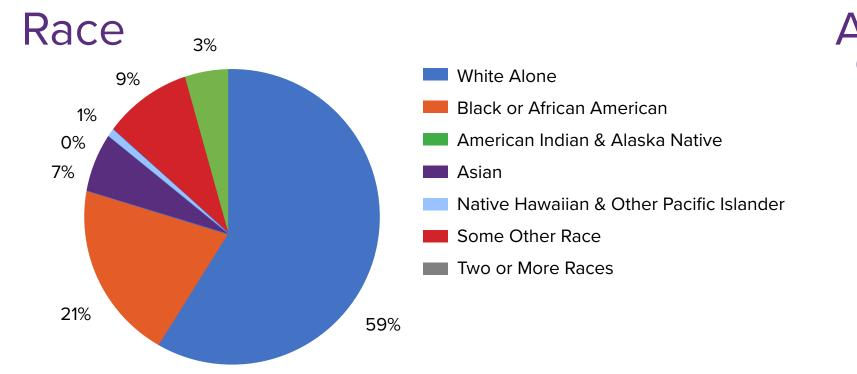
Education



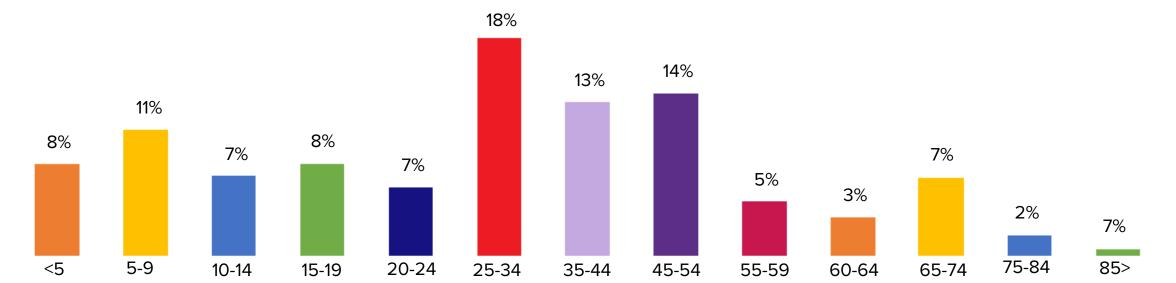
Income



Note: The median household income in Nashville is \$62,087, which is higher than the majority of residents living within the 1 mile radius of the site.



Age (years)



Source: Circular Area Profiles (CAPS) - 1 mile radius from the site. Data is from the American Community Survey 5-year period estimates for 2016-2020. Missouri Census Data Center. (2021) Circular Area Profiles [dataset application]. Available from mcdc.missouri.edu/application/capsACS.html.

Plan to Play





Plan to Play is Metro Parks's Comprehensive Parks and Recreation Master Plan. The master plan, which was adopted by the Metro Parks Board in 2017, outlines outdoor recreation needs and opportunities. The information below is from the master plan and provides an important framework for this planning and design effort.

Park Typologies and Examples of Neighborhood Parks

Pocket (3 acres or less)

Neighborhood Parks (3-20 acres)

- Community Parks (20-100 acres)
- Regional Parks (100 + accres)
- Signature & Speciality Parks (varies)

Example: Bellevue Park (Red Caboose Park)



• Greenway Corridors (varies)

Neighborhoods parks are typically:

Neighborhood parks are often the recreational and social focus of a community. Typically, active and passive uses include sport courts, playgrounds, landscaping and seating, picnic shelters, a small field, or a community center. Existing examples of neighborhood parks include Bellevue Park and Richland Park.

Example: Fannie Mae Dees Park



Guiding Principles

Open to all

We distribute resources throughout Nashville to ensure equitable access and inclusion for everyone.

Green

The acquisition, development, and management of our park infrastructure reflect best practices in the management of natural resources and the ecological services they provide.

Relevant and Diverse

We offer places, activities and experiences that are as varied as the Nashville community itself.

Transparent

We design and manage clean and safe parks and facilities.

Strategic and Productive

We plan for successful outcomes through efficiency, cost-effectiveness and the balancing of varied interests. We develop effective partnerships in the public interest.

Healthy

Our facilities and programs support the integration of health and wellness into everyday life.

Safe

We design and manage clean and safe parks and facilities.

A Good Investment

We contribute to the prosperity of Nashville through economic impact, public health, climate resilience and quality of life.

Uniquely Nashville (Antioch)

Through community spaces, stewardship and education, we promote the natural, cultural and creative character of our community.

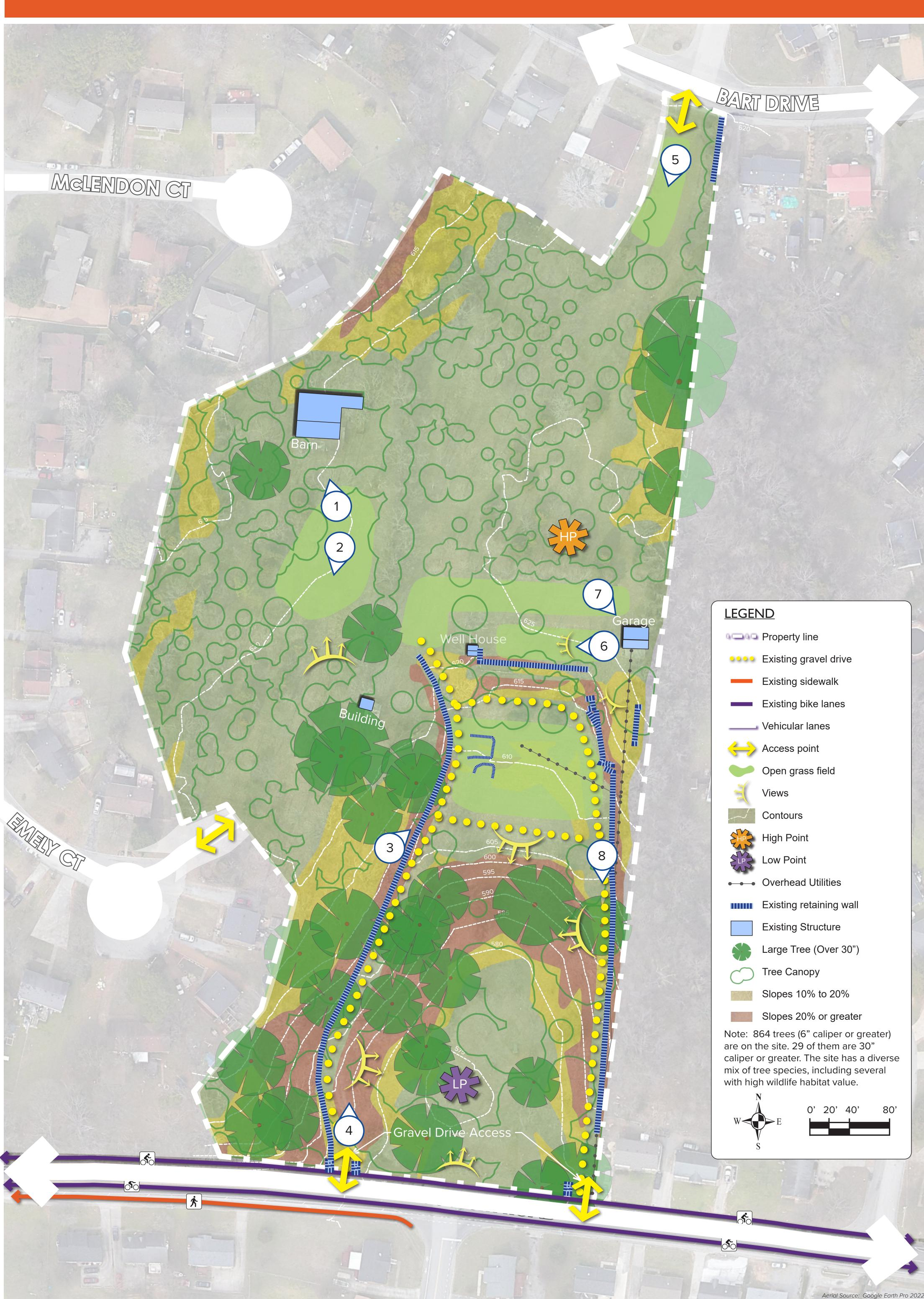








Site Analysis

















Vote Here

Place your dots on the features you would like to see in the park

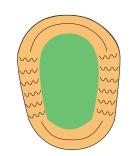






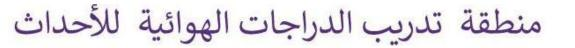


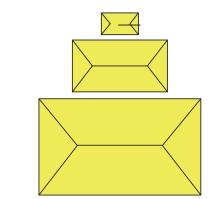




Youth bicycle play/ training area

Área de juegos/entrenamiento para niños en bicicleta





Pavilion with picnic tables

Pabellones con mesas de picnic

جناح استراحة مع طاولات النزهة



Place dots here



Place dots here


Vote Here

Place your dots on the features you would like to see in the park

منطقة الازهار البرية

Área de flores silvestres





Wildflower area

Place dots here







Basketball court





Place dots here

ملعب كرة السلة



Racket court (tennis, pickleball, etc.)

Cancha de raqueta (tenis, pickleball, etc.)

Canchas de baloncesto

ملعب كرة السلة



Vote Here

Place your dots on the features you would like to see in the park











Equipo de entrenamiento معدات اللياقة البدنية



Foursquare and hopscotch court

Foursquare y hopscotch

منطقة لعبة المربعات و الحجلة

METRO

Rk

NASHVILLE

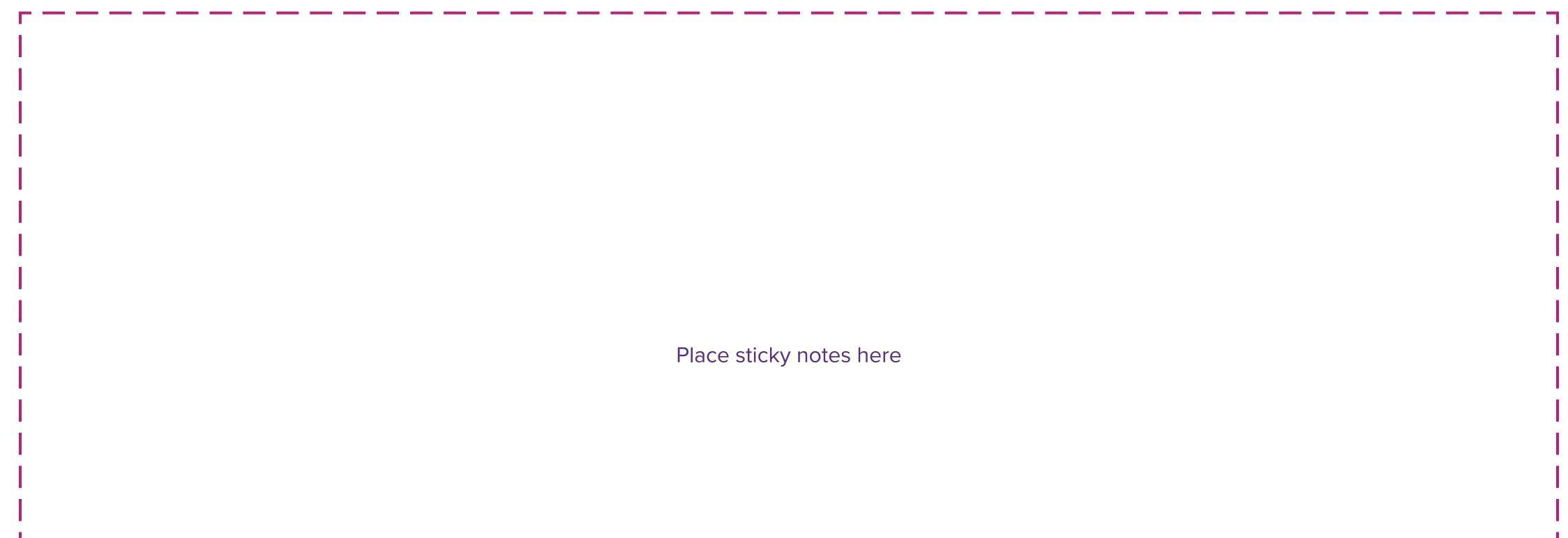


Place dots here

www.Uni-play.co.uk

* *

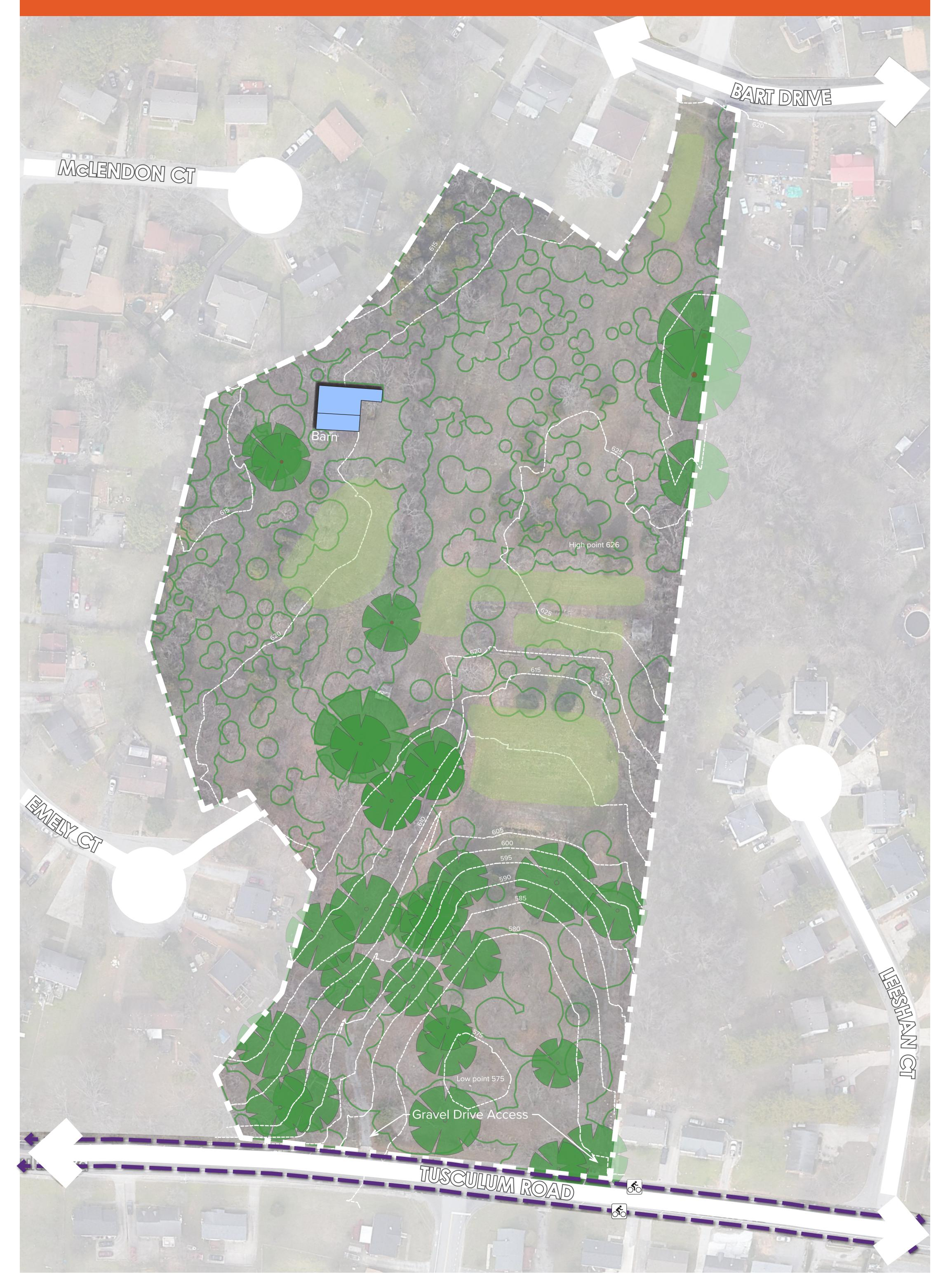
هل نسينا اي شيء What did we miss? ¿Qué nos hace falta?



Note: signage, lighting, trash/recycling is included in the project.

Site Map





Comments?



For more information and announcements on future meetings and online surveys, please see the Metro Parks' project webpage here:





ESTABLISHED